

# Town of Hilton Head Island Regular Design Review Board Meeting

## September 25, 2018 1:15 p.m. – Benjamin M. Racusin Council Chambers

## **AGENDA**

As a Courtesy to Others Please Turn Off All Cell Phones and Pagers during the Meeting.

- 1. Call to Order
- 2. Roll Call
- 3. Freedom of Information Act Compliance

Public notification of this meeting has been published, posted, and mailed in compliance with the Freedom of Information Act and the Town of Hilton Head Island requirements.

- 4. Approval of Agenda
- **5. Approval of Minutes** Meeting of August 28, 2018
- 6. New Business
  - A. Alteration/Addition
    - 6 Lagoon, DRB-001931-2018 (withdrawn prior to Aug. 28<sup>th</sup> meeting)
    - Village House, DRB-002030-2018 (withdrawn during Aug. 14<sup>th</sup> meeting)
  - B. New Development Final
    - 15 Wimbledon Court, DRB-002029-2018 (Conceptual Approval at June 12<sup>th</sup> meeting)
- 7. Appearance by Citizens
- 8. Staff Report
- 9. Adjournment

Please note that a quorum of Town Council may result if four or more of their members attend this meeting.

# Town of Hilton Head Island Minutes of the Design Review Board Meeting August 28, 2018 at 1:15 p.m. Benjamin M. Racusin Council Chambers

Board Members Present: Chairman Dale Strecker, Vice Chairman Michael Gentemann, Cathy

Foss, Debbie Remke, Brian Witmer, Kyle Theodore

**Board Members Excused:** Ron Hoffman

**Town Council Present**: None

Town Staff Present: Chris Darnell, Urban Designer; Teresa Haley, Senior Administrative Assistant

#### 1. Call to Order

Chairman Strecker called the meeting to order at 1:15 p.m.

2. Roll Call - See as noted above.

#### 3. Freedom of Information Act Compliance

The Town has met all Freedom of Information Act requirements for this meeting.

## 4. Approval of the Agenda

Mr. Darnell requested the agenda be amended to remove New Business items "Hargray Building, DRB-001925-2018" and "6 Lagoon Road, DRB-001931-2018" as each project was withdrawn by their respective applicant prior to the meeting. The Board approved the agenda as amended by general consent.

### **5. Approval of Minutes** – August 14, 2018

The Board approved the minutes of the August 14, 2018 meeting by general consent.

#### 6. New Business

#### A. Alteration/Addition

• Lighthouse Drive Monopole, DRB-001908-2018

Mr. Darnell introduced the project and described its location. Mr. Darnell presented an in depth narrative of the project as provided in the Board's packet. Staff recommends approval with the following condition:

1. The monopole structure shall be painted light blue to blend with the sky.

Chairman Strecker asked if the applicant would like to add to Staff's narrative. The applicant indicated the project is a temporary solution to maintain communications for the cellular carriers while the water tower is being painted. The applicant proposed to paint the temporary structure "Fountain Blue" to match the water tower.

Chairman Strecker requested comments from the Board. The Board agreed with Staff's recommendation. The Board noted the existing tower has a green base and therefore asked for

clarification that the entire structure will be painted the light blue color. The applicant confirmed the entire structure will be painted the "Fountain Blue" color.

Ms. Theodore made a motion to approve DRB-001908-2018 with the following condition:

1. The temporary monopole structure shall be painted "Fountain Blue" in its entirety.

Ms. Foss seconded. The motion passed with a vote of 6-0-0.

• Sea Pines Drive Monopole, DRB-001909-2018

Mr. Darnell introduced the project and described its location. Mr. Darnell presented an in depth narrative of the project as provided in the Board's packet. Staff recommends approval with the following conditions:

- 1. The monopole structure shall be painted light blue or "Fountain Blue" to match the adjacent existing water tower.
- 2. Any understory landscaping shall be replaced once the monopole is removed.

Chairman Strecker asked if the applicant would like to add to Staff's narrative. The applicant indicated the tower will not be on South Island PSD property, therefore, an agreement with the Sea Pines CSA is in place for a temporary construction easement to place the pole on their property.

Chairman Strecker requested comments from the Board. The Board and the applicant agreed with Staff's recommendation.

Ms. Theodore made a motion to approve DRB-001931-2018 with the following conditions:

- 1. The temporary monopole structure shall be painted "Fountain Blue" in its entirety.
- 2. Any landscape materials damaged during the monopole placement shall be replaced at the time such monopole is removed.

Ms. Foss seconded. The motion passed with a vote of 6-0-0.

#### 7. Appearance by Citizens – None

#### 8. Board Business

A. Revision to the DRB Rules of Procedure regarding Board attendance

Vice Chairman Gentemann moved to approve the amendment to Article III, Section 1, Paragraph 4 as submitted. Ms. Theodore seconded. The motion passed with a vote of 6-0-0.

## 9. Staff Report

Mr. Darnell reported the Minor Corridor approvals since the last Board meeting.

#### 10. Adjournment

The meeting was adjourned at 1:31 p.m.

Submitted by: Teresa Haley, Secretary Approved:

Dale Strecker, Chairman





# Town of Hilton Head Island

Community Development Department
One Town Center Court

Hilton Head Island, SC 29928 Phone: 843-341-4757 Fax: 843-842-8908 www.hiltonheadislandsc.gov

FOR OFFICIAL US	E ONLY
Date Received:	
Accepted by:	
DRB #:	
Meeting Date:	

Applicant/Agent Name: Steven C	3. Stowers, AIA	Company	y:	Archited	ture 1	<b>)</b> 1	
Mailing Address: 21 B Market	et, Suite 1			State:			29906
Telephone: 843.790.4101 Fax	:N/A	E-mail:	Ste	eve@A101.De	esign	- 500 - 554 - 650	
Project Name: Renovations to 6 Lo	agoon Road	Project Address	s:	í Lagoon Rd,	HHI, S	C 299:	28
Parcel Number [PIN]: R 552 018 000							
Coning District: NC		Overlay Distric	<b>t(s):</b> For	est Beach			
	Annun on I						
DESIGN REVIEW B		REVIEW, M RB) SUBMIT		EQUIRE	ME	NTS	
Digital Submissions may be accepted	l via e-mail by c	alling 843-341-4	757.				
Project Category:							
Concept Approval – Proposed	Dovalonment		Α.	lteration/Add	tion		
Final Approval – Proposed De	STREET,		(i) (ii) (ii) (iii) (iii	ign	поп		
			31 - 3 - 3 - 3 - 3 - 3 - 3 - 3 - 3 - 3 -	in the second			
Submittal Requirements for All proje	cts:						
Private Architectural Review I jurisdiction of an ARB, the ap 2-103.I.4.b.iii.01. Submitting applicant.	plicant shall sub	mit such ARB's	written noti	ce of action p	er LM	O Secti	ion 16-
Filing Fee: Concept Approval- Alterations/Additions \$100, S:	Tanana Ali ili ili ili ili anno anno a manailli il ili il man	and the state of t	and the second s	200 - 100 ft - 100 mm - 100 mm - 100 ft 100			
Additional Submittal Requirements:  Concept Approval – Proposed Development	ale) of property losec. 16-6-104.C.  e specimen trees that ribing the design s.  coring uses and a	2, and if applicab , access, significan nay influence des intent of the projections	tle, location ant topographign. ect, its goal	of bordering	streets buffer es and	, marsh	nes and acks,
Conceptual sketches of primar	y exterior elevat	ions showing arc					•У•ш€•
development, materials, colors, shadow lines and landscaping.							

Last Revised 01/21/15

Additional Submittal Requirements:  Final Approval – Proposed Development  A final written narrative describing how the project conformation review guidelines of Sec. 16-3-106.F.3.  Final site development plan meeting the requirements of Final site lighting and landscaping plans meeting the requirements of Final floor plans and elevation drawings (1/8"=1'-0" minicolors with architectural sections and details to adequated A color board (11"x17" maximum) containing actual color elevations, and indicating the manufacturer's name and color Any additional information requested by the Design Reviscale model or color renderings, that the Board finds necessariance is a final submitted to the project conformation requested by the Design Reviscale model or color renderings, that the Board finds necessariance is a final submitted to the project conformation and the project conformation requirements of Final site development plan meeting the requirements of Final site development plan site development plan site development plan site d	Appendix D: D-6.F. irements of Appendix D: D-6.H and D-6.I. mum scale) showing exterior building materials and y describe the project. r samples of all exterior finishes, keyed to the blor designation. ew Board at the time of concept approval, such as
Additional Submittal Requirements:  Alterations/Additions  All of the materials required for final approval of propose additional materials.  A survey (1"=30' minimum scale) of property lines, exist tree protection regulations of Sec. 16-6-104.C.2, and if appeaches.  Photographs of existing structure.	ng topography and the location of trees meeting the
Additional Submittal Requirements:  Signs  Accurate color rendering of sign showing dimensions, type  For freestanding signs:  Site plan (1"=30" minimum scale) showing location of sign and property lines.  Proposed landscaping plan.  For wall signs:  Photograph or drawing of the building depicting the prop  Location, fixture type, and wattage of any proposed light.	gn in relation to buildings, parking, existing signs, osed location of the sign.
Note: All application items must be received by the deadline date in order A representative for each agenda item is strongly encouraged to attend to the Are there recorded private covenants and/or restrictions to the proposed request? If yes, a copy of the private covenant this application. YES NO	he meeting. hat are contrary to, conflict with, or prohibit
To the best of my knowledge, the information on this app factual, and complete. I hereby agree to abide by all condition Head Island. I understand that such conditions shall apply obligation transferable by sale.	as of any approvals granted by the Town of Hilton
I further understand that in the event of a State of Emergence set forth in the Land Management Ordinance may be suspended	
SIGNATURE D	8/15/18 ATE

Last Revised 01/21/15

2

August 14, 2018

Town of Hilton Head Island Community Development Department One Town Center Court Hilton Head Island, SC 29928



Project: Exterior Improvements to 6 Lagoon Road, Hilton Head Island, South Carolina

Please accept this design information for the proposed exterior improvements to the existing structure at 6 Lagoon Road. This building is part of Coligny Plaza.

## PROJECT DESCRIPTION

This project seeks to provide a new second level balcony and a new trellis along the Lagoon Road side of the building, replacing the dated and unsightly canvas canopy. The balcony will serve two tenant suites on the north side of the building and provide a location for new signage for the first floor tenant that will be submitted under a later application.

Additionally, the project will provide two second story porches for the tenants on the south side of the building, also provided with matching trellises.

Landscaping will also be replaced for the development to accommodate the new alterations.

Thank you for your consideration.

Sincerely,

Steven G. Stowers, AIA, LEED AP

Note from Staff,

This application includes a request for DRB approval of the asphalt shingle that has recently been added to the building replacing the wood shingles (see submission photos). This shingle matches other shingles at Colignly Plaza.

## ALLEGRO W LED

Architectural Outdoor

(R)	LED	7	2	L.

PROJECT:	
TYPE:	
PO#:	QTY:
COMMENTS:	



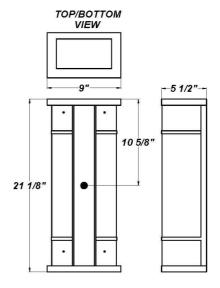




- Aluminum Housing w/ Textured Black Polyester Powder Coat Finish
- · Aluminum End Caps and Trim Bars w/ Textured Black Polyester Powder Coat Finish
- Aluminum Mount Pan w/ Hi-Reflectance White Powder Coat Finish
- Luminous White Acrylic Wrap-Around Diffuser
- Luminous White Acrylic Top and Bottom Lens Panels
- Mounts Over 4" Junction Box w/ Easy-hang Wall Mounting Plate (Included)
- CSA Approved For Wet Location For Vertical Mounting
- LED Light Fixture
- · Mounting Hardware Included
- Vandal Resistant









#### **FINISHES**

Antique CopPer Swedish Steel





Bronze











Bronze

Textured White

For RAL Colors & Custom Match -**Contact Teron** Lighting Inc.





## ALLEGRO W LED

Architectural Outdoor



 PROJECT:

 TYPE:

 PO#:
 QTY:

 COMMENTS:

Fixture Core

PRODUCT CODE	SOURCE/WATTAGE	VOLTAGE	DIMMING DRIVER
<b>ALLW</b> - Allegro W	L19.0-ZE700 - 30W @ 700mA 0-10V Dimming Driver L24.0-ZE875 - 33W @ 875mA 0-10V Dimming Driver L31.0-ZE1150 - 44W @ 1150mA 0-10V Dimming Driver	120V 277V (50 / 60Hz)	Not Applicable
ORDER INFO			
ALLW	L19.0-ZE700	120V	Not Applicable

Example ^ (may not represent a manufacturable product)

#### Aesthetics & Options

TRIM	FINISH	COLOR TEMP	OPTIONS
Not Applicable	AC - Antique CopPer AS - Antique Silver BT - Bronze Mist MB - Metallic Black SM - Matte Silver SN - Sand SW - Swedish Steel  TB - Textured Black (Standard) BZ - Textured Bronze TW - Textured White	<b>30K</b> - 3000K Color Temp <b>35K</b> - 3500K Color Temp <b>40K</b> - 4000K Color Temp	F - Fused TP - Tamper Resistant Screws
ORDER INFO			
Not Applicable	AC	:30K	F

Example ^ (may not represent a manufacturable product)

PROD	SOURCE	30K SPECS
ALLW	L19.0	30K - 3000K     Color Temp      2489 LED     Source Lumens      113 LED Source     Lumens Per Watt
	L24.0	30K - 3000K     Color Temp     3180 LED     Source Lumens     106 LED Source     Lumens Per Watt
	L31.0	30K - 3000K     Color Temp     4125 LED     Source Lumens     106 LED Source     Lumens Per Watt

REPLACEMENT	PART
White Acrylic Lens	
Assembly	

9801460

NOTES

Don't see the configuration you are looking for? Call us today at (513) 858-6004





■ SEND CUT-SHEET

#### HALO LED ICAT HOUSING for NEW CONSTRUCTION

The H750ICAT is a dedicated LED new construction housing to be used with designated HALO LED modules. The H750ICAT is designed for insulated ceilings and can be in direct contact with ceiling insulation\*. This AIRTITE housing design prevents airflow between conditioned and unconditioned spaces and saves on both heating and air conditioning costs. The LED connector system provides high efficacy code compliance when used with designated HALO LED modules and trims.

Catalog #	Туре
Project	
Comments	Date
Prepared by	

#### **DESIGN FEATURES**

#### Housings

Aluminum construction for greater heat dissipation. H750 ICAT housing is gasketed to prevent airflow from heated or air conditioned spaces.

#### **Plaster Frame**

Galvanized steel frame. Housing adjusts in plaster frame to accommodate up to 1" ceiling thickness. Regressed locking screw for securing hanger bars. Cutouts included for easily crimping hanger bars in position

#### Slide-N-Side™ Junction Box

- Positioned to accommodate straight conduit runs.
- Seven ½" trade size conduit knockouts with true pry-out slots.
- Slide-N-Side wire traps allow non metallic sheathed cable to be installed without tools and without removing knockouts.
- Allows wiring connections to be made outside the box.
- Simply insert the cable directly into the trap after connections are made.
- Accommodates the following standard non-metallic sheathed cable type:
- U.S. #14/2, #14/3, #12/2, #12/3
- Canada: #14/2, #14/3, #12/2

#### GOT NAIL! Pass -N-Thru™ Bar Hangers

Bar Hanger features include

- Pre-installed nail easily installs in regular lumber, engineered lumber and laminated beams.
- Safety and Guidance system prevents snagging, ensures smooth, straight nail penetration and allows bar hangers to be easily removed if necessary
- Automatic leveling flange aligns the housing and allows holding the housing in place with one hand while driving nails.
- Housing can be positioned at any point within 24" joist spans
- Score lines allow tool-free shortening for 12" joists and bar hangers do not need to be removed for shortening.
- Bar hangers may be repositioned 90° on plaster frame
- Integral T-bar clip snaps onto T-bars – no additional clips are required.

#### **LED Module Connection**

Halo LED modules simply install with a plug-in 120V-277V rated line voltage wiring connector (UL and CSA Listed Luminaire Disconnect). This non-screw-base connection preserves the high efficacy rating and prevents use of low efficacy incandescent sources (see LED Module specifications).

#### Caution

Connection is rated for 120V and 277V input. Installer must verify LED module voltage is compatible with the applicable voltage input. If uncertain, consult a qualified electrician.

#### Labels

- UL/cUL Listed 1598 Luminaire
- CE Marking "Conformité Européene" conformity with the Council of European Communities Directives, meeting internationally recognized compliance when used with ML56 Series LED modules
- UL/cUL Listed for Feed Through
- UL/cUL Listed for Damp Location
- UL/cUL Listed for Wet Location with select trims
- UL/cUL Listed for direct contact with insulation and combustible material\*
- Rated for 20W maximum

#### Qualification

May be used with qualified Halo LED modules and designated trims for High Efficacy Luminaire Compliance:

- State of California Title 24
- International Energy Conservation Code (IECC)
- Washington State Energy Code
- New York State Energy Conservation Construction Code
   AIR-TITE™ Compliant
- Certified under ASTM-E283 standard for air-tight construction



#### H750ICAT

6" New Construction IC AIR-TITE™ Housing For

Halo LED Modules and Trims

- ML56 Series
- RA56 Series

**High Efficacy LED Housing** 

FOR USE IN INSULATED CEILINGS

FOR DIRECT CONTACT WITH INSULATION\*







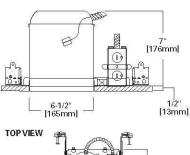


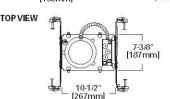






Qualified and compliant with select trims. Refer to ENERGY STAR® Qualified Products List and CEC (T24) Appliance Database for listings.







#### **ORDERING INFORMATION - RL56 SERIES**

**SAMPLE NUMBER:** H750ICAT - RL560WH6927 Order housing, light module, trim and separately.

Housing	RL56 LED - Compatible LED Retrofit Modules
H750ICAT= 6" Aperture, New Construction, IC AIR-TITE™, High Efficacy LED Housing	80 CRI  RL560WH6827= 5"/6" Retrofit Baffle - Trim LED Module, 80CRI, 2700K, Matte White RL560SN6827= 5"/6" Retrofit Baffle - Trim LED Module, 80CRI, 2700K, Satin Nickel RL560WH6830= 5"/6" Retrofit Baffle - Trim LED Module, 80CRI, 3000K, Matte White RL560SN6830= 5"/6" Retrofit Baffle - Trim LED Module, 80CRI, 3000K, Matte White RL560WH6835= 5"/6" Retrofit Baffle - Trim LED Module, 80CRI, 3500K, Matte White PL560WH6827= 5"/6" Retrofit Baffle - Trim LED Module, 80CRI, 2700K, Matte White RL560WH6927= 5"/6" Retrofit Baffle - Trim LED Module, 90CRI, 2700K, Matte White RL560SN6927= 5"/6" Retrofit Baffle - Trim LED Module, 90CRI, 2700K, Matte White RL560WH6930= 5"/6" Retrofit Baffle - Trim LED Module, 90CRI, 3000K, Satin Nickel RL560WH6935= 5"/6" Retrofit Baffle - Trim LED Module, 90CRI, 3000K, Matte White RL560WH6935= 5"/6" Retrofit Baffle - Trim LED Module, 90CRI, 3000K, Matte White RL560WH6935= 5"/6" Retrofit Baffle - Trim LED Module, 90CRI, 3000K, Matte White

#### **ORDERING INFORMATION - RA56 SERIES**

**SAMPLE NUMBER:** H750ICAT - RA5606927WH Order housing, light module, trim and separately.

Housing	RA56 LED - Compatible LED Retrofit Modules
H750ICAT= 6" Aperture, New Construction, IC AIR-TITE™, High Efficacy LED Housing	Very Wide Flood - VWFL Models  RA5606927WH= 5"/6" LED Adjustable Gimbal, 90CRI, 2700K, White, Very Wide Flood RA5606930WH= 5"/6" LED Adjustable Gimbal, 90CRI, 3000K, White, Very Wide Flood  Narrow Flood - NFL Models  RA5606927NFLWH= 5"/6" LED Adjustable Gimbal, 90CRI, 2700K, White, Narrow Flood RA5606930NFLWH= 5"/6" LED Adjustable Gimbal, 90CRI, 3000K, White, Narrow Flood

#### **ORDERING INFORMATION - ML56 SERIES**

**SAMPLE NUMBER:** H750ICAT - ML5606830 - 693WB Order housing, light module, trim and separately.

lousing	ML56 LED Light Modules	ML56 LED Trims	ML56 System Accessories
750ICAT= 6" Aperture, New Construction, IC (AIR-TITE™, High (Efficacy LED (Housing)	ML5606827= 5"/6" LED Retrofit Downlight Light Module, 600	2	ML56CLIP= 6" Friction Clip Kit - For use with non-torsion spring housings. 6" clips included.)  WW6955C= Wall Wash Insert - Specular Kick Reflector for 695WW (1 included with trim), For double wall washir or replacement.  TRM690WH=6" LED Oversize Trim Ring for use with 59" series trims, White 6.9" I.D., 9.5" O.D.  Ring slips over LED trim. Inset design allows 6" trim to fit into oversize ring for an even trim surface  EBA560PK= Replacement screwbase adapter to LED disconnect with cap  ML56-1200 Series Beam Forming Optic Med  BFR56NFL=Beam forming reflector kit, narrow flood, 25° nominal  BFR56MH=Media holder, accepts one 3.45" lens. Requires BFR56NFL & L345S order separately.  L345SF=3.45" diameter soft focus lens. Requires BFR56NFL and BFR56MH, order separately.

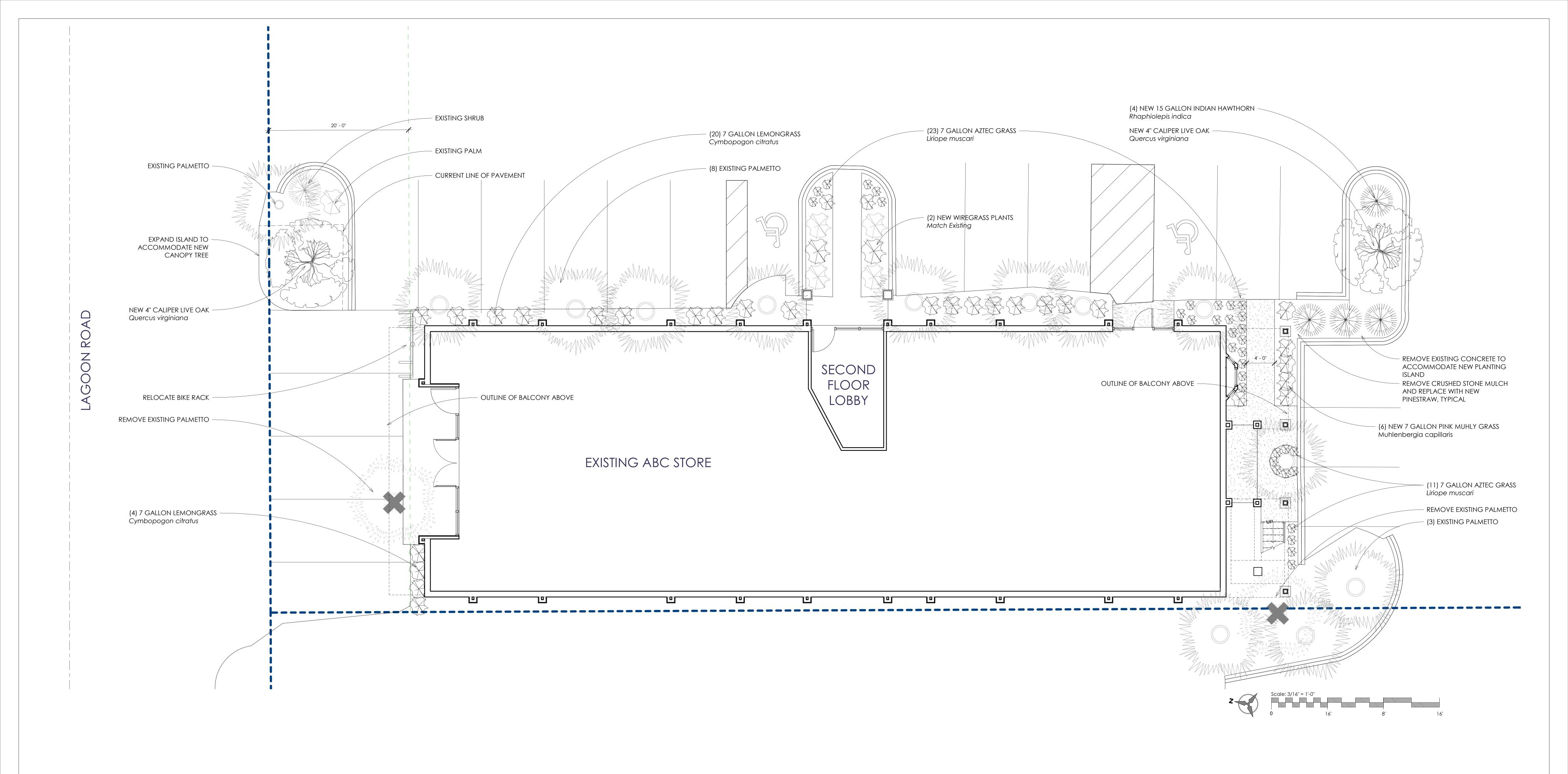






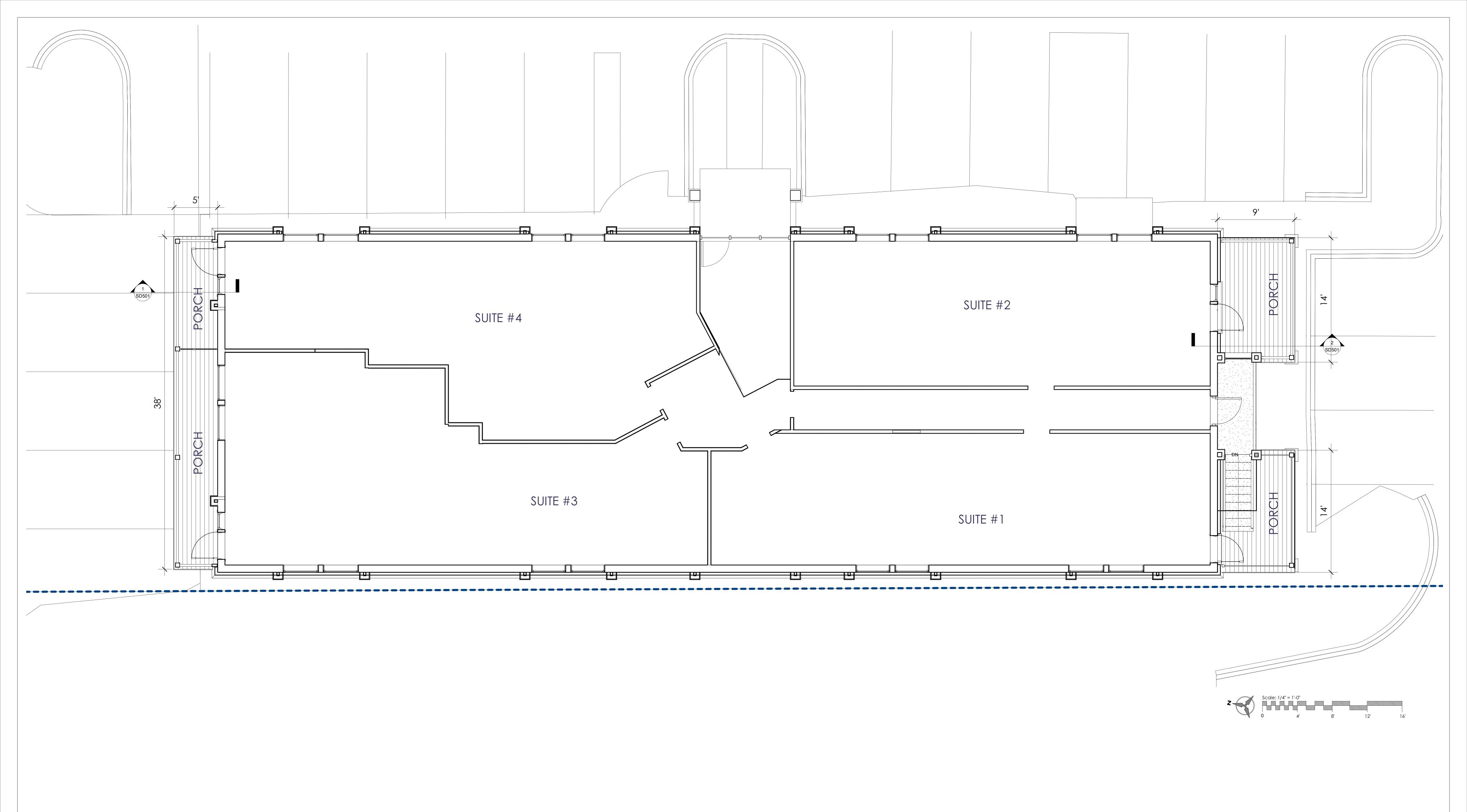






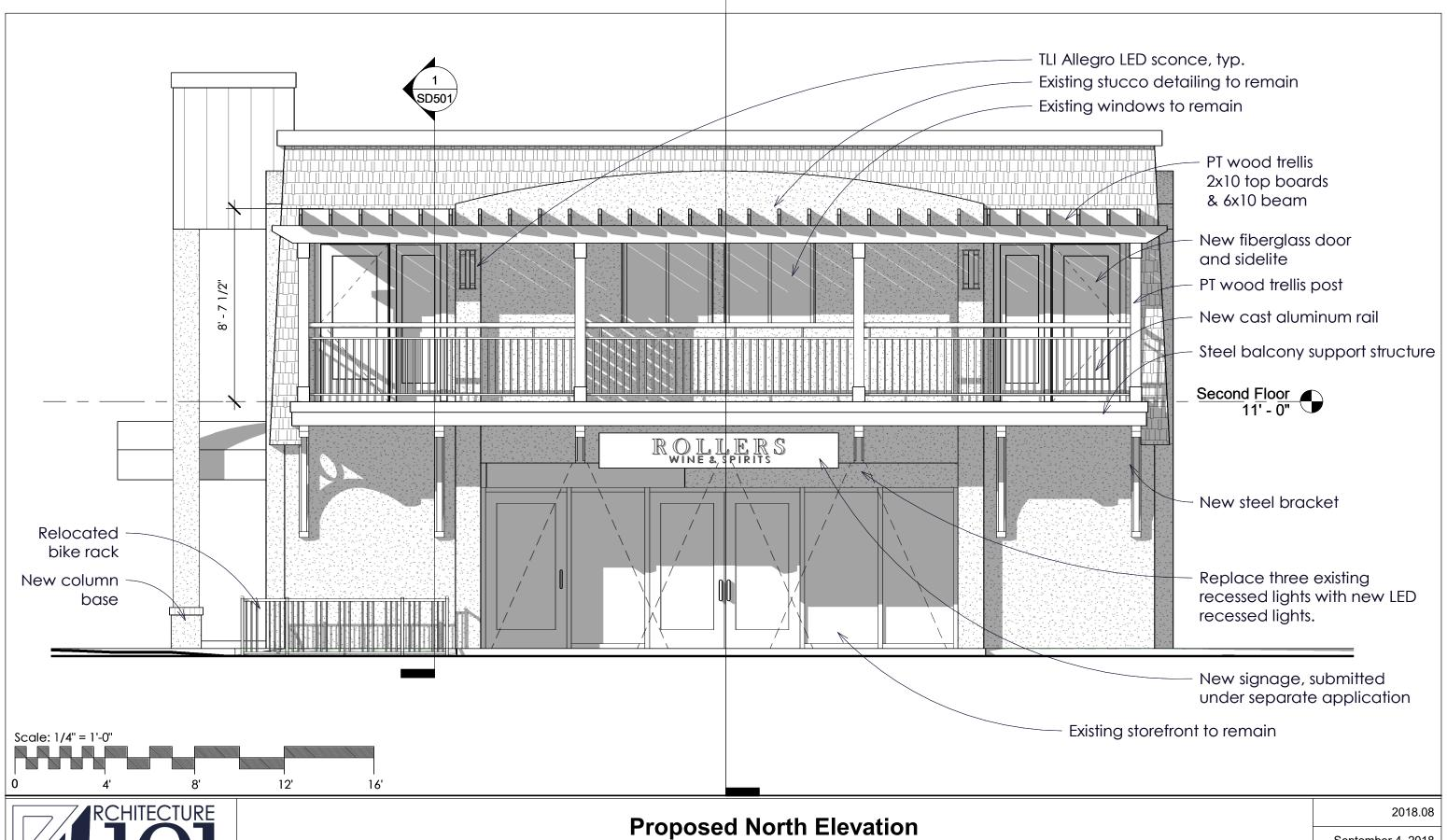


First Floor Plan





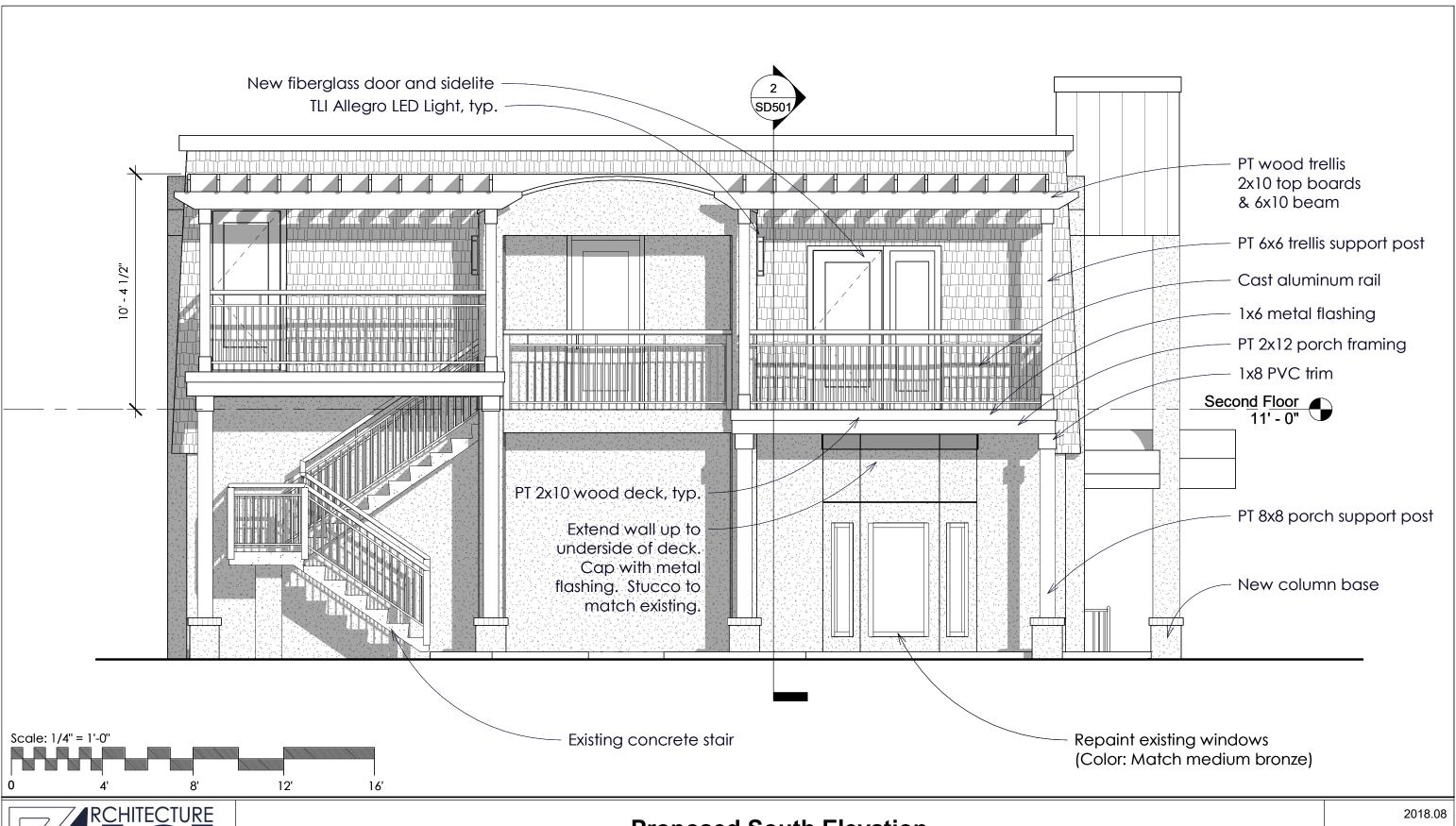
Second Floor Plan





September 4, 2018

EXTERIOR RENOVATIONS TO 6 LAGOON ROAD

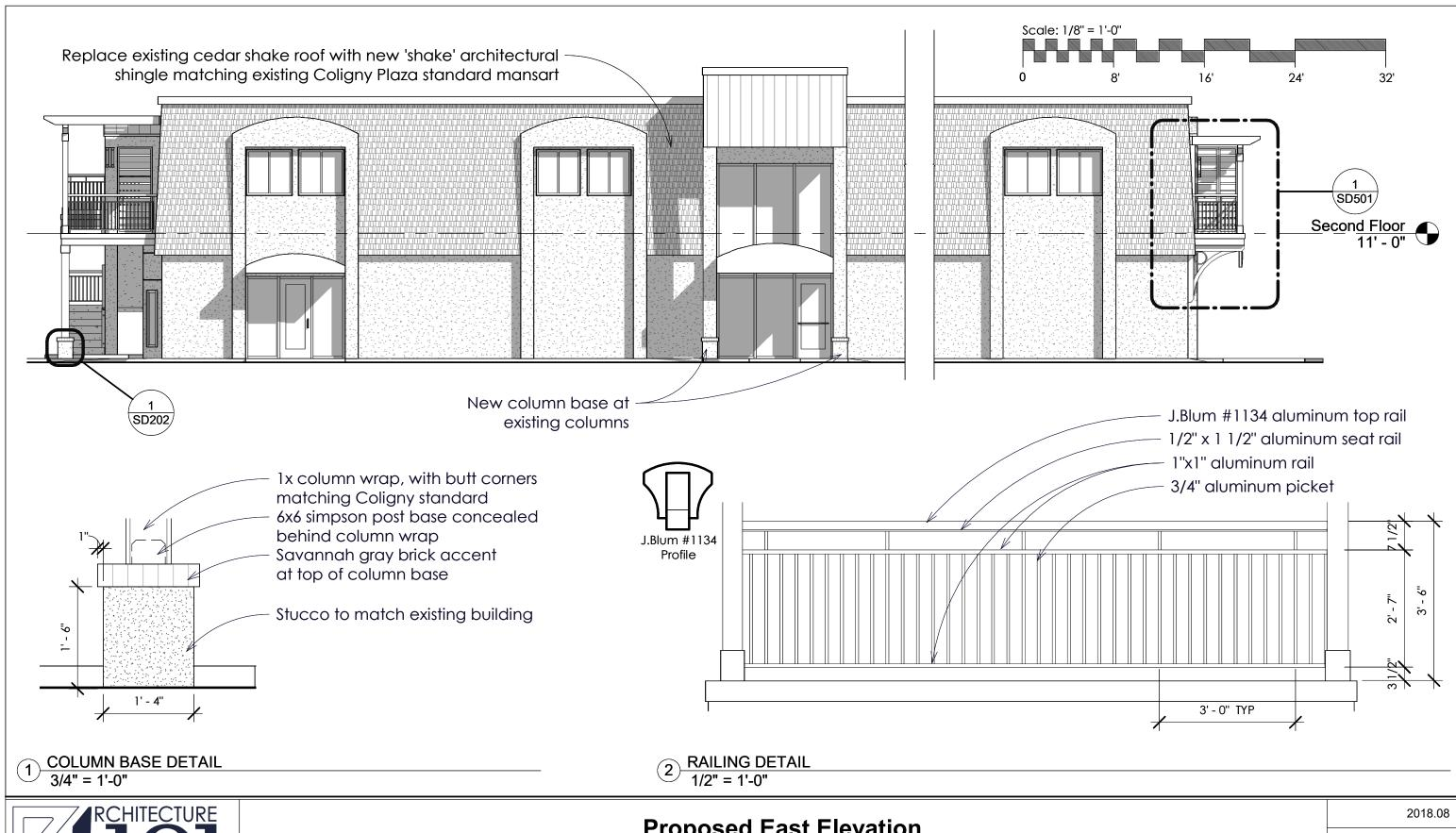




**Proposed South Elevation** 

September 4, 2018

EXTERIOR RENOVATIONS TO 6 LAGOON ROAD

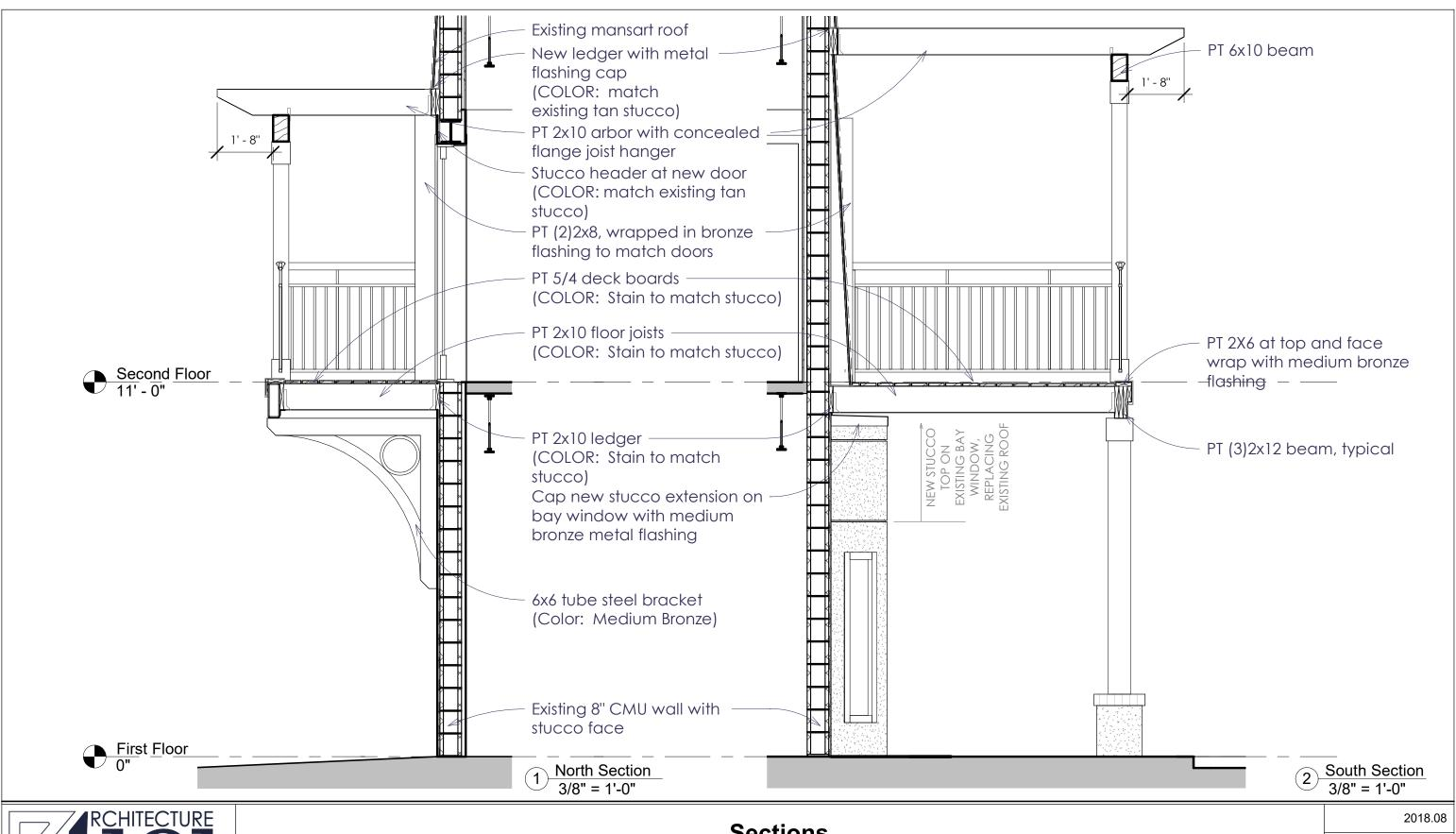




# **Proposed East Elevation**

August 20, 2018

RENOVATIONS TO 6 LAGOON ROAD

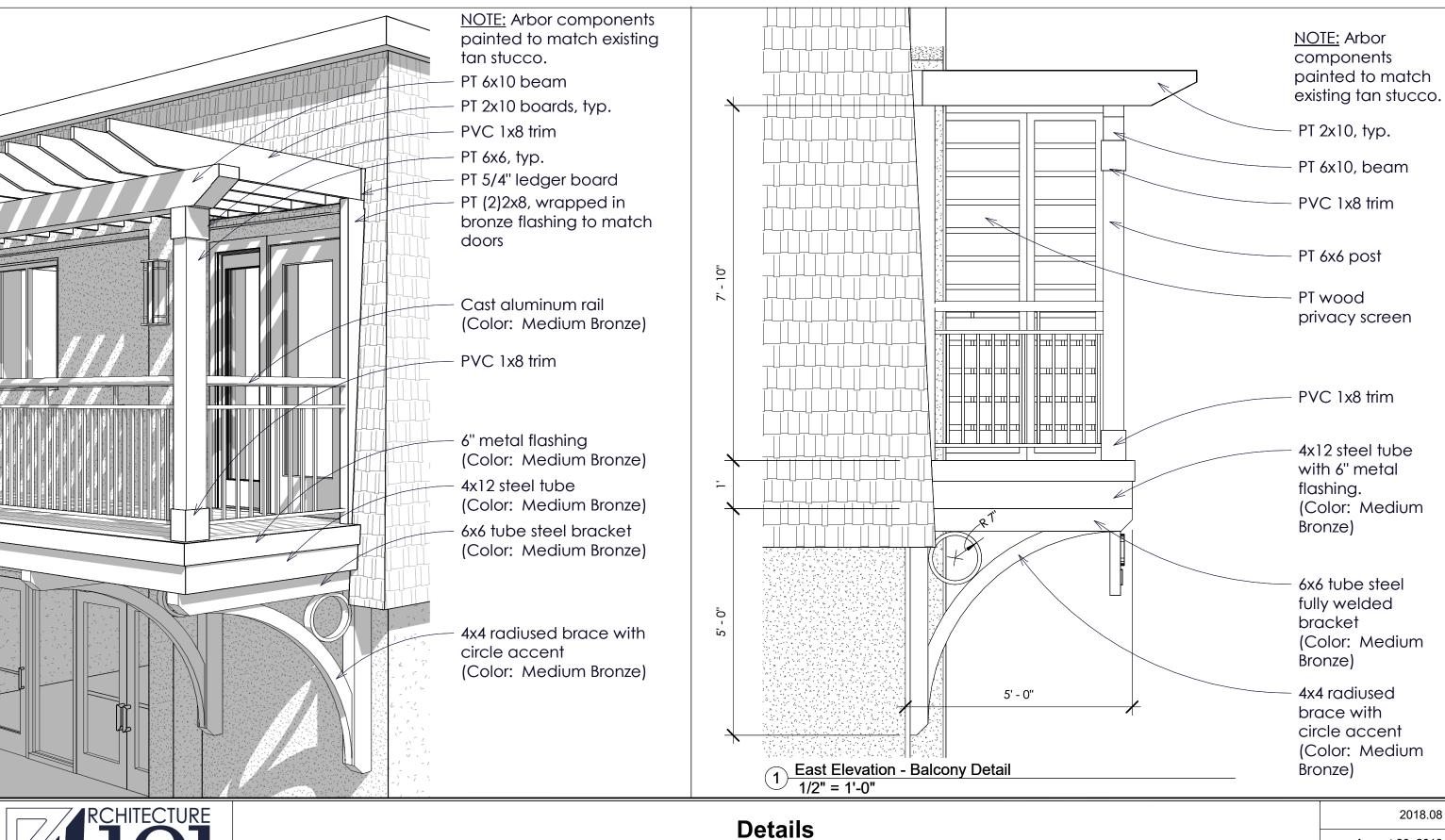




**Sections** 

September 4, 2018

RENOVATIONS TO 6 LAGOON ROAD





August 20, 2018

RENOVATIONS TO 6 LAGOON ROAD





**Proposed Lagoon Road View (Northeast)** 

2018.08

August 20, 2018

RENOVATIONS TO 6 LAGOON ROAD

A701





**Proposed Coligny View (Southeast)** 

August 20, 2018

RENOVATIONS TO 6 LAGOON ROAD

A702

## **DESIGN TEAM/DRB COMMENT SHEET**

The comments below are staff recommendations to the Design Review Board (DRB) and do NOT constitute DRB approval or denial.

PROJECT NAME: 6 Lagoon			DRB	#: DRB-001931-2018
DATE: 08/16/2018				
RECOMMENDATION: Approval RECOMMENDED CONDITIONS:  1. Provide dimension of new planted area reviewed by Staff as part of the Minor I.  2. Revise the Landscape Plan to specify the planting beds shall be mulched with shree	along east elev DPR. at all existing	ation, p	mulch shall be rem	oved and replaced with topsoil mixture and all
APPLICATION MATERIAL				
DRB REQUIREMENTS	Complies	N.	N . A . II . I I	Comments or Conditions
	Yes	No	Not Applicable	
Demolition Plan if needed	Yes	NO 🖂	Not Applicable	Not provided as a separate plan
	Yes		Not Applicable	
Demolition Plan if needed			Not Applicable	Not provided as a separate plan  Roof shingles previously changed and landscape areas
Demolition Plan if needed			Not Applicable	Not provided as a separate plan  Roof shingles previously changed and landscape areas
Demolition Plan if needed Existing Conditions match As-Built			Not Applicable  Not Applicable	Not provided as a separate plan  Roof shingles previously changed and landscape areas
Demolition Plan if needed Existing Conditions match As-Built  ARCHITECTURAL DESIGN	Complies			Not provided as a separate plan  Roof shingles previously changed and landscape areas differ between plan and on site

LANDSCAPE DESIGN				
DESIGN GUIDE/LMO CRITERIA	Complies Yes	No	Not Applicable	Comments or Conditions
Provides Landscaping of a scope and size that is in proportion to the scale of the development		$\boxtimes$		Provide a landscape Plan. Done.
NATURAL RESOURCE PROTECTIO	N .			
DESIGN GUIDE/LMO CRITERIA	Complies Yes	No	Not Applicable	Comments or Conditions
Supplemental and replacement trees meet LMO requirements for size, species and number		$\boxtimes$		Provide a Landscape Plan that includes a Live Oak at Lagoon and the back of the building. Done.
MISC COMMENTS/QUESTIONS				
1. Show 20' street setback off Lagoon per LMO	6-3-105.B.3 (Balo	cony may	occupy the Street Set	back) Added.
2. The project requires a Minor DPR.				
3. Provide a Landscape Plan. Done.				
4. Revise the site plan to show, at a minimum the				
5. The privacy screen seems out of place on the C				
6. Remove asphalt to reconfigure and clarify the l				
7. Remove the sidewalk in the island on the Colig				
				al to replace the wood shingles. In reconsideration of the
context, given the prevalence of green asphalt s				
		ing stall	depth and drive isle be	chind parking stalls. LMO nonconformities (parking
stall and drive isle dimensions) cannot be make	e worse.			



# Town of Hilton Head Island

Community Development Department

One Town Center Court Hilton Head Island, SC 29928

Phone: 843-341-4757 Fax: 843-842-8908

www.hiltonheadislandsc.gov

FOR OFFICIAL U	JSE ONLY
Date Received:	
Accepted by:	
DRB #:	
Meeting Date:	

Applicant/Agent Name: LAURA BISCHOFBERSTR Company: J. BANKS DESIGN GROUP	2
Mailing Address: 35 MAIN STREET City: HILTON HEAD State: C Zip: 2997	1
Telephone: (943) (181.5122 Fax: E-mail: laura bisch of berger@jbanksde)	19
Project Name: VILLAGE HOUSE Project Address: 3 WIMBLEDON COURT HHI,	S
Parcel Number [PIN]: R 10 009 000 699 E 0000	
Zoning District: PD-   Overlay District(s): COP	
CORRIDOR REVIEW, MAJOR	
DESIGN REVIEW BOARD (DRB) SUBMITTAL REQUIREMENTS	
	<u>.</u>
Digital Submissions may be accepted via e-mail by calling 843-341-4757.	
Project Category:	
Concept Approval – Proposed Development Alteration/Addition	
Final Approval – Proposed Development Sign	
Submittal Requirements for All projects:	Ī
Private Architectural Review Board (ARB) Notice of Action (if applicable): When a project is within the	
jurisdiction of an ARB, the applicant shall submit such ARB's written notice of action per LMO Section 16-	
2-103.I.4.b.iii.01. Submitting an application to the ARB to meet this requirement is the <u>responsibility of the</u>	
applicant.	
Filing Fee: Concept Approval-Proposed Development \$175, Final Approval – Proposed Development \$175,	
Alterations/Additions \$100, Signs \$25; cash or check made payable to the Town of Hilton Head Island.	
Additional Submittal Requirements:	Ī
Concept Approval – Proposed Development	
A survey (1"=30' minimum scale) of property lines, existing topography and the location of trees meeting the	
tree protection regulations of Sec. 16-6-104.C.2, and if applicable, location of bordering streets, marshes and beaches.	
A site analysis study to include specimen trees, access, significant topography, wetlands, buffers, setbacks,	
views, orientation and other site features that may influence design.	
A draft written narrative describing the design intent of the project, its goals and objectives and how it reflects	
the site analysis results.  Context photographs of neighboring uses and architectural styles.	
Conceptual site plan (to scale) showing proposed location of new structures, parking areas and landscaping.	
Conceptual sketches of primary exterior elevations showing architectural character of the proposed	
development, materials, colors, shadow lines and landscaping.	

guidelines of Sec. 16-3-106.F.3. Final site development plan meeting to Final site lighting and landscaping plans. Final floor plans and elevation drawing colors with architectural sections and A color board (11"x17" maximum) colors elevations, and indicating the manufation and Any additional information requested.	ow the project conforms with the conceptual approval and design review the requirements of Appendix D: D-6.F. ans meeting the requirements of Appendix D: D-6.H and D-6.I. ngs (1/8"=1'-0" minimum scale) showing exterior building materials and details to adequately describe the project. ontaining actual color samples of all exterior finishes, keyed to the acturer's name and color designation. If by the Design Review Board at the time of concept approval, such as the Board finds necessary in order to act on a final application.
additional materials.  A survey (1"=30' minimum scale) of	approval of proposed development as listed above, plus the following property lines, existing topography and the location of trees meeting the -6-104.C.2, and if applicable, location of bordering streets, marshes and
For freestanding signs:  Site plan (1"=30' minimum scale) shand property lines.  Proposed landscaping plan.	wing dimensions, type of lettering, materials and actual color samples.  owing location of sign in relation to buildings, parking, existing signs,
Location, fixture type, and wattage of	ng depicting the proposed location of the sign.  f any proposed lighting.  de deadline date in order to be reviewed by the DRB per LMO Appendix D: D-23.
<del>-</del>	encouraged to attend the meeting.  ad/or restrictions that are contrary to, conflict with, or prohibit ne private covenants and/or restrictions must be submitted with
factual, and complete. I hereby agree to ab	nation on this application and all additional documentation is true, side by all conditions of any approvals granted by the Town of Hilton ditions shall apply to the subject property only and are a right or
I further understand that in the event of a set forth in the Land Management Ordinan	State of Emergency due to a Disaster, the review and approval times ce may be suspended.
William B. Pettite	08/28/2018
SIGNATURE Last Revised 01/21/15	DATE 2



July 27, 2018

J. Banks Design 35 Main Street Hilton Head Island, SC 29926

**RE: Village House Exterior Selections** 

Dear J. Banks Design,

This letter is meant to serve a documentation that the Village House Board of Directors has reviewed and approved all exterior selections, materials and renderings of the renovation of the exterior of the building.

Please feel free to contact me if you need any further information.

Sincerely,

Patricia A. Miller

Patricia A. Miller Community Association Manager



## VILLAGE HOUSE – NARRATIVE

Village House is currently looking to renovate their property by updating the exterior of their existing building.

The goal of this renovation is to refresh the current appearance and bring the building up to date. Village

House has selected J. Banks Design Group to design and coordinate the exterior finish selections. J. Banks

has proposed painting the exterior of the building, updating the existing columns of the entry and installing a

new metal roof on the updated porte-cochere. All of these proposed items will enhance the appearance

of Village House as well as Wimbledon Court.

# VILLAGE HOUSE – SITE PICTURES



ABOVE AND BELOW: VILLAGE HOUSE STREET VIEW





# VILLAGE HOUSE – ADJACENT PROPERTIES



OCEAN PALMS



THE LYONS



DEVONSHIRE



ROYAL DUNES RESORT

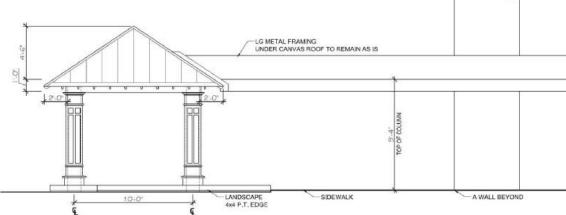


DEVONSHIRE

## VILLAGE HOUSE - PROPOSED RENDERING



BEFORE



SIDE ELEVATION OF EXTERIOR ENTRY



SHAKE GRAY METAL ROOF

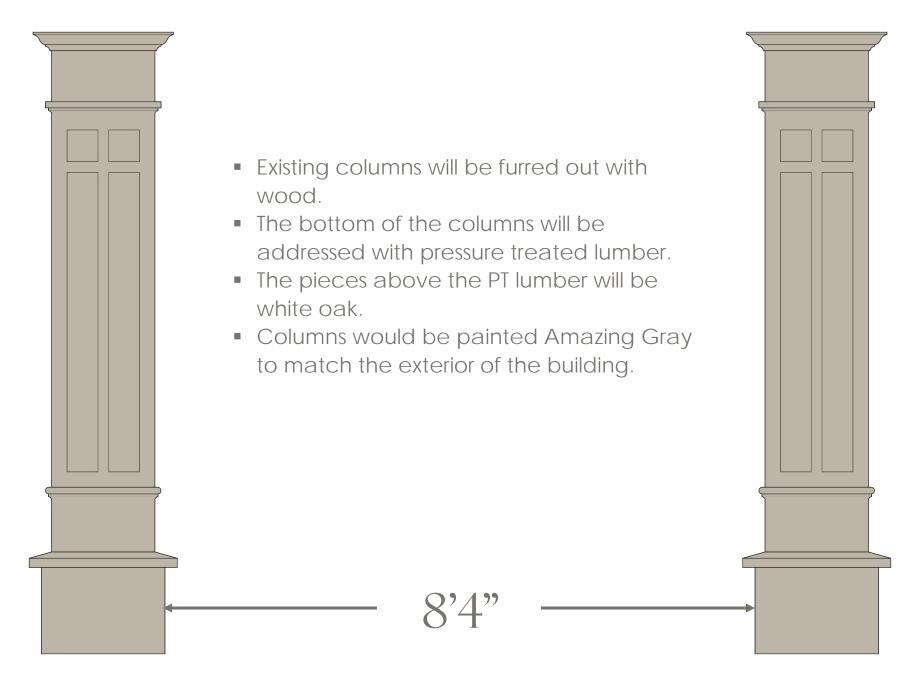


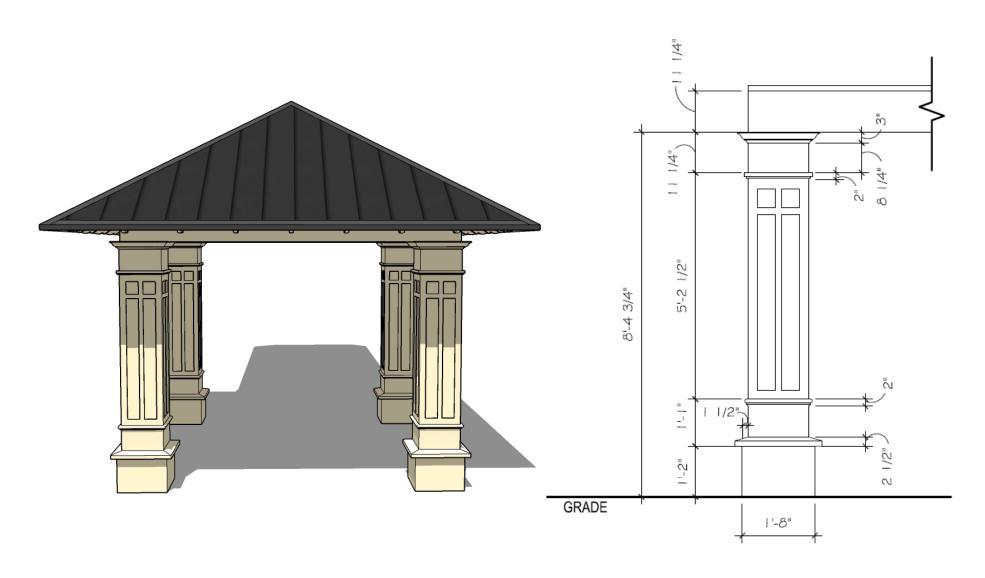
SHERWILLIAMS AMAZING GRAY



**AFTER** 







COLUMN DETAILS

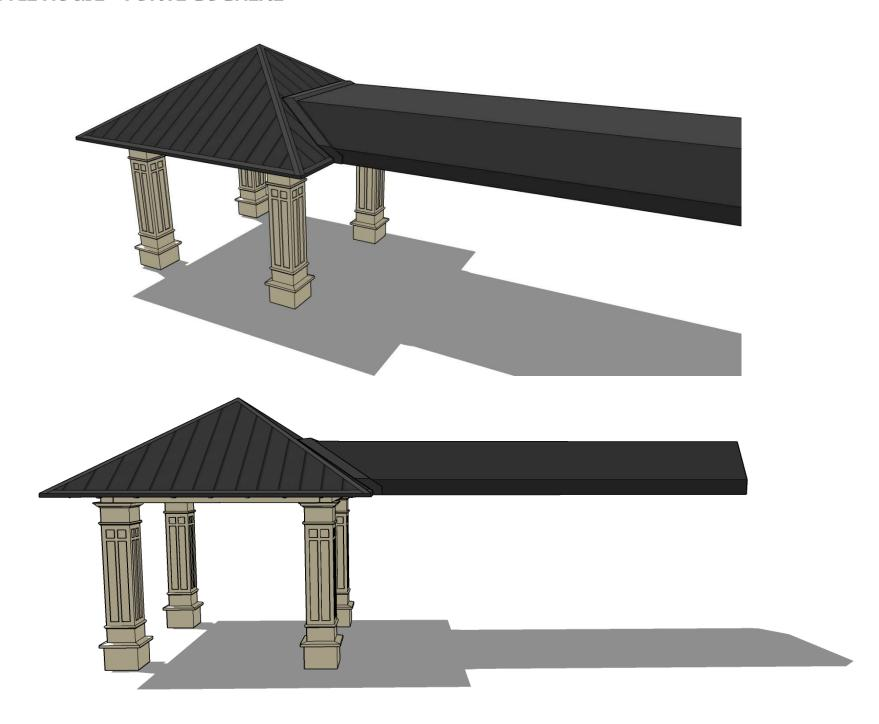
SCALE: 1/2" = 1'-0"

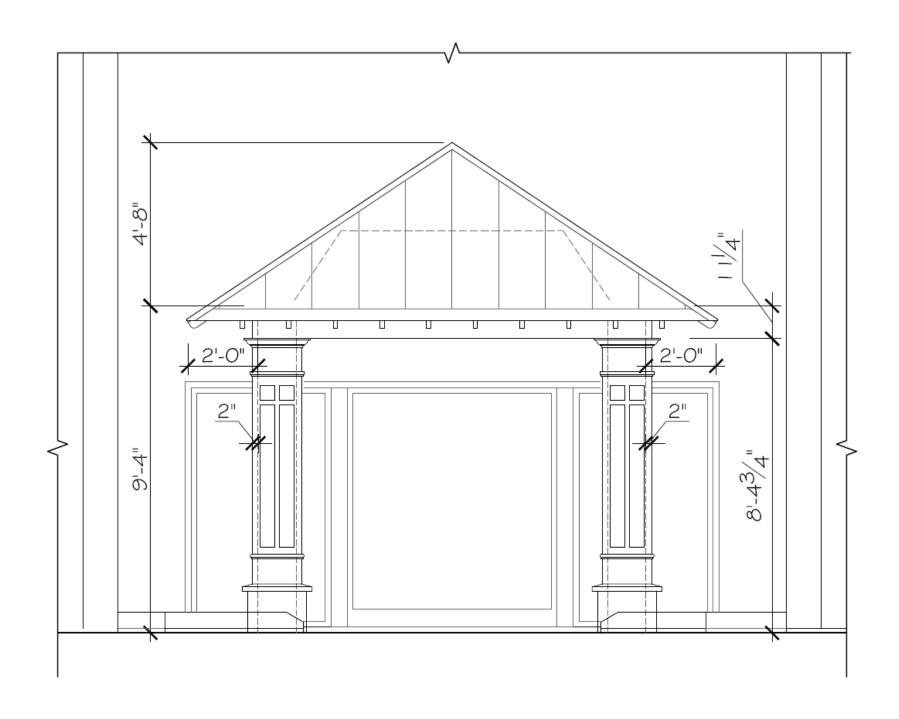
## VILLAGE HOUSE - PAINT PROGRESSION

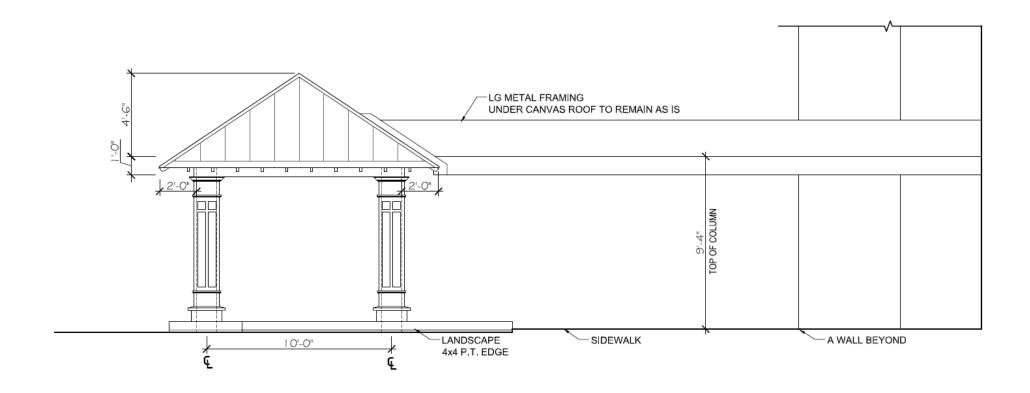
 Please reference the chart shown to show our progression of paint colors.

 We are proposing Amazing Gray for the exterior paint color for Village House

China White
Aesthetic White
Drift of Mist
Amazing Gray

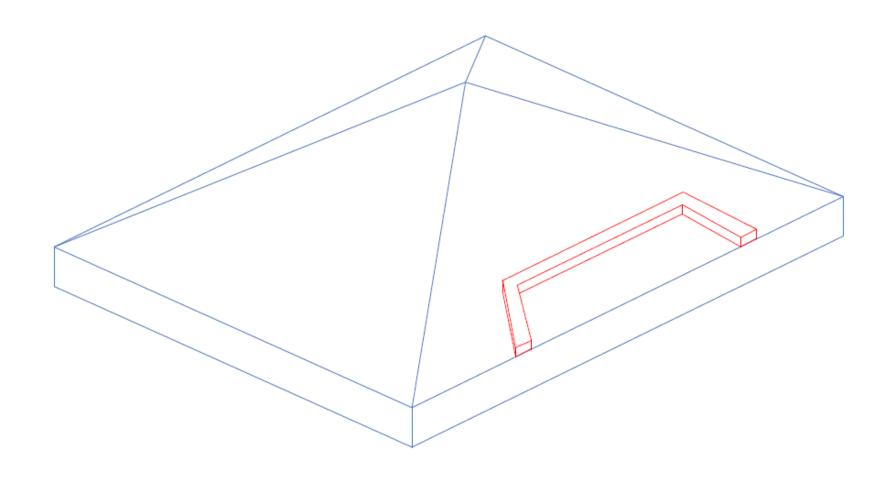




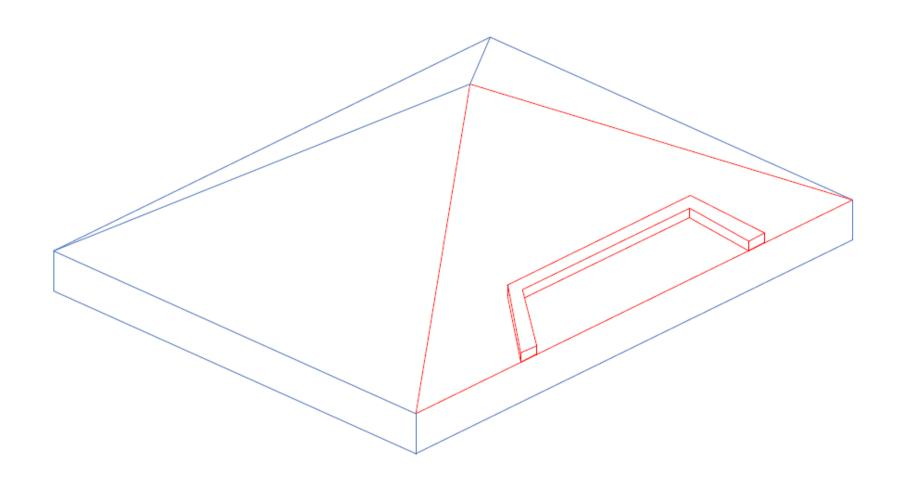


### VILLAGE HOUSE – ROOFING DETAILS

- INSTALL PRESSURE TREATED BLOCKING (CANOPY FRAME RECEIVER)
   WRAP PRESSURE TREATED BLOCKING WITH HI-TEMP ICE AND WATER SHIELD

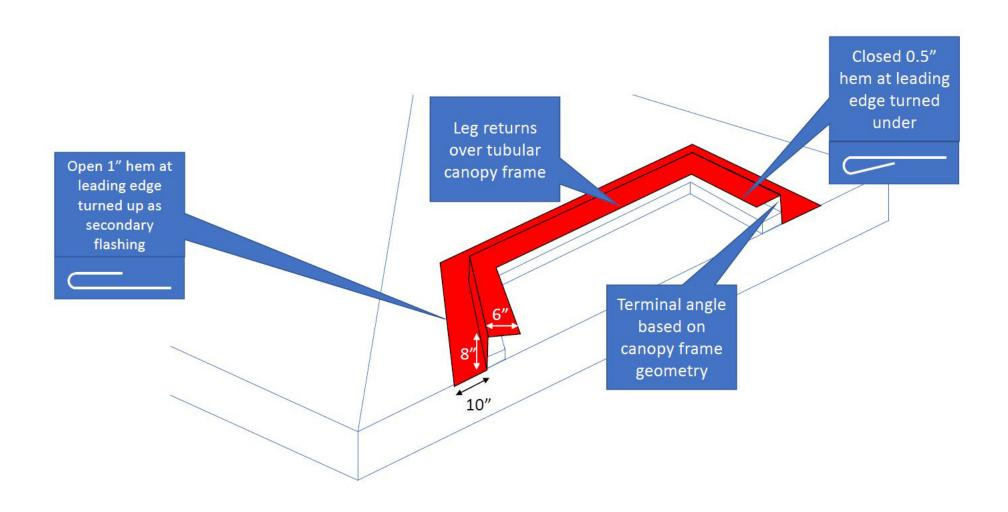


> INSTALL FULLY AHERED TPO SINGLE-PLY MEMBRANE (SINGLE FACET INSTALL)



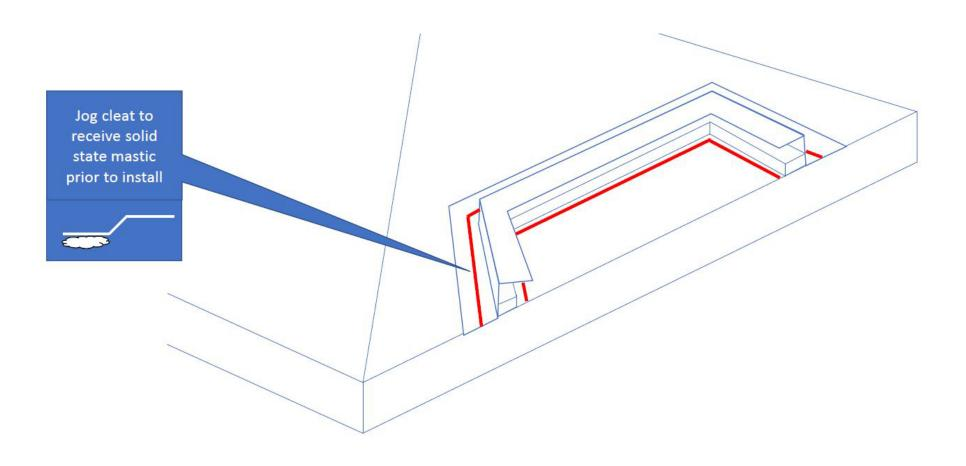
### VILLAGE HOUSE - ROOFING DETAILS

> INSTALL VERTICAL TRANSITION FLASHING (PRE-FINISHED 24 GA. GALVALUME)



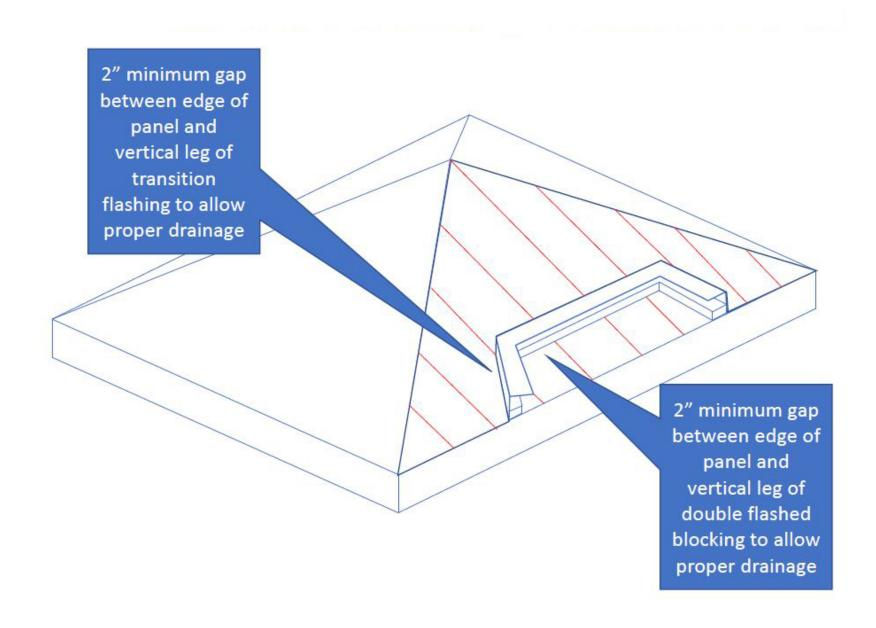
## VILLAGE HOUSE – ROOFING DETAILS

> INSTALL JOG CLEAT (PRE-FINISHED 24 GA. GALVALUME)



### VILLAGE HOUSE – ROOFING DETAILS

#### > INSTALL STANDING SEAM PANELS



## **DESIGN TEAM/DRB COMMENT SHEET**

The comments below are staff recommendations to the Design Review Board (DRB) and do NOT constitute DRB approval or denial.

PROJECT NAME: Village House	DRB#: DRB-002030-2018	
DATE: 08/30/2018		
RECOMMENDATION: Approval RECOMMENDED CONDITIONS:	Approval with Conditions   Denial   Denial	
MISC COMMENTS/QUESTIONS		



# Town of Hilton Head Island

# Community Development Department

One Town Center Court Hilton Head Island, SC 29928 Phone: 843-341-4757 Fax: 843-842-8908

www.hiltonheadislandsc.gov

FOR OFFICIAL USE ONI	LY
Date Received:	
Accepted by:	
DRB #:	
Meeting Date:	

Owner - Jason Shroff Applicant/Agent Name: Agrent -Brett Callaghan	Company: HH Island	Acquisition Partr	ners, LLC	
Mailing Address: 9654 North King's Hwy, Unit 101	City: Myrtle Beach	State: SC	Zip: 29572	
Telephone: 843-222-5764 Fax:	E-mail: JShroff@oc			
Project Name: Hilton Head - Port Royal	Project Address: Folly Field	roject Address: Folly Field Road		
Parcel Number [PIN]: R <u>5 1 0 -0 0 9 - 0 0 0 - 0 2 7 7 -</u>	0000			
Zoning District: RD	Overlay District(s): COR			
CORRIDOR	REVIEW, MAJOR			
DESIGN REVIEW BOARD (DE	RB) SUBMITTAL RE	QUIREME	NTS	
Digital Submissions may be accepted via e-mail by c	ealling 843-341-4757.			
Project Category:				
Concept Approval – Proposed Development Alteration/Addition				
X Final Approval – Proposed Development	Sign	1		
Submittal Requirements for All projects:				
Private Architectural Review Board (ARB) Notice of Action (if applicable): When a project is within the jurisdiction of an ARB, the applicant shall submit such ARB's written notice of action per LMO Section 16-2-103.I.4.b.iii.01. Submitting an application to the ARB to meet this requirement is the responsibility of the applicant.				
X Filing Fee: Concept Approval-Proposed Development \$175, Final Approval – Proposed Development \$175, Alterations/Additions \$100, Signs \$25; cash or check made payable to the Town of Hilton Head Island.				
Additional Submittal Requirements:  Concept Approval – Proposed Development  A survey (1"=30' minimum scale) of property 1 tree protection regulations of Sec. 16-6-104.C. beaches.  A site analysis study to include specimen trees views, orientation and other site features that reflects the site analysis results.  Context photographs of neighboring uses and a Conceptual site plan (to scale) showing propose Conceptual sketches of primary exterior elevated development, materials, colors, shadow lines a	2, and if applicable, location of access, significant topography may influence design. intent of the project, its goals architectural styles. ed location of new structures, ions showing architectural characteristics.	f bordering street y, wetlands, buffer and objectives and parking areas and	s, marshes and ers, setbacks, d how it landscaping.	

Last Revised 01/21/15

Additional Submittal Requirements:				
Final Approval – Proposed Development				
X A final written narrative describing how the project of	conforms with the conceptual approval and design			
review guidelines of Sec. 16-3-106.F.3.				
X Final site development plan meeting the requirement				
X Final site lighting and landscaping plans meeting the	*			
	minimum scale) showing exterior building materials and			
colors with architectural sections and details to adeq				
X A color board (11"x17" maximum) containing actual				
elevations, and indicating the manufacturer's name a				
X Any additional information requested by the Design				
scale model or color renderings, that the Board finds	necessary in order to act on a final application.			
Additional Submittal Requirements:				
Alterations/Additions				
HOUSE AND THE CONTRACT CONTRAC	posed development as listed above, plus the following			
additional materials.				
A survey (1"=30' minimum scale) of property lines, e	existing topography and the location of trees meeting the			
	if applicable, location of bordering streets, marshes and			
beaches.				
Photographs of existing structure.				
Aller ICI will be				
Additional Submittal Requirements:				
Signs  Accurate color rendering of sign showing dimensions	s, type of lettering, materials and actual color samples.			
Neediate color rendering of sign showing dimensions	s, type of fettering, materials and actual color samples.			
For freestanding signs:				
	of sign in relation to buildings, parking, existing signs,			
and property lines.				
Proposed landscaping plan.				
Farmer II siemer				
For wall signs:  Photograph or drawing of the building depicting the p	promoted location of the gign			
Location, fixture type, and wattage of any proposed l				
Boution, fixture type, and wattage of any proposed in	ighting.			
Note: All application items must be received by the deadline date in o	order to be reviewed by the DRR per LMO Appendix D: D-23			
A representative for each agenda item is strongly encouraged to atte	nd the meeting.			
Are there recorded private covenants and/or restriction the proposed request? If yes, a copy of the private cove this application. YES XNO				
the opposite Early Early				
To the best of my knowledge, the information on this	application and all additional documentation is true,			
factual, and complete. I hereby agree to abide by all condi-	**			
Head Island. I understand that such conditions shall ap	V 11 C V			
obligation transferable by sale.				
·				
I further understand that in the event of a State of Emergency due to a Disaster, the review and approval times				
set forth in the Land Management Ordinance may be suspended.				
1 X /~				
	August 28, 2018			
SIGNATURE	DATE			
Last Revised 01/21/15	2			

### **Hilton Head Port Royal Resort**

Hilton Head Island, SC

### **Final DRB Project Narrative**

August 28, 2018

HH Island Acquisition Partners LLC is proposing to construct a new resort facility to replace the previous development known as The Port Royal Racquet Club Tract (parcel 4 – Wimbledon Court) along Folly Field Road and adjacent to Fiddler's Cove, The Lyons and Ocean Palms Villas. The existing property consists of approximately 8.4 acres of land with remnants of the Racquet Club remaining on the site including portions of Wimbledon Court, existing parking spaces, an existing pro-shop/club building, and tennis courts.

HH Island Acquisition Partners is looking to redevelop the property into a signature destination resort that will be operated by Bluegreen Vacations. The proposed resort will incorporate island character within the site plan and architecture. The proposed building composition will consist of (3) four story and (4) three story residential structures. Total units proposed for the resort will be 132 units with a mixture of 1, 2, and 3 bedrooms. The scale of these structures is in keeping with the adjacent existing developments and appropriate for the surrounding neighborhoods.

The development will be constructed in two phases. The first phase will include the clubhouse, maintenance and laundry facility, guest amenities such as a resort pool and spa, pool house with restrooms and showers, covered pool pavilion, outdoor grill and pizza oven, tot lot, four (4) residential structures along the entry drive. The second phase will include the final three (3) residential structures, the remainder of the entry drive and sidewalks. Some additional site features include well landscaped walking paths and common areas that connect to the Town's bike path. Bicycle parking is provided at each building and adjacent to the clubhouse.

There are two significant trees (Live Oak and Cork Oak) located on the property. These trees are being preserved with less than 20% of each tree's surveyed rootzone impacted. There are several areas of existing stands of oaks, pines, and palms throughout the development to be preserved. The proposed detailed planting plan is to utilize mostly native plant material and preserve as many trees and existing vegetation as possible.

The main entry to the site will be offset to the south of the existing entry drive of the Island Club on Folly Field Dr by approximately 465 feet. Access to the site will be via two entrances on Folly Field Dr. The main entry provides a strong sense of arrival for guests with views towards the clubhouse and tabby plaza. The entry will have landscaping, signage, and entry walls as appropriate. There will be pedestrian connectivity including a pathway that connects Wimbledon Drive to Folly Field Road.

Most of the site is a free-draining sandy soil with elevations ranging between 9' and 12'. The proposed residential, amenity and maintenance buildings are set to have a finish floor elevation set at 14.1' or greater. All guest / timeshare visitor parking is located underneath the raised residential structures. Parking has been provided at the appropriate rate for 1, 2, and 3 bedroom units per LMO requirements. The number of vehicle parking spaces to be provided is 167 spaces.

### **Hilton Head Port Royal Resort**

Hilton Head Island, SC

### Final DRB – Responses

August 28, 2018

Previous Conceptual DRB was approved with specific conditions listed below. See responses or clarifications in Blue.

- 1. Light sources shall not exceed 300k. The lighting plan has been updated accordingly.
- 2. The light plan exceeds the average foot candle requirement and revisions need to be made. The lighting plan has been updated accordingly.
- 3. Proved a color board for review at the final submittal. In addition to updated site details that convey all the visible surfaces, a materials and site furnishings board has been provided. An architectural material and color board will be provided at the DRB meeting as well.
- 4. Eliminate the walk between Buildings 6 and 7 to keep out of the Island Club Corridor. Walk has been eliminated.
- 5. Submit an alternate color to the white color paint. Alternate color selections have been provided.
- 6. Consider wider pedestrian paths for the beach access paths provided. The main pedestrian promenade that connects the buildings to the amenity and Islanders Beach Park has been expanded to 8' wide wherever space allows.
- 7. Submit all final samples including sample of roof materials. In addition to updated site details that convey all the visible surfaces, a materials and site furnishings board has been provided. An architectural material and color board will be provided at the DRB meeting as well.
- 8. Show accurate foundations, fill heights, etc. on the maintenance building, the clubhouse, and laundry facility with regard to finish grade. The area around the pool and clubhouse has been carefully studied. An additional tree and limb survey of the two specimen trees was performed. Refer to sheet C4.3 for a detailed grading plan that shows the finished floor of the surrounding buildings and any grade change.
- 9. Include all ramps and changes in grade that will affect the finished floor height in relationship to grade. Refer to sheet C4.3 for a detailed grading plan that shows the finished floor of the surrounding buildings and any grade change and site details for ramps at the entry.
- 10. Consider a lower scale for the buildings. For instance, three stories in lieu of four stores on the four-story buildings. Building massing and overall scale has been carefully studied by the design team. Building sizes and heights vary throughout the site. Additional plant material is being proposed along Folly Field Drive.
- 11. Provide a streetscape elevation along Folly Field Road that shows all buildings in relationship to each other. A streetscape elevation has been provided along Folly Field Road. Additional plant material has been proposed above and beyond the required buffer requirements.
- 12. Eliminate the gingerbread millwork. Gingerbread millwork has been eliminated.
- 13. Increase plant material size in the buffers. Plant material has been substantially increased in the buffer and within the 40' setback off of Folly Field Road in order to visually soften the building elevations. 6" caliper Live Oaks are being proposed for all perimeter plantings in addition to upsized evergreen plantings of Southern Magnolias, Red Cedars, Pines, Dahoon Hollies, Wax Myrtles, and Upright Yaupon Hollies.
- 14. Any and all other submittal requirements are met. Additional information has been provided with relevant cut sheets and callouts. The overall submittal package includes over 200 pages. Any additional detail requested can be provided.




HH ISLAND ACQUISITION PARTNERS, LLC

FIFTEEN WIMBLEDON - OVERALL CONTEXT MAP






















































FIFTEEN WIMBLEDON - PRECEDENT & INSPIRATION

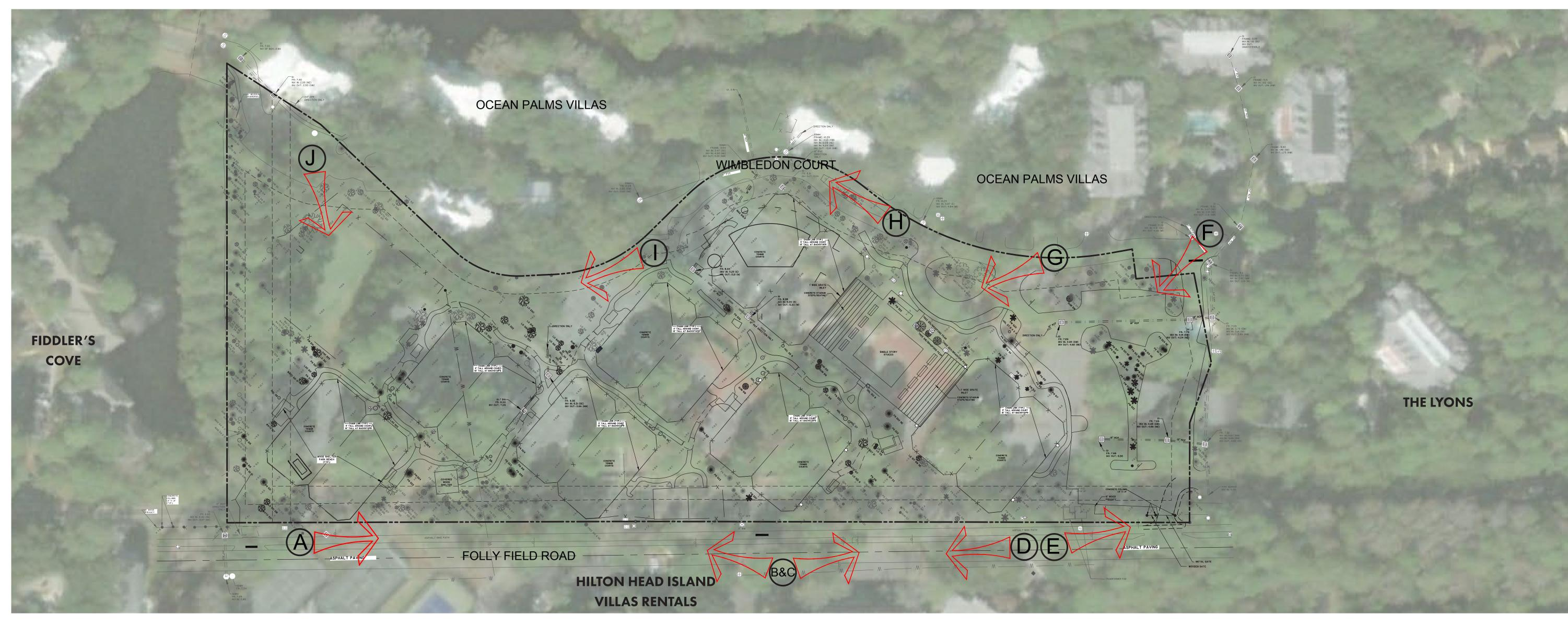






















CONTEXT PHOTOGRAPHS









PORT ROYAL - HILTON HEAD ISLAND, SC



HH ISLAND ACQUISITION PARTNERS, LLC

FIFTEEN WIMBLEDON - OVERALL MASTER PLAN

**FOLLY FIELD RD SECTION** 

\* PROPOSED PLANT MATERIAL SHOWN AFTER ±10-15 YEARS OF OPTIMAL GROWTH. ACTUAL GROWTH IN THE FIELD MAY BE MORE OR LESS DEPENDING ON SITE CONDITIONS & WEATHER PATTERNS

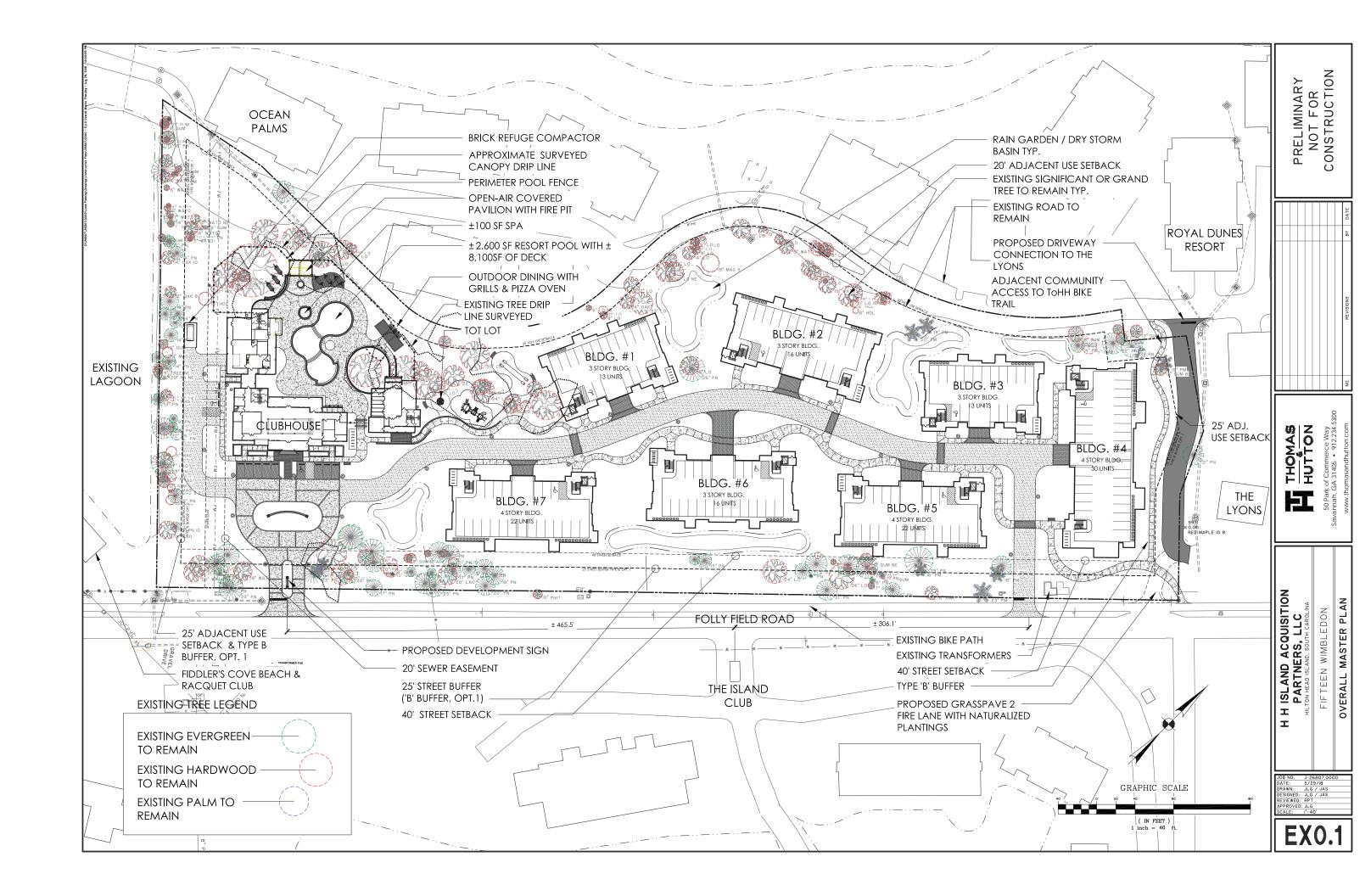


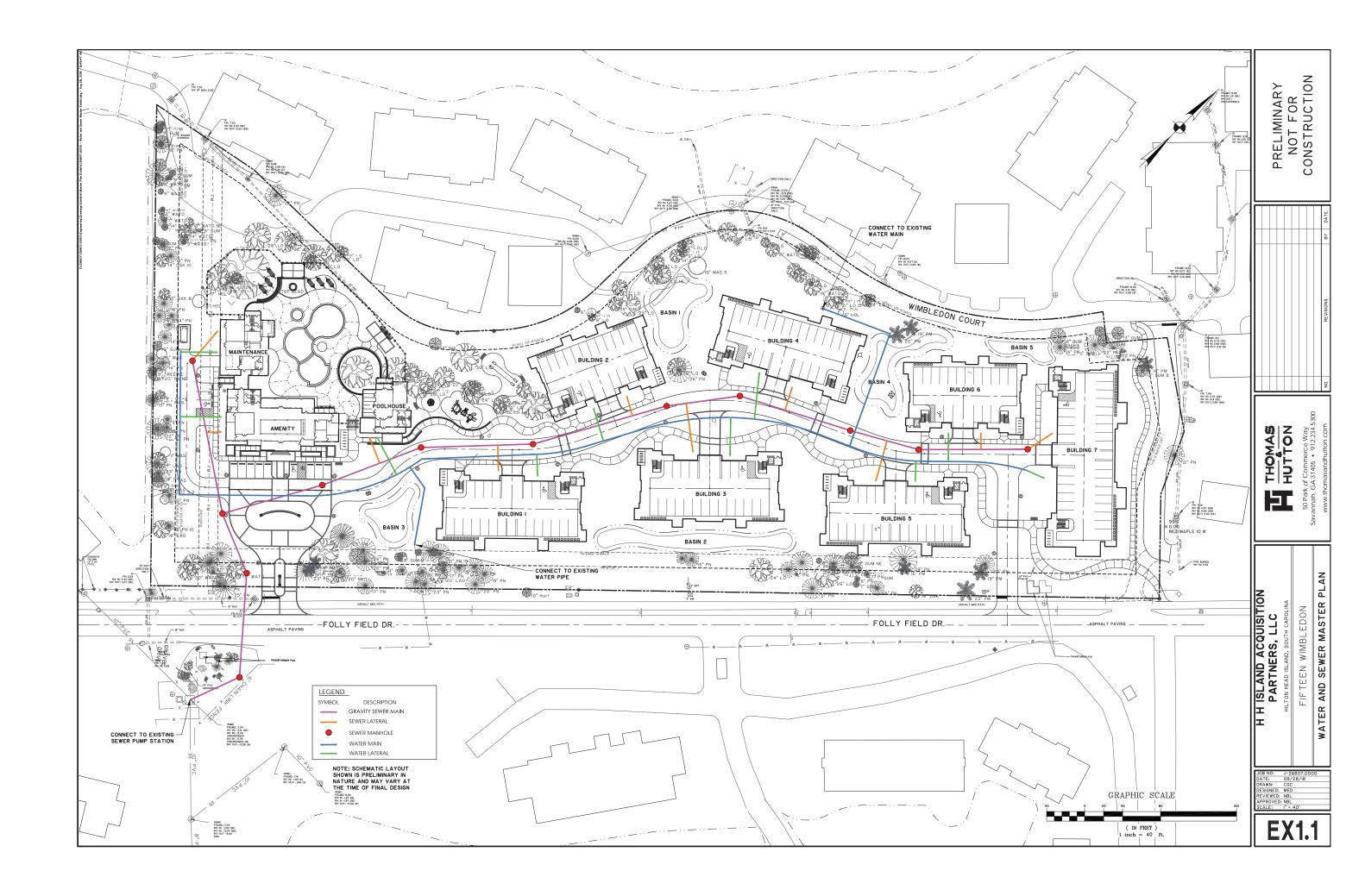


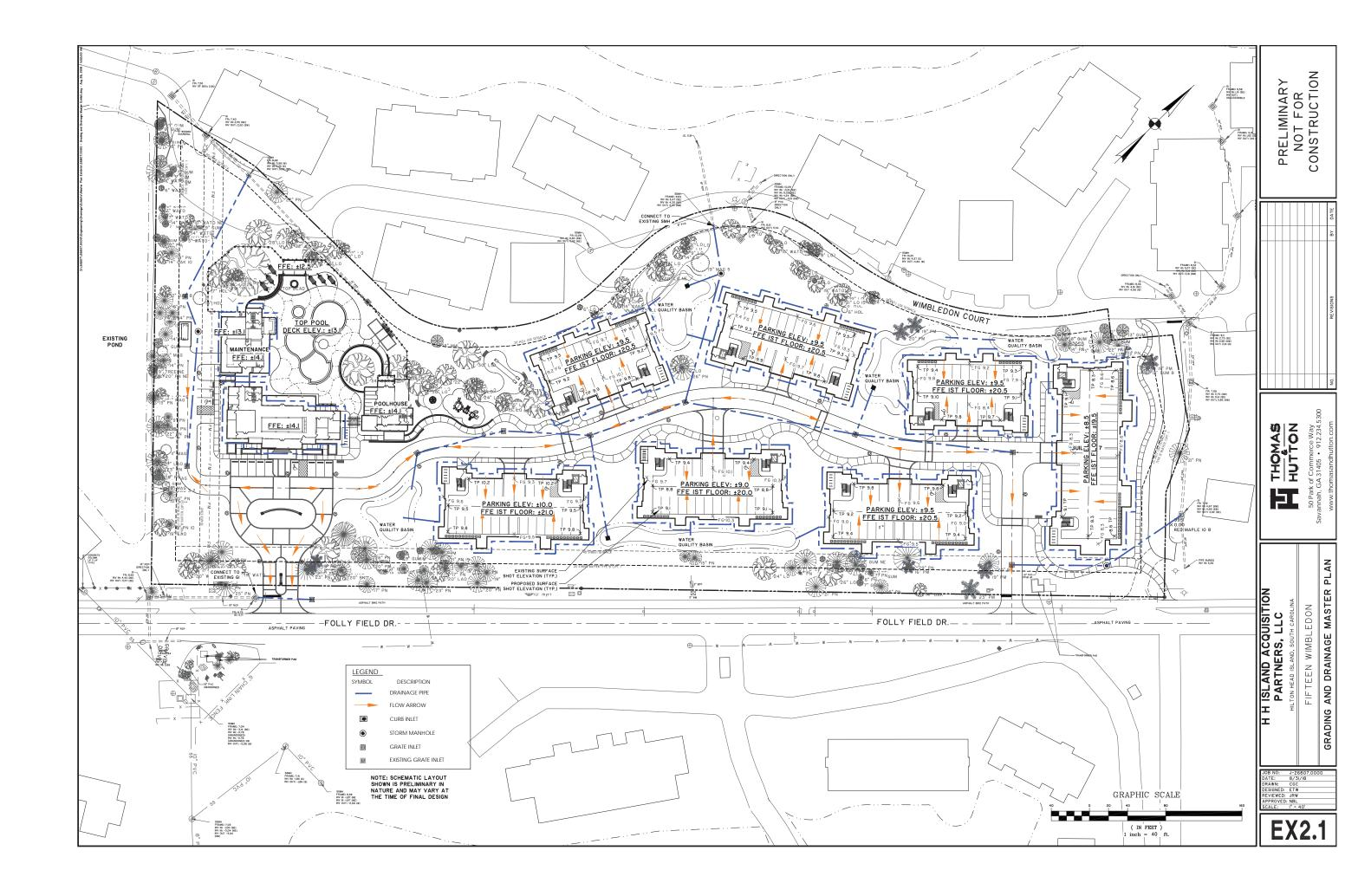


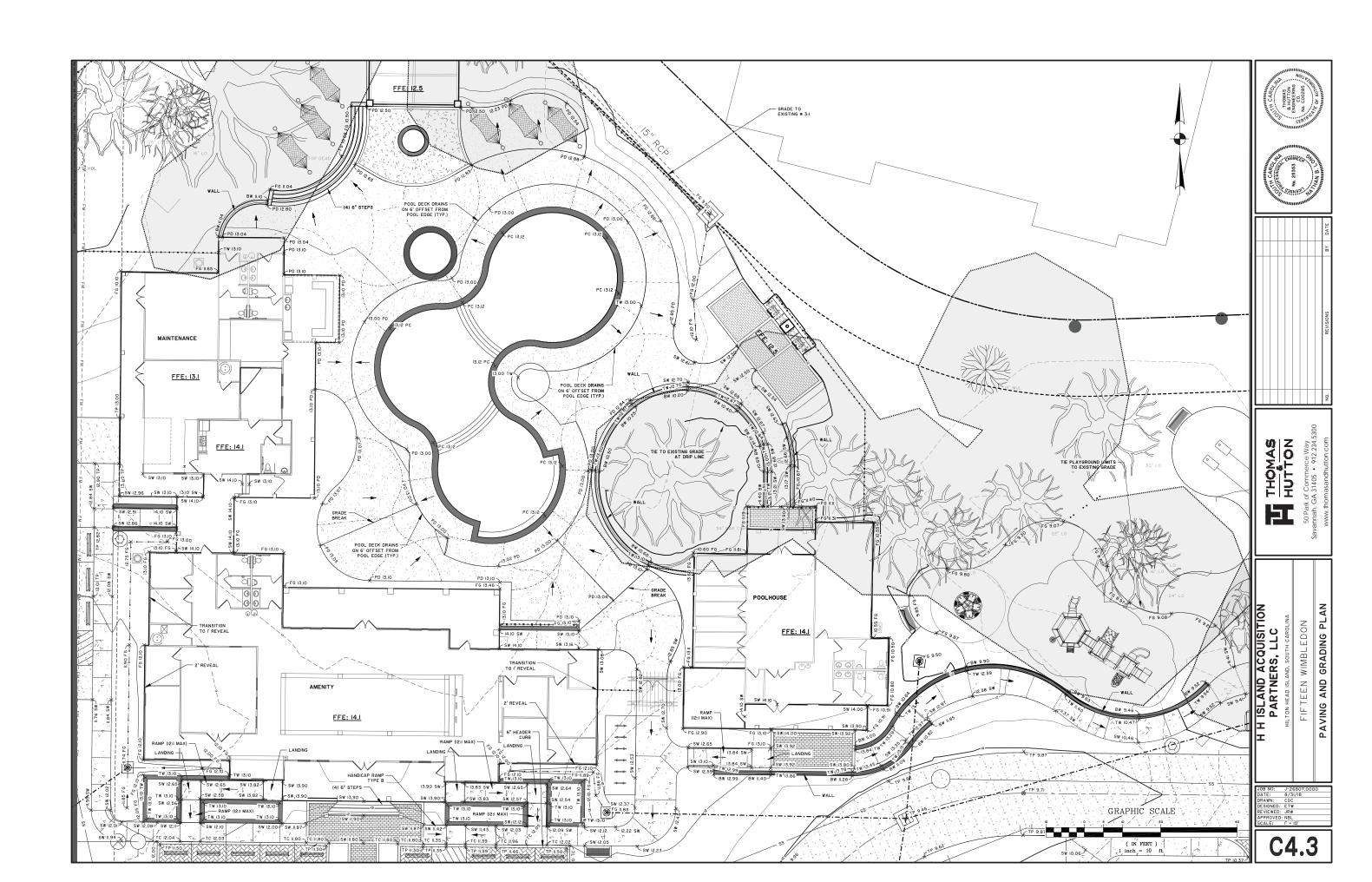
FIFTEEN WIMBLEDON - FOLLY FIELD SECTION

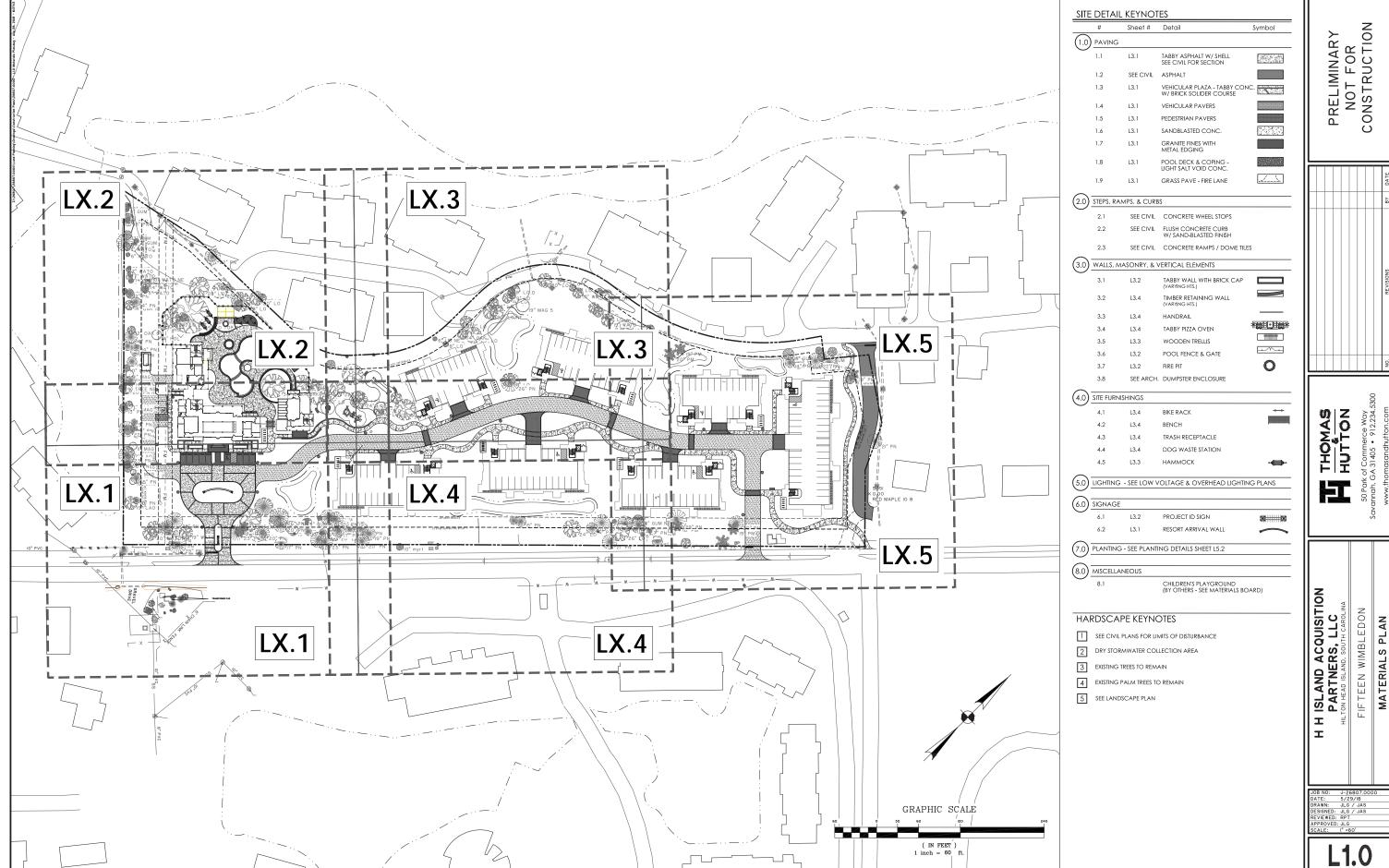





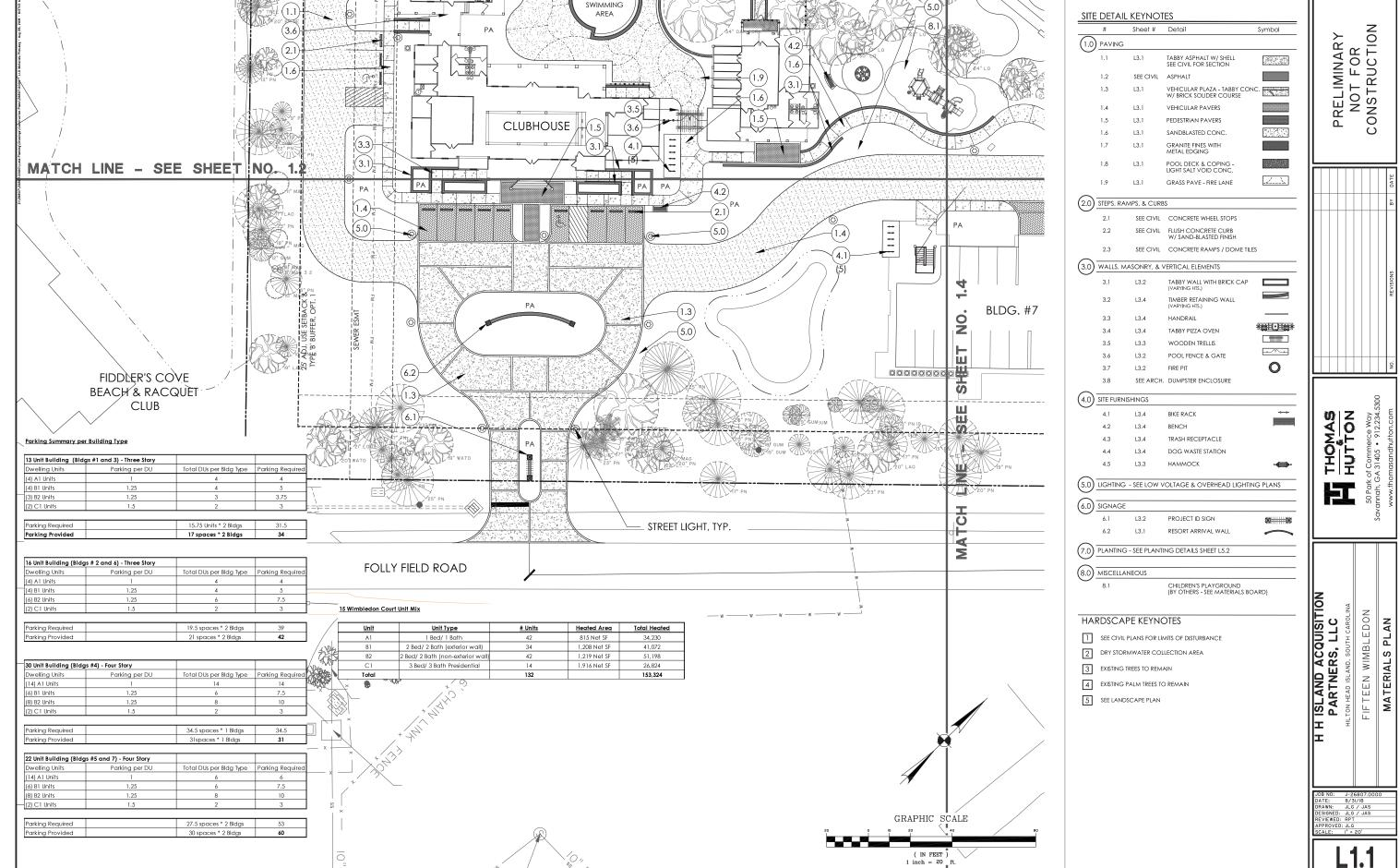




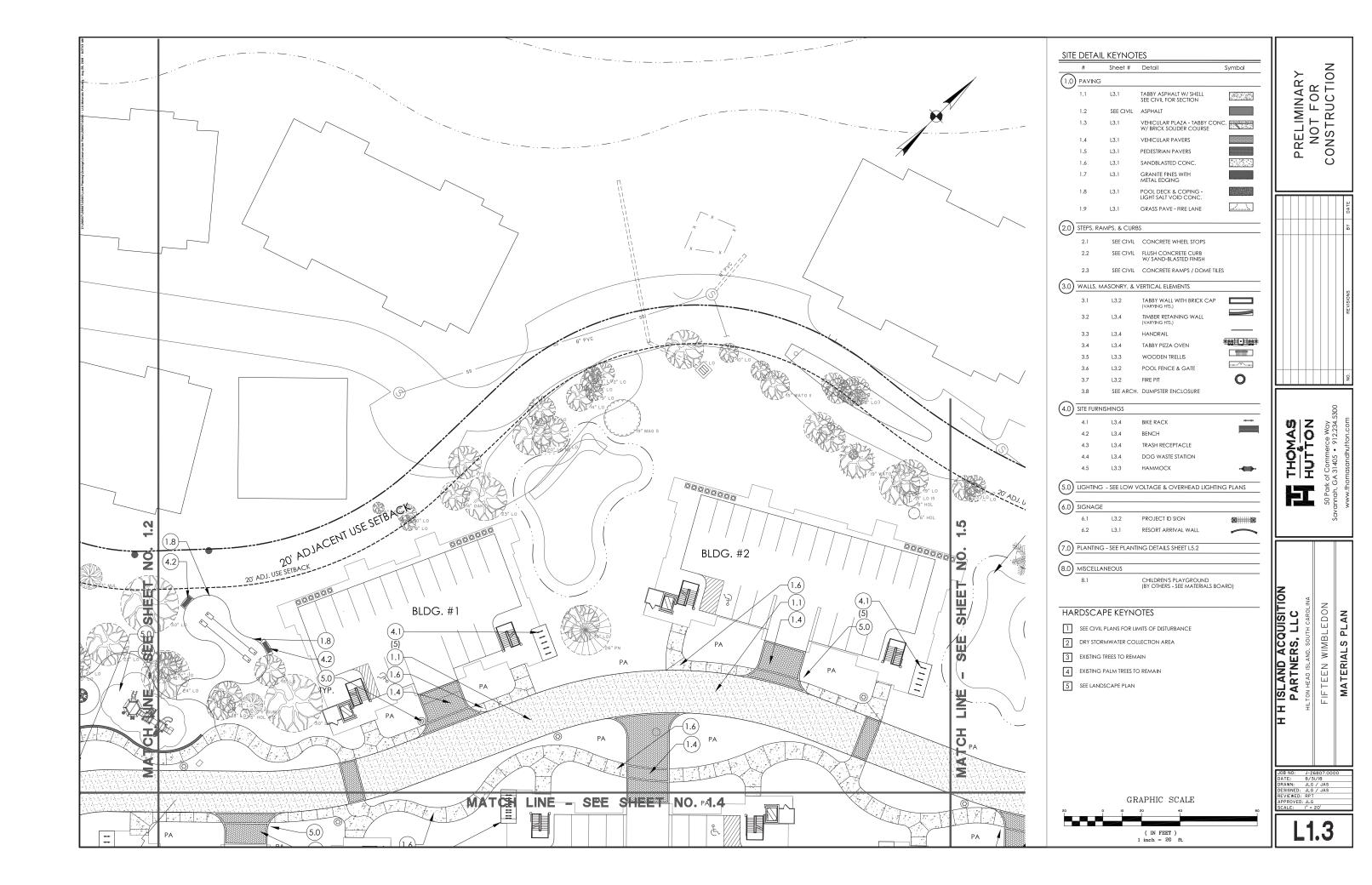


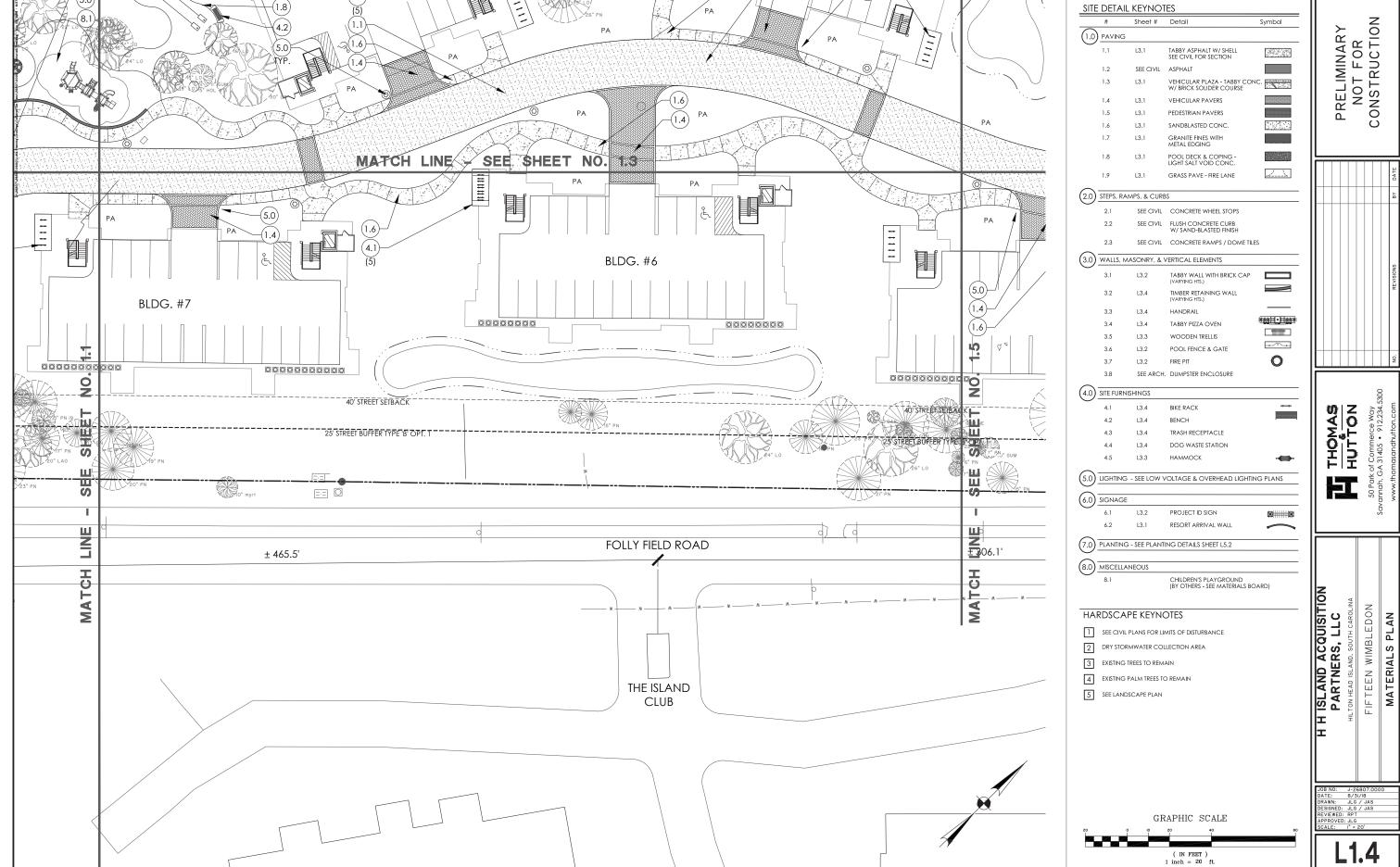





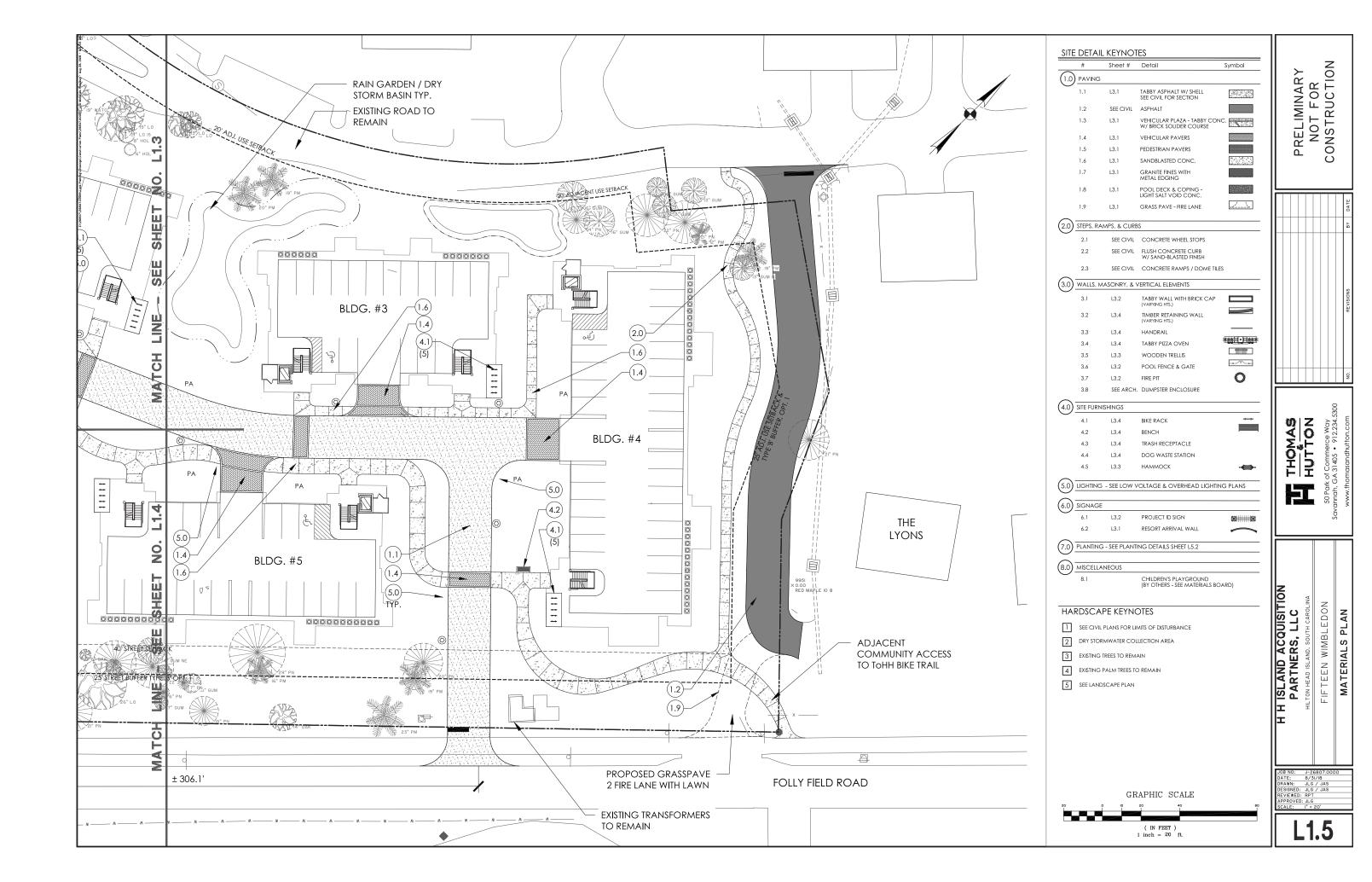


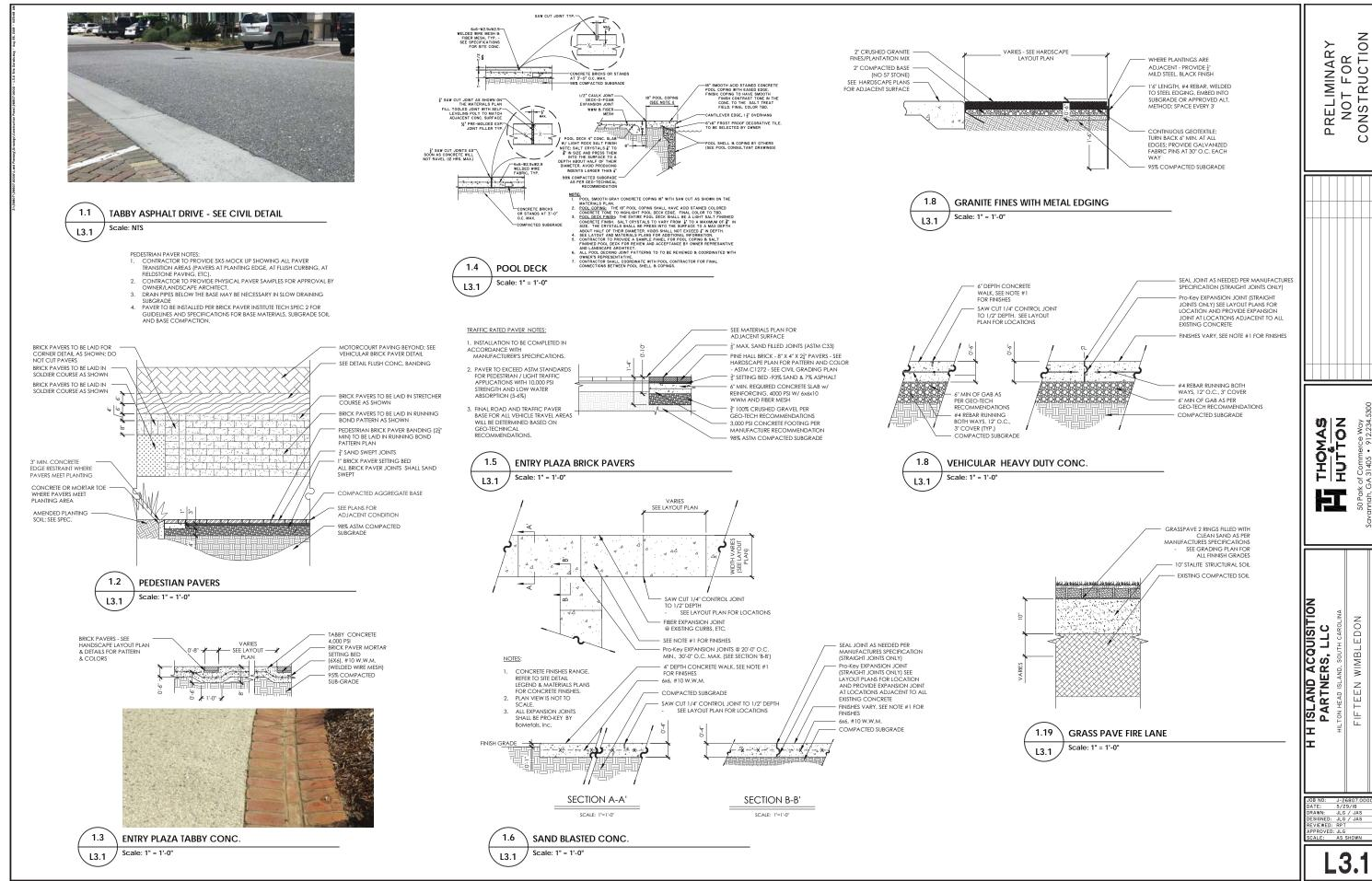






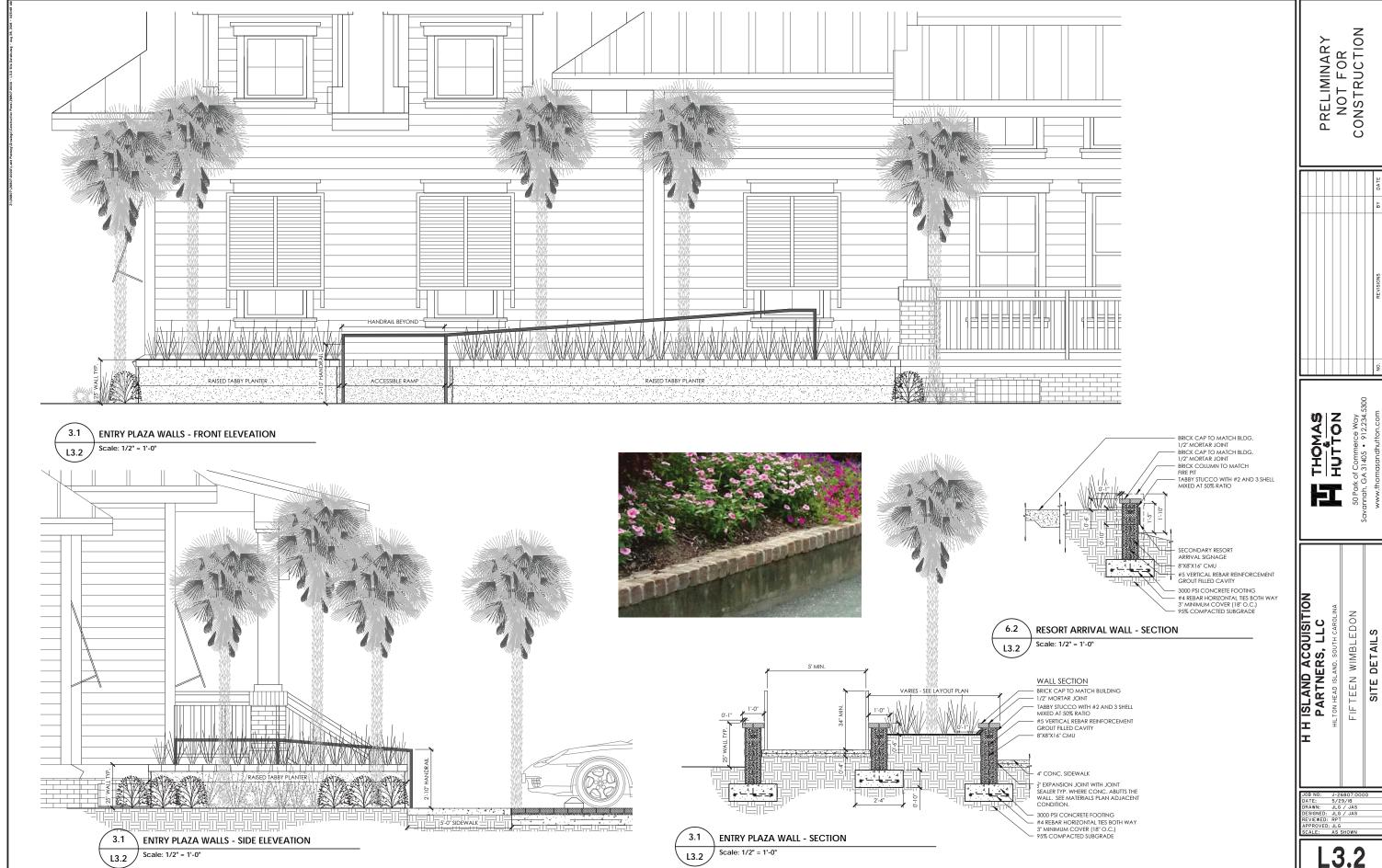





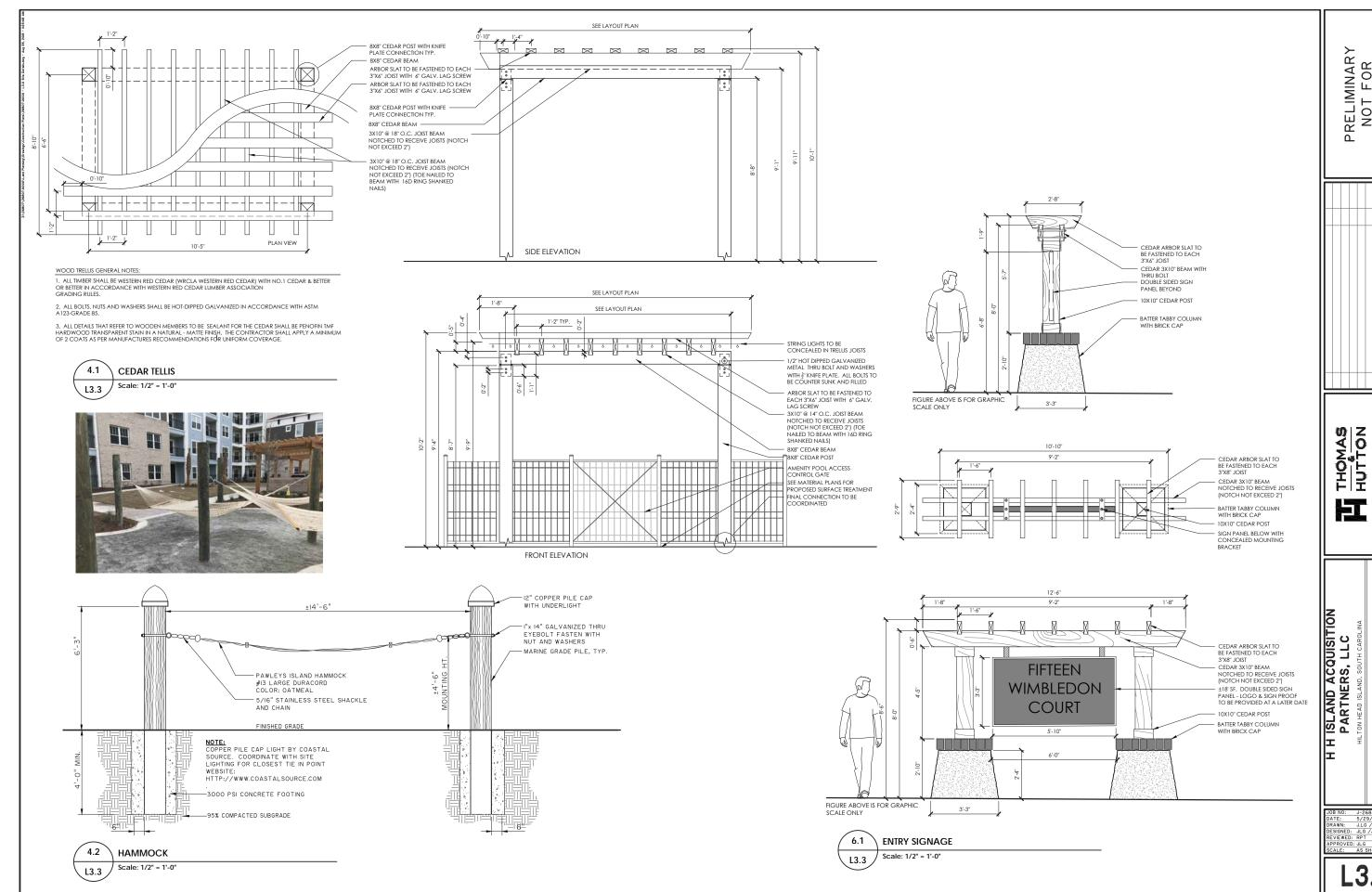


FIFTEEN WIMBLEDON


\_3.1









PRELIMINARY NOT FOR CONSTRUCTION




LTON HEAD ISLAND, SOUTH CAROLIN.
FIFTEEN WIMBLEDON

L3.3

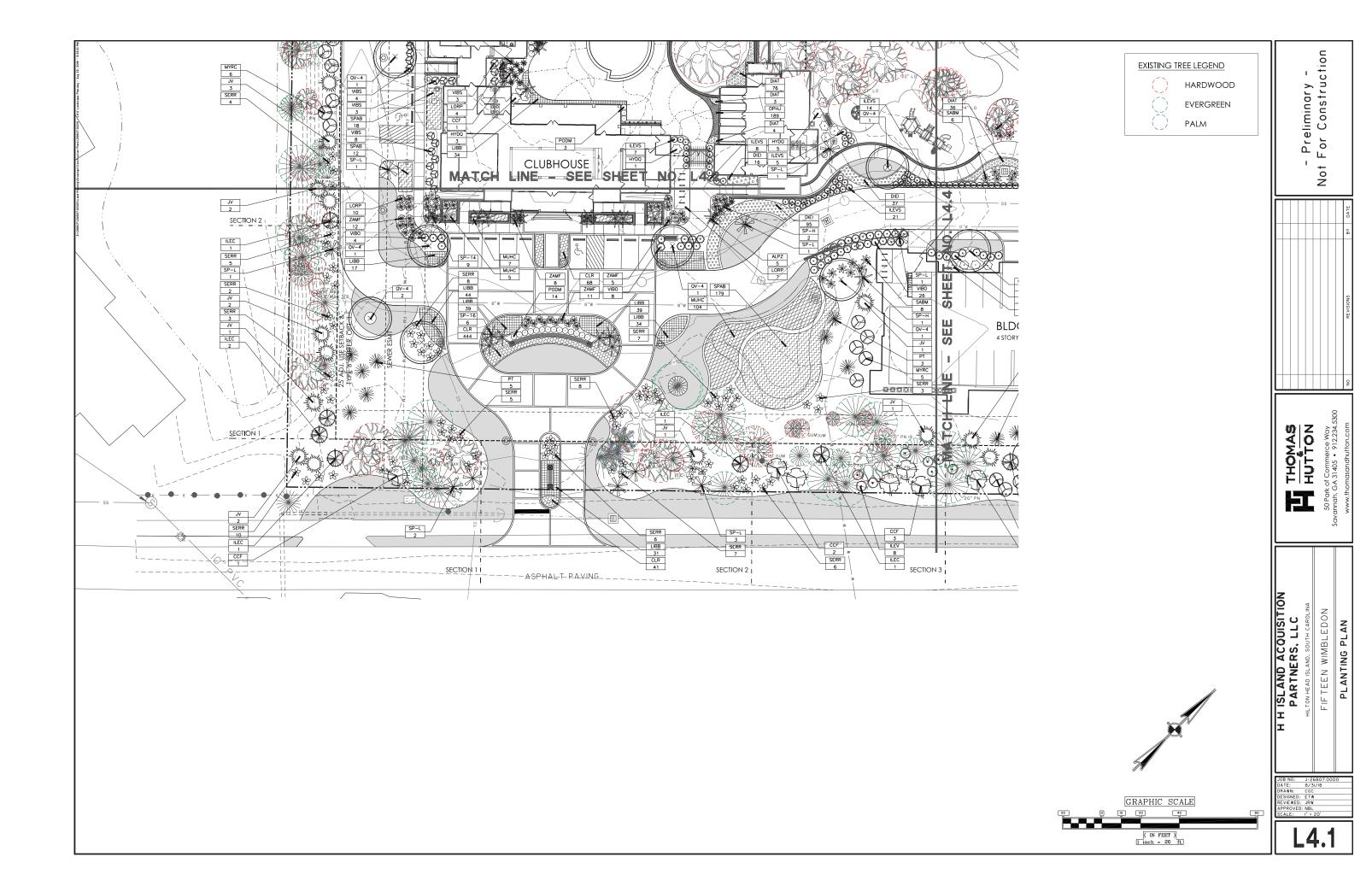




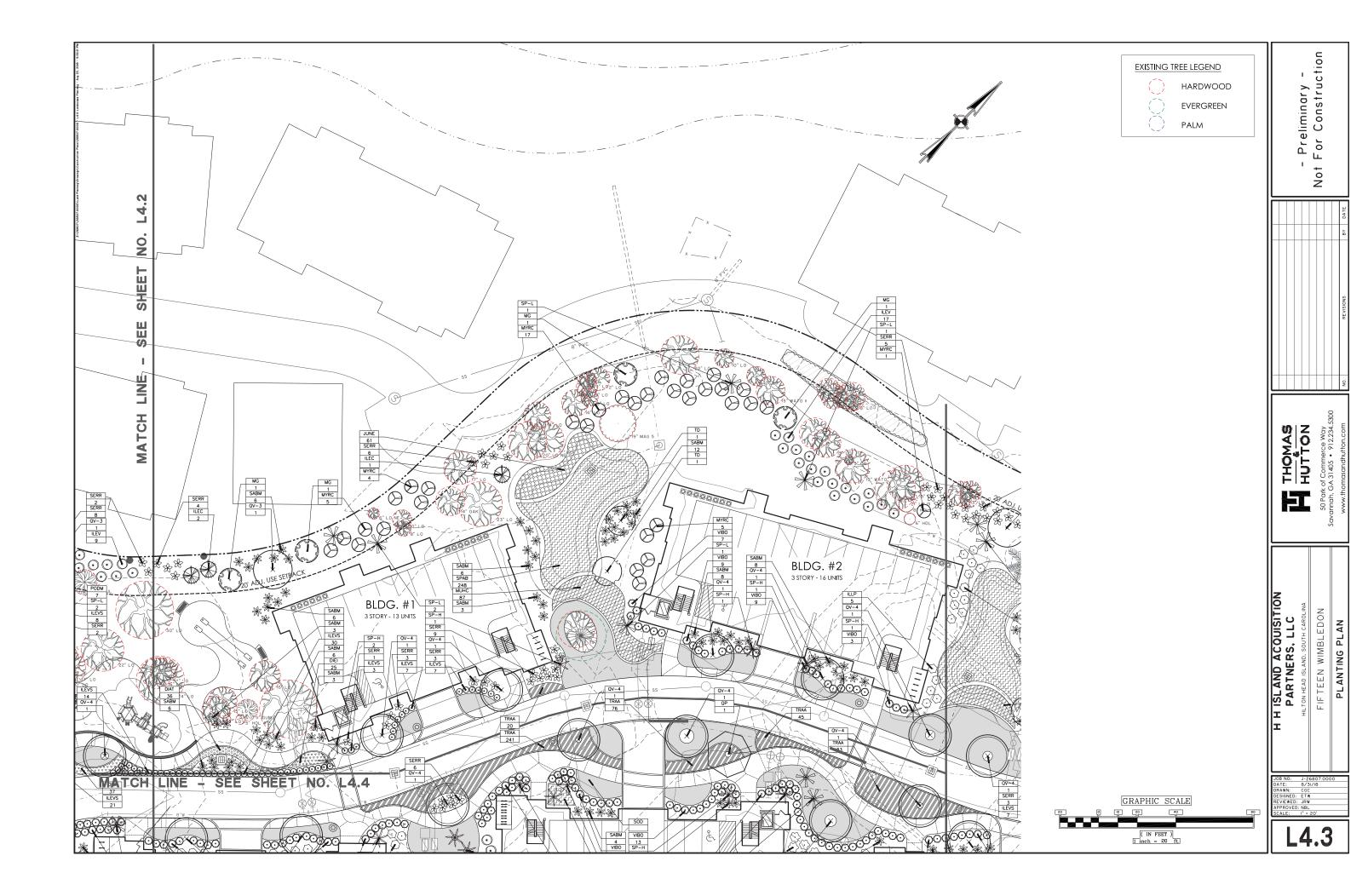


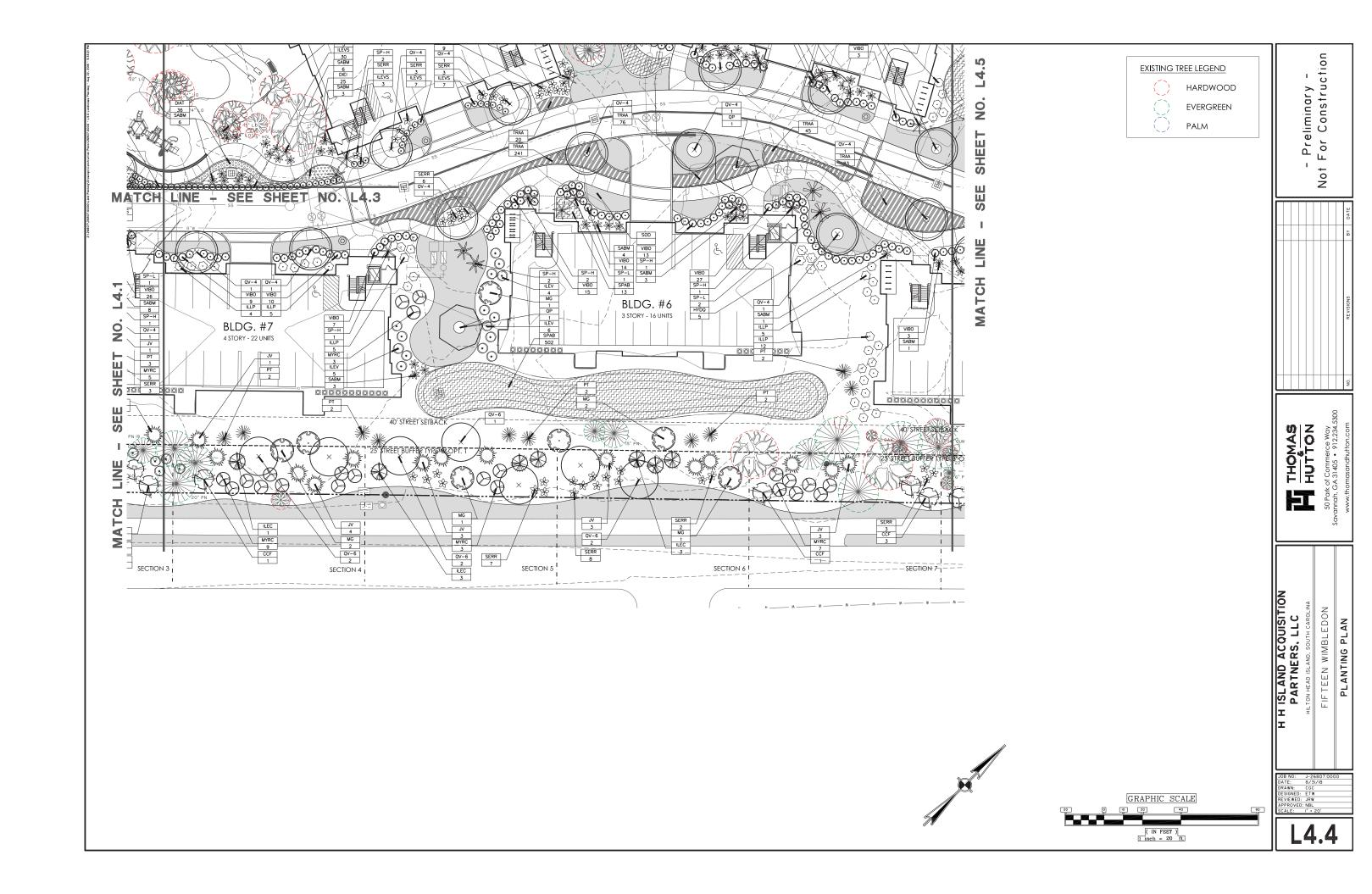
L3.5

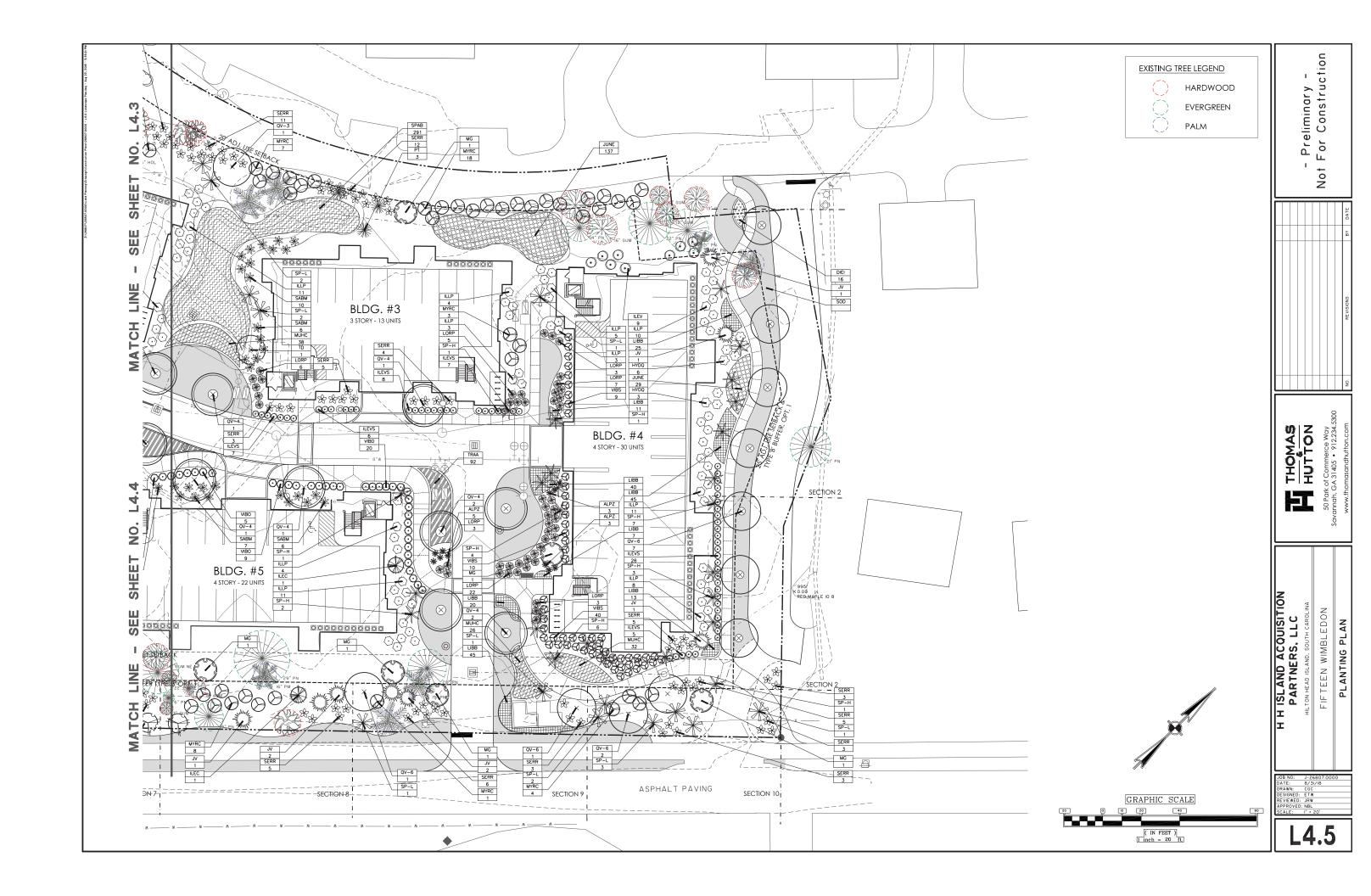












# GENERAL PLANTING / IRRIGATION NOTES:

- REQUIREMENTS FOR THE MEASUREMENTS, BRANCHING, GRADING, OUALITY, BALLING AND BURLAPPING OF PLANTS IN THE PLANT LIST SHOULD FOLLOW OR EXCEED THE STANDARDS CURRENTLY RECOMMENDED BY THE AMERICAN ASSOCIATION OF NURSERYMEN, INC. IN THE AMERICAN STANDARD FOR NURSERY STOCKS (ASNS), UNLESS OTHERWISE SPECIFIED, ANY SIZE SPECIFIED SHALL BE CONSIDERED MINIMUM. MINIMUM. FOR HEIGHT, SPREAD, CALIPER, ETC. SHALL TAKE PRECEDENT OVER A SPECIFIED CONTINUER SIZE. (I.E. IF 7 GALLON IS REQUIRED TO PROVIDE A SPECIFIED HEIGHT OR SPREAD, BUT A 3 GALLON IS SPECIFIED IN THE PLANT SCHEDULE, THEN THE 7 GALLON SHALL BE REQUIRED AND INCLUDED IN THE BASE BID AND SHALL NOT BE CONSIDERED A CHANGE ORDER.
- ALL PLANTS SHALL HAVE A WELL FORMED HEAD WITH MINIMUM CALIPER, HEIGHT AND SPREAD OF THE SIDE BRANCHES AS SHOWN ON THE PLANT LIST. TRUNKS SHALL BE UNDAMAGED AND SHAPE SHALL BE TYPICAL OF THE SPECIES.
- 3. MEASUREMENT OF CONIFER HEIGHT SHALL INCLUDE NOT MORE THAN FIFTY (50) PER CENT OF THIS YEARS' VERTICAL GROWTH (TOP CANDLE)
- 4. THE LANDSCAPE CONTRACTOR IS HEREBY NOTIFIED OF THE EXISTENCE OF UNDERGROUND UTILITIES WITHIN THE LIMITS OF THE PROJECT AREA. THE CONTRACTOR SHOULD VERIFY THE EXACT LOCATION OF ALL UTILITY LINES PRIOR TO COMMENCEMENT OF DIGGING OPERATIONS. CONTRACTOR RESPONSIBLE FOR LOCATING, PROTECTING, AND REPAIRING ALL DAMAGE TO BUILDINGS, UTILITIES, PAVEMENT, AND CURB B GUTTER. ANY REPAIRS SHALL BE DONE PROMPTLY AT CONTRACTOR'S
- 5. THE CONTRACTOR WILL BE RESPONSIBLE FOR STAKING AND LAYOUT OF PLANTINGS ON THIS PROJECT. THE LANDSCAPE ARCHITECT OR OWNER SHALL BE ADVISED WHEN STAKES ARE READY FOR INSPECTION ON VARIOUS PLANTING AREAS. ALL LAYOUT WORK SHALL BE INSPECTED AND APPROVED BY THE LANDSCAPE ARCHITECT AND OWNER PRIOR TO OPENING ANY PLANTING PITS.
- 6. IT IS THE RESPONSIBILITY OF THE LANDSCAPE CONTRACTOR TO VERIFY THAT EACH EXCAVATED TREE OR SHRUB PIT WILL PERCOLATE (DRAIN) PRIOR TO ADDING TOPSOIL AND INSTALLING TREES OR SHRUBS. THE CONTRACTOR SHALL FILL THE BOTTOM OF HOLES WITH SIX (6) INCHES OF WATER. THIS WATER SHOULD PERCOLATE WITHIN A TWENTY-FOUR (24) HOUR PERIOR. IF WATER POESN'T PERC, CONTRACTOR SHALL NOTIFY THE OWNER'S REP PRIOR TO INSTALLING PLANTS.
- SHOULD THE LANDSCAPE CONTRACTOR ENCOUNTER UNSATISFACTORY SURFACE OR SUBSURFACE DRAINAGE CONDITIONS, SOIL DEPTH, LATENT SOILS, HARD PANS, STEAD OR OTHER UTILITY INES OR OTHER CONDITIONS THAT WILL JEOPARDIZE THE HEALTH AND VIGOR OF THE PLANTS, HE MUST ADVISE THE LANDSCAPE ARCHITECT IN WRITING OF THE CONDITIONS THAT WILL JEOPARDIZE THE HEALTH AND VIGOR OF THE PLANTS, HE MUST ADVISE THE LANDSCAPE ARCHITECT IN WRITING OF THE CONDITIONS PRIOR TO NOT ALLING THE PLANTS THAT THE PLANTING AREAS ARE SUITABLE FOR PROPER GROWTH AND DEVELOPMENT OF THE PLANTS TO BE INSTALLED.
- 8. THE LANDSCAPE CONTRACTOR SHALL BE RESPONSIBLE FOR CLEANING UP THE SITE AT THE COMPLETION OF THE PROJECT AND SHALL MAINTAIN THE SITE IN A REASONABLY NEAT AND CLEAN STATE THROUGHOUT THE INSTALLATION PROCESS. STREETS AND PAVED AREAS SHALL BE CLEANED REGULARLY TO REMOVE CONSTRUCTION MATERIALS AND OTHER DEBRIS RESULTING FROM WORK OF THE PROJECT.
- 9. REPLACEMENTS OF DEAD OR UNSATISFACTORY MATERIAL SHALL BE MADE AS SPECIFIED IN THE PLANT LIST. THE OWNER OR LANDSCAPE ARCHITECT SHALL INSPECT REPLACED PLANTS WHEN ALL REPLACEMENTS HAVE BEEN MADE. REPLACEMENTS ARE TO BE ALIVE AND IN A HEALTHY CONDITION WHEN THE REPLACEMENTS ARE COMPLETE. REPLACEMENTS ARE NOT SUBJECT TO AN ADDITIONAL GUARANTEE, BUT THE LANDSCAPE CONTRACTOR SHALL CONSULT WITH THE LANDSCAPE ARCHITECT ON REASON FOR PLANT DECLINE/DEATH AND HOW TO AVOID FUTURE INSTANCES.
- IO. SHOULD THE CONTRACTOR NOT MAKE REPLACEMENTS IN A SATISFACTORY AND TIMELY FASHION IN ACCORD WITH THE PLANTING NOTES, THE OWNER, AFTER PROPER NOTIFICATION TO THE CONTRACTOR MAY UTILIZE THE FUNDS OF THE RETAINAGE TO HAVE THE REPLACEMENTS MADE IN ACCORDANCE WITH THE SPECIFICATIONS BY ANOTHER CONTRACTOR.
- NO EXCAVATION OR PLANTING PIT SHALL BE LEFT UNATTENDED OVERNIGHT.
- PLANT MATERIAL QUANTITIES PROVIDED IN THE PLANT LIST ARE FOR REFERENCE ONLY AND THE CONTRACTOR IS RESPONSIBLE FOR THE ACTUAL PLANT MATERIAL COUNTS. DISCREPANCIES BETWEEN QUANTITIES SHOWN ON THE PLANTING PLAN AND THOSE IN THE PLANT LIST SHALL BE BROUGHT TO THE ATTENTION OF THE LANDSCAPE ARCHITECT IS NOT POSSIBLE, THEN QUANTITIES SHOWN ON THE PLANTING PLAN SHALL TAKE PRECEDENCE.
- 13. REMOVE BURLAP/STRAPPING AND WIRE BASKET FROM TOP 1/2 OF ROOT BALL ON TREES.
- 14. REMOVE PAPER, PLASTIC OR METAL AROUND ROOT BALLS OF SHRUBS.
- 15. DO NOT WRAP TREES.

Container Size/Amount

- 16. WATER ALL PLANT MATERIAL IMMEDIATELY AFTER PLANTING.
- 17. TREE GUYING MATERIAL SHALL BE 'ARBOR-TIE' OR EQUIVALENT.
- 18. ALL PLANT BEDS TO BE MULCHED WITH 3" DEPTH OF PINE STRAW MULCH TO MATCH THE PREVIOUS PHASES, DYED MULCHES WILL NOT BE ACCEPTED.
- 19. ALL AREAS OF PLANTING, INCLUDING AREAS OF GRASS SEEDING AND SOD, SHALL BE GRADED TO PROVIDE POSITIVE DRAINAGE AND SHALL BE PROVIDED APPROPRIATE SOIL FOR THE PROPOSED PLANTINGS. THE LANDSCAPE CONTRACTOR SHALL ADJUST PH AND / OR SOIL FERTILITY BY UNIFORMLY INCORPORATING REQUIRED SOIL CONDITIONING MATERIALS AT THE RATE AND DEPTH DETERMINED BY THE ANALYSIS OF THE SOIL TEST (AS REQUIRED IN 3.02 AND 3.13 OF THE LANDSCAPING SPECIFICATIONS). EACH SOIL TEST SHALL BE SPECIFIC TO THE PROPOSED PLANT MATERIAL TO BE INSTALLED IN A GIVEN AREA.
- 20. ALL EXISTING VEGETATION WITHIN AREAS TO BE PLANTED / SODDED / SEEDED SHALL BE REMOVED PRIOR TO PLANTING / SODDING / SEEDING. ALL AREAS NDICATED TO BE GRASS SEED SHALL BE SEEDED PER GRASSING SPECIFICATIONS FOR PERMANENT STABILIZATION
- 21. CONTRACTOR TO SUPPLY AUTOMATIC IRRIGATION SYSTEMS, COMPLETE AND INSTALLED, SYSTEM TO INCLUDE ALL VALVES, PIPES, HEADS, FITTINGS, RAIN SENSOR, AND CLOCK AND TO PROVIDE IOX COVERAGE OF ALL NEW SODDED AND IMPROVED EXISTING GRASS AREAS, TREES, SHRUBS AND PLANTING BEDS. CORDINATE IRRIGATION WITH OWNER'S REPRESENTATIVE. (CONTRACTOR SHALL PROVIDE SHOP DRAWINGS OF PROPOSED IRRIGATION SYSTEM FOR OWNER ACCEPTANCE)
- 22. CONTRACTOR SHALL OBTAIN ALL NECESSARY PERMITS FOR AUTOMATIC IRRIGATION SYSTEMS. CONTRACTOR SHALL PROVIDE ELECTRIC METER AND SERVICE IN ACCORDANCE WITH STATE AND LOCAL CODES FOR IRRIGATION SYSTEM. LOCATION OF METERS AND CONTROL PANELS FOR IRRIGATION SHALL BE APPROVED BY OWNER'S REP. PRIOR TO INSTALLATION.
- 23. ALL TREES SHALL BE INSTALLED PER THE REQUIREMENTS OF THE TOWN OF HILTON HEAD ISLAND AND ALL APPLICABLE ORDINANCES.
- 24. ALL PLANT BEDS TO RECEIVE WEED INHIBITOR OF PREEN OR ACCEPTED ALTERNATE.
- 25. FOR SUMMERTIME PLANTINGS, CONTRACTOR TO USE EITHER CONTAINERIZED OR PRE-DUG B & B PLANT MATERIAL.

Caliper Size/Amount

26. AS AN ADD ALTERNATE BID, THE CONTRACTOR SHALL PROVIDE "SOIL MOIST TRANSPLANT" (OR ACCEPTED EQUIVALENT) AT THE APPLICATION RATES SHOWN BELOW FOR ALL NEWLY INSTALLED PLANTINGS.

1 Gallon/.75 oz.	1"/3.0 oz.
2 Gallon/1.5 oz.	2" /6.0 oz.
3 Gallon/1.5 oz.	3" /9.0 oz.
5 Gallon/2.0 oz.	4" /12.0 oz.
7 Gallon/3.0 oz.	5"/15.0 oz
10 Gallon/3.0 oz.	6"/18.0 oz
15 Gallon/5.0 oz.	7" /21.0 oz
20 Gallon/7.0 oz.	8" /24.0 oz
Plant Height/Amount	Box Size/Amount
Plant Height/Amount 2'/1.5 oz.	Box Size/Amount 16"/5.0 oz.
2'/1.5 oz.	16"/5.0 oz.
2'/1.5 oz. 3'/2.0 oz.	16"/5.0 oz. 20"/6.0 oz.
2'/1.5 oz. 3'/2.0 oz. 4'/3.0 oz.	16"/5.Ó oz. 20"/6.O oz. 24"/9.O oz.
2'/1.5 oz. 3'/2.0 oz. 4'/3.0 oz. 5'/4.0 oz.	16"/5.Ó oz. 20"/6.0 oz. 24"/9.0 oz. 30"/12.0 oz.
2'/1.5 oz. 3'/2.0 oz. 4'/3.0 oz. 5'/4.0 oz. 6'/5.0 oz.	16°/5.0 oz. 20°/6.0 oz. 24°/9.0 oz. 30°/12.0 oz. 36°/18.0 oz



THIS PLAN WAS PREPARED WITHOUT A DETAILED TREE OR AS-BUILT SURVEY. ALL GRADES AND SITE CONDITIONS SHOULD BE VERIFIED AND THE CONTRACTOR SHALL INFORM THE LANDSCAPE ARCHITECT OR CLIENT'S REPRESENTATIVE OF ANY DISCREPANCIES.

# PLANT SCHEDULE

INCL						
QNTY	ABBRV	SCIENTIFIC NAME	COMMON NAME	PLANTING SIZE	SPACING	MISCELLANEOUS / REMARKS
14	CCF	Cercis canadensis 'Forest Pansy'	'Forest Pansy' Redbud	B & B OR CONT. ; 2" CAL., 8" HT. MIN.	AS SHOWN	Specimen, single trunk
25	ILEC	llex Cassine	Dohoon Holly	B B B OR CONT.; 2" CAL.; 6'-8' HT. MIN.	AS SHOWN	Full to ground
41	JV	Juniperus virginiana 'Brodie'	Brodie Eastern Red Cedar	B & B OR CONT. ; 3" CAL. ; 10' HT. MIN.	AS SHOWN	Full to ground
24	MG	Magnolia grandiflora 'Teddy Bear'	'Teddy Bear' Southern Magnolia			Specimen, Full to Ground
21	PT	Pinus toedo	Loblolly Pine			Full & Vigorous
2	QP	Quercus phellos	Willow Oak	B B B OR CONT. ; 4" CAL., 12' - 14' HT.	AS SHOWN	Specimen, 8' Clear Trunk
18	QV-6	Quercus virginiana	Live Oak	B B B OR CONT. ; 6" CAL., 18' - 20' HT. MIN.	AS SHOWN	Specimens
3	QV-3	Quercus virginiana	Live Oak	B & B OR CONT. ; 3" CAL., 10' - 12' HT.	AS SHOWN	Specimen
27	QV-4	Quercus virginiana 'Cathedral'	'Cathedral' Live Oak	B B B OR CONT. ; 4" CAL., 12" - 14" HT.	AS SHOWN	Specimen, 8' Clear Trunk
3	TD	Taxodium distictum 'Shawnee Brave'	Bald Cypress	B & B OR CONT. : 4" CAL., 12" - 14" HT.	AS SHOWN	Specimen

## PALMS

QNTY	ABBRV	SCIENTIFIC NAME	COMMON NAME	PLANTING SIZE	SPACING	MISCELLANEOUS / REMARKS
1	PS	Phoenix sylvesris	Silver Date Palm	BR : 14' HT.	AS SHOWN	Smooth, Diamond-Cut Trunk, Full Head
45	SP-H	Sabal palmetto	Sabal Palm	BR : 14'-18' HT.	AS SHOWN	VARY HTS
13	SP-16	Sabal palmetto	Sabal Palm	BR : 16' HT.	AS SHOWN	MATCHING HTS.
9	SP-14	Sabal palmetto	Sabal Palm	BR : 14' HT.	AS SHOWN	MATCHING HTS.
39	SP-L	Sabal palmetto	Sabal Palm	BR : 8' - 12' HT.	AS SHOWN	VARY HTS

## SHPLIRS

QNTY	ABBRV	SCIENTIFIC NAME	COMMON NAME	PLANTING SIZE	SPACING	MISCELLANEOUS / REMARKS
30	ALPZ	Alpinia zerumbet 'Variegata'	Variegated Shell Ginger	CONT.; I8" X I8"	AS SHOWN	Full;
23	HYDQ	Hydrangea quercifolia	Oakleaf Hydrangea	CONT. ; 24" X 24"	AS SHOWN	Full;
74	ILEV	llex vomitoria 'Pride of Houston'	Upright Yaupon Holly	CONT.; 36" HT. MIN.	AS SHOWN	Full
178	ILEVS	llex vomitorio 'Stokes'	Dwarf Yaupon Holly	CONT.; 18" ht. min.	3'	Form Low Hedge
106	ILLP	Illicium parviflorum	Yellow Anise			Full & Vigorous
73	LORP	Loropetalum chinense 'Purple Diamond'	'Purple Diamond' Loropetalum	CONT. ; 24" X 24"	AS SHOWN	Full & Vigorous
126	MYRC	Myrica cerifera	Wax Myrtle	CONT. ; 36" HT.	AS SHOWN	Full to Ground
82	PODM	Podocarpus macrophyllus 'Pringles'	Dwarf Podocarpus	CONT. 24" X 24"	3.	Form Continuous Hedge
130	SABM	Sabal minor	Dwarf Palmetto	CONT.; I8" X I8"	AS SHOWN	Full;
236	SERR	Sereno repens	Saw Palmetto	CONT. ; 24" X 24"	AS SHOWN	
198	VIBO	Viburnum obovatum 'Mrs. Shillers'	Dwarf Viburnum	CONT. 24" X 24"	AS SHOWN	Full & Vigorous
89	VIBS	Viburnum suspensum	Sandanqua Viburnum	CONT.; 24" X 24"	AS SHOWN	Full;
36	ZAMF	Zamia floridana	Coontie Palm	CONT.: 18" X 18"	AS SHOWN	Full;

## ORNAMENTAL GRASSES AND GROUNDCOVERS

QNTY	ABBRV	SCIENTIFIC NAME	COMMON NAME	PLANTING SIZE	SPACING	MISCELLANEOUS / REMARKS	
50	AGAP	Agapanthus x 'White Storm'	Agapanthus	I GAL. IO" HT.	5,	Full & Vigorous	
161	DIAT	Dianella tasmanica 'Variegata'	Variegated Flax Lily	I GAL. IO" HT.	5,	Full & Vigorous	
189	DIEI	Dietes iridioides	African Iris	I GAL. I2" HT. MIN.	5,	Full	
227	JUNE	Juncus effusus	Soft Rush	PLUGS 4" HT.	3'	Plant to Form Continuous Mass, 50-Cell Tray	
444	LIBB	Liriope muscari 'Big Blue'	Big Blue Liriope	I GAL. 8" HT. MIN.	5,	Full	
299	MUHC	Muhlenbergia capillaris	Pink Muhly Grass	I GAL. IO" HT.	3'	Full	
219	ОРНЈ	Ophiopogon japonicus	Mondo Grass	4" POTS	12"	Planted to form continuous mass	
624	CLR	Seasonal Color	COLOR	TBD.	12"	Final Selection T.B.D., S.F. SHOWN	
1263	SPAB	Spartina bakeri	Sand Cordgrass	PLUGS 12" HT.	3'	Planted to Form Continuous Mass, 50-Cell Tray	
657	TRAA	Trachelospermum asiaticum	Asiatic Jasmine	4" PLUGS 8" SPREAD	2'	3-5 Runners, Splay runners to allow area to fill in	
±34,0000 S.F.	SOD	Zoysia japonica 'Zeon'	Zeon Zoysia			Dense roots	

# TREES TO BE REMOVED \* REFER TO DETAILED CHARTS FOR MORE INFORMATION PURSUANT TO SEC 16-6-104.1 OF LIM

CATEGORY	# OF TREES	TOTAL INCHES
CATEGORY 1:	48	600"
CATEGORY 2:	26	238"
CATEGORY 3:	69	1,253"
CATEGORY 4"	3	22"

# TREES REPLACEMENT SUMMARY (1 PER 10" REMOVED FOR EACH CATEGORY)

CATEGORY	TREES REQUESTED BY TOWN	TREES PROPOSED	MITIGATION "	SURPLUS (IF ANY)
CATEGORY 1:	60 - 2" TREES (120")	18(6") + 53(4") + 3(3")	= 329"	209" SURPLUS
CATEGORY 2:	24 - 2" TREES (48")	209" SURPLUS	= 209"	161" SURPLUS
CATEGORY 3:	125 - 1" TREES (125")	106(4") + 161" SURPLUS	= 585"	460" SURPLUS
CATEGORY 4:	2 - 1" TREES (2")	460" SURPLUS	= 460"	458" SURPLUS

# **BUFFER SUMMARY**

Section 3 (100') B Option 1

Section 4 (100')\* B Option 1

# Folly Field Rd - Minor Arterial Buffer

Buffer Section	<u>Buffer Type</u>	Overstory Required	Overstory Provided	Understory Required	<u>Understory</u> <u>Provided</u>	Shrub Required	Shrub Provided
Section 1 (100')	B Option 1	3	(7 Exisiting)	6	6	10	10
Section 2 (100')*	B Option 1	3	(7 Existing)	6	6 (1 Existing)	10	10
Section 3 (100')	B Option 1	3	(8 Existing)	6	6	10	10
Section 4 (100')	B Option 1	3	6(3 Existing)	6	6	10	10
Section 5 (100')	B Option 1	3	3	6	6	10	10
Section 6 (100')	B Option 1	3	3	6	6	10	10
Section 7 (100')	B Option 1	3	(4 Existing)	6	6	10	10
Section 8 (100')	B Option 1	3	(5 Existing)	6	6	10	13
Section 9 (100')**	B Option 1	3	3	6	6 (2 Existing)	10	10
Section 10 (100')	B Option 1	3	3	6	6	10	10

\* 140' is total length of Section 2 - Proposed Entry Drive Aisle is 40' \*\* 122' is total length of Section 9 - Proposed Access Drive is 22'

### Western Adjacent Use Buffer Overstory Overstory Understory Understory **Buffer Section** Buffer Type Required Provided Required Provided Section 1 (100') B Option 1 (13 Exisiting) 6 Section 2 (100') B Option 1 3 (12 Existing) 6

3 (20 Existing)

3

# \* 152' is total length of Section 4 - Buffer regs cannot be achieved due to existing access drive & pond bank over ±52' stern Adjacent Use Buffer\*

6

6

(9 Existing)

Shrub

Required

10

10

10

10

6

6

Shrub

Provided

10

10

10

10

Lustern Majacen	it ost built						
Buffer Section	Buffer Type	Overstory Required	Overstory Provided	<u>Understory</u> Required	<u>Understory</u> <u>Provided</u>	Shrub Required	Shrub Provided
Section 1 (100')	B Option 1	3	3	6	6	10	30
Section 2 (150')	B Option 1	5	5 (1 Existing)	9	9 (1 Existing)	15	34
* The Existing Acc	ess / Firelane is	a nonconforn	nity, required b	uffer planting	is being propos	sed	

between the proposed building and edge of pavement

eliminary – Construction <del>o</del> ٥ Δ ш Z

I		II	l
L			
L			
ON	REVISIONS	В	DATE

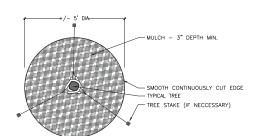
THOMAS HUTTON 

OUISITI . LLC WIMBL ග් ပ် ကံ ISLAND AC ဟ EEN.

P

I

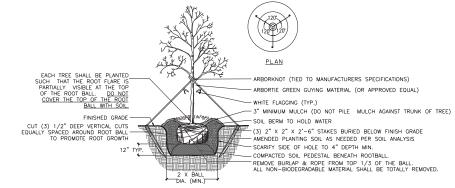




1) SEE LANDSCAPE NOTES FOR THE TYPE OF MULCH MATERIAL TO USE.

2) APPLY MULCH IN A +/- 5' DIAMETER WHERE PROPOSED TREE PLANTINGS OCCUR IN SOD OR SEEDED AREA.

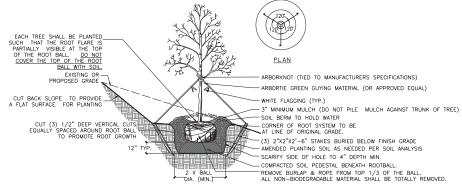




1) SEE LANDSCAPE NOTES FOR THE TYPE OF MULCH MATERIAL TO USE.

1) SEE LANDSCAPE NOTES FOR THE TYPE OF MULCH MATERIAL TO USE.
2) ONLY GUT TREES WHEN SITE CONDITIONS REQUIRE IT.
3) PLANT ROOT BALL FLUSH WITH FINISHED GRADE UNLESS AREA HAS POOR DRAINAGE, IN WHICH CASE PLANT ROOTBALL 2" ABOVE GRADE.
4) REMOVE ALL BRANCHES THAT ARE DAMAGED, RUBBING, OR CROSSING OTHER BRANCHES.
5) NEVER CUT A CENTRAL LEADER.
6) FINAL TREE STANION AND PLACE ATTO BE APPROVED BY OWNER'S REP.
7) CONTRACTOR SHALL ASSURE PERCOLATION OF ALL PLANTING PITS PRIOR TO INSTALLATION.

TREE PLANTING



OTES:

1) SEE LANDSCAPE NOTES FOR THE TYPE OF MULCH MATERIAL TO USE.

2) ONLY GUY TREES WHEN SITE CONDITIONS REQUIRE IT.

3) PLANT ROOT BALL FLUSH WITH FINISHED GRADE UNLESS AREA HAS POOR DRAINAGE, IN WHICH CASE PLANT ROOTBALL 2" ABOVE GRADE.

4) REMOVE ALL BRANCHES THAT ARE DAMAGED, RUBBING, OR CROSSING OTHER BRANCHES.

5) NEVER CUT A CENTRAL LEADER.

6) FINAL TREE STAKING AND PLACEMENT TO BE APPROVED BY OWNER'S REP.

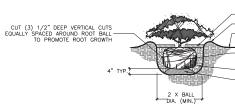
7) CONTRACTOR SHALL ASSURE PERCOLATION OF ALL PLANTING PITS PRIOR TO INSTALLATION.

TREE PLANTING ON A SLOPE

----SPECIFIED O.C. SPACING 1/2 OF SPECIFIED O.C. SPACING -ATYPICAL SPACING IN CURVILINEAR PLANT BEDS, OUTSIDE ROW TO FOLLOW CURVE AS SHOWN ON PLAN SPECIFIED O.C. SPACING

NOTES:
1) EXCAVATE ENTIRE BED SPECIFIED FOR GROUNDCOVER PLANTING
TO A DEPTH OF 12".

PLANT SPACING DETAIL



- 3" MINIMUM MULCH (DO NOT PILE MULCH AGAINST BASE OF SHRUB) SOIL BERM TO HOLD WATER

FINISHED GRADE

REMOVE BURLAP & ROPE FROM TOP 1/3 OF THE BALL.
ALL NON-BIODEGRADABLE MATERIAL SHALL BE TOTALLY REMOVED. AMENDED PLANTING SOIL AS NEEDED PER SOIL ANALYSIS - COMPACTED SOIL PEDESTAL BENEATH ROOTBALL.

NOTES:

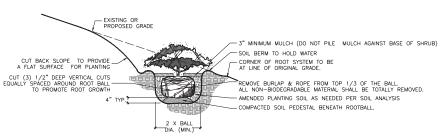
1) SEE LANDSCAPE NOTES FOR THE TYPE OF MULCH MATERIAL TO USE.

2) WHEN GROUNDCOVER AND SHRUBS ARE USED IN MASSES, DO NOT FORM SOIL BERMS ON INDIVIDUAL PLANTS AND ENTIRE PLANTING BED SHALL BE EXCAVATED TO RECEIVE PLANTING SOIL AND PLANT MATERIAL.

3) PLANT ROOT BALL FLUSH WITH FINISHED GRADE UNLESS AREA HAS POOR DRAINAGE, IN WHICH CASE PLANT ROOTBALL 2" ABOVE GRADE. COORDINATE WITH OWNER'S REP. PRIOR TO SETTING ROOTBALL ELEVATIONS.

4) CONTRACTOR SHALL ASSURE PERCOLATION OF ALL PLANTING PITS PRIOR TO INSTALLATION.

SHRUB PLANTING



NOTES:

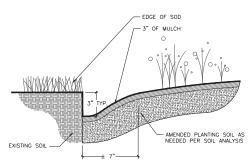
1) SEE LANDSCAPE NOTES FOR THE TYPE OF MULCH MATERIAL TO USE.

2) WHEN GROUNDCOVER AND SHRUBS ARE USED IN MASSES, DO NOT FORM SOIL BERMS ON INDIVIDUAL PLANTS AND ENTIRE PLANTING BED SHALL BE EXCAVATED TO RECEIVE PLANTING SOIL AND PLANT MATERIAL.

3) PLANT ROOT BALL FLUSH WITH FINISHED GRADE UNLESS AREA HAS POOR DRAIMAGE, IN WHICH CASE PLANT ROOTBALL 2" ABOVE GRADE. COORDINATE WITH OWNER'S REP. PRIOR TO SETTING ROOTBALL LEVATIONS.

4) CONTRACTOR SHALL ASSURE PERCOLATION OF ALL PLANTING PITS PRIOR TO INSTALLATION.

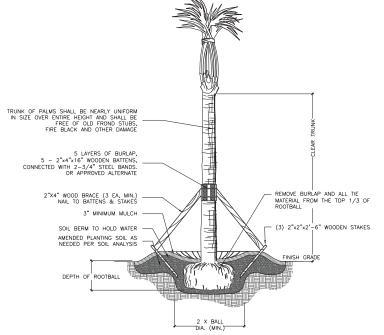
SHRUB PLANTING ON A SLOPE



NOTES:

1) TRENCH EDGE TO BE LOCATED BETWEEN PLANTING BEDS AND ALL LAWN AREAS.

SOD TO PLANT BED EDGE



NOTES:

1) SEE LANDSCAPE NOTES FOR THE TYPE OF MULCH MATERIAL TO USE.
2) PLANT ROOT BALL FLUSH WITH FINISHED CRADE UNLESS AREA HAS POOR DRAINAGE, IN WHICH CASE PLANT ROOTBALL 2" ABOVE GRADE.
3) SABAL PALMETTOS SHALL BE DEFOLATED, PROTECT CABBAGE HEAD FROM DAMAGE.
ALL OTHER PALM SPECIES MUST HAVE FRONDS TIED W/BIODEGRADABLE STRAP OR TWINE.
4) FINAL TREE STANING AND PLACEMENT TO BE APPROVED BY OWNETS'S REP.
5) CONTRACTOR SHALL ASSURE PERCOLATION OF ALL PLANTING PITS PRIOR TO INSTALLATION.

PALM TREE PLANTING

reliminary – r Construction For P Not

THOMAS HUTTON 

CQUISITION S. LLC WIMBLEDON DE ISLAND AC TEEN . 4

ᄪ

IT.

Schedule									
Symbol	Label		Catalog Number	Description	Lamp	Number Lamps	Lumens Per Lamp	Light Loss Factor	Wattage
•	А	21	30K R2	LS BELL 17XT GCF LED, 1 MODULE, 63 LED'S 350mA 3000K, TYPE 2 OPTIC MOUNTED ON A 12 FT WOODEN POLE WITH DECORATIVE ARM	LED	1	6038	0.92	74.1



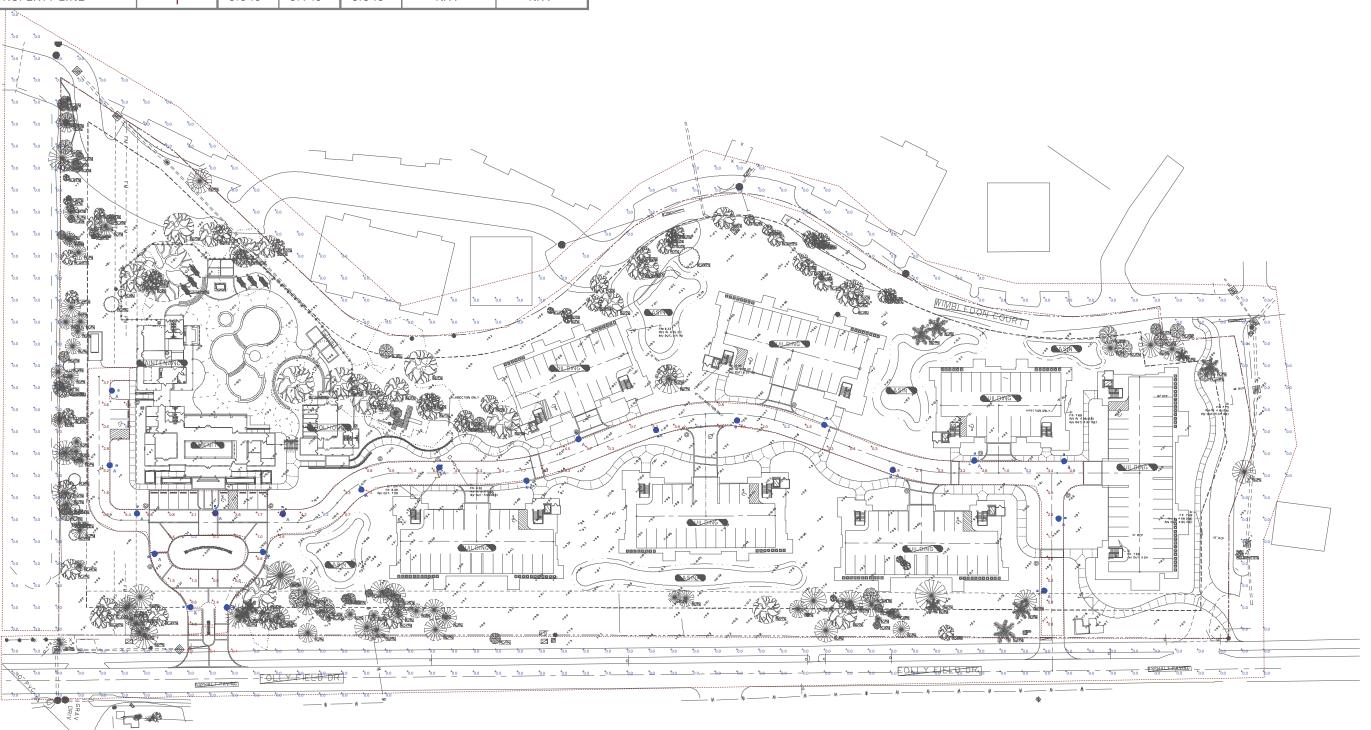




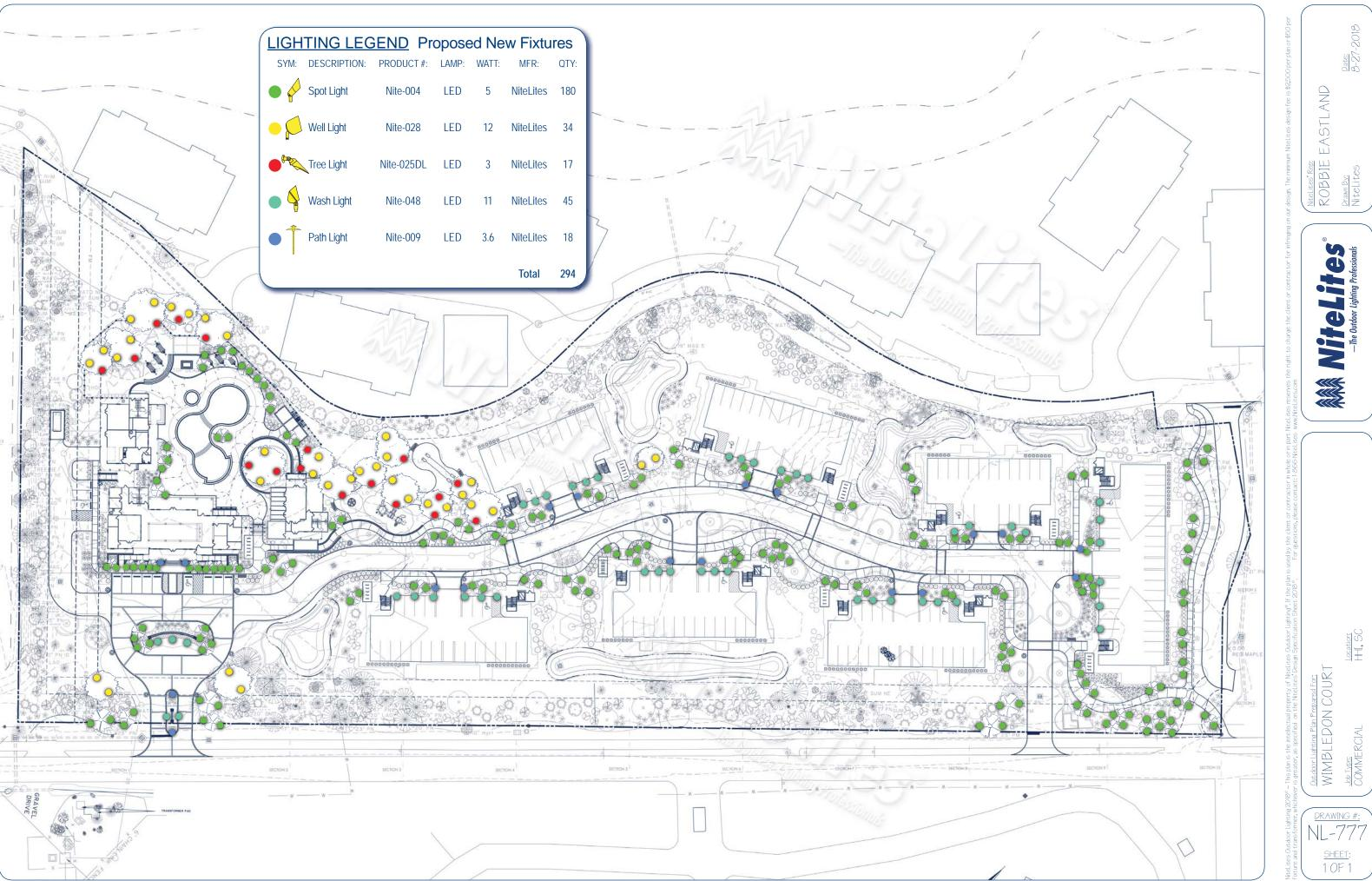
LIGHTSOURCE

Statistics						
Description	Symbol	Avg	Max	Min	Max/Min	Avg/Min
PARKING	+	2.5 fc	7.4 fc	0.2 fc	37.0:1	12.5:1
PROPERTY LINE	+	0.0 fc	0.1 fc	0.0 fc	N/A	N/A

- 1. FOOTCANDLE VALUES ARE MAINTAINED.
  2. LUMINAIRE IS MOUNTED ON A 12 FT POLE WITH DECORATIVE ARM.
  3. CALCULATIONS ARE TAKEN AT 12 FT FIXTURE MOUNTING HEIGHT.
  4. LUMINAIRE IS LED AND NO LUMENS ABOVE 90 DEGREES.



Plan View Scale - 1" = 40'



# 77 Folly Field Road Town of Hilton Head, South Carolina















HH Island Acquisition Partners, LLC



77 Folly Field Road

			工
8/28/2018		Drawn By PDS	
		Checked By PDS	
8/28		08/28/2018	
0	#	Issue History	Date
ubmission			
lbm			
) Su			
tior			
pplicatio	늗	Project Numbe	
Арк		17601	r
RB		Sheet 1	
		/ <del>\</del> - I	







13 Unit Building- Front Character Elevation

SCALE: NTS



Resort Community
Town of Hilton Head, South Carolina
HH Island Acquisition Partners, LLC 77 Folly Field Road

8/28/2018	Drawn By PDS	
	Checked By PDS	
8/28	08/28/2018	
on C	# Issue History	Dat
ubmission		
ubr		
on S		
pplication		
i <u>e</u>	Project Number	
Ар	17601	
RB	Sheet A 2	
	A-Z	



13 Unit Building- Right Character Elevation SCALE: NTS



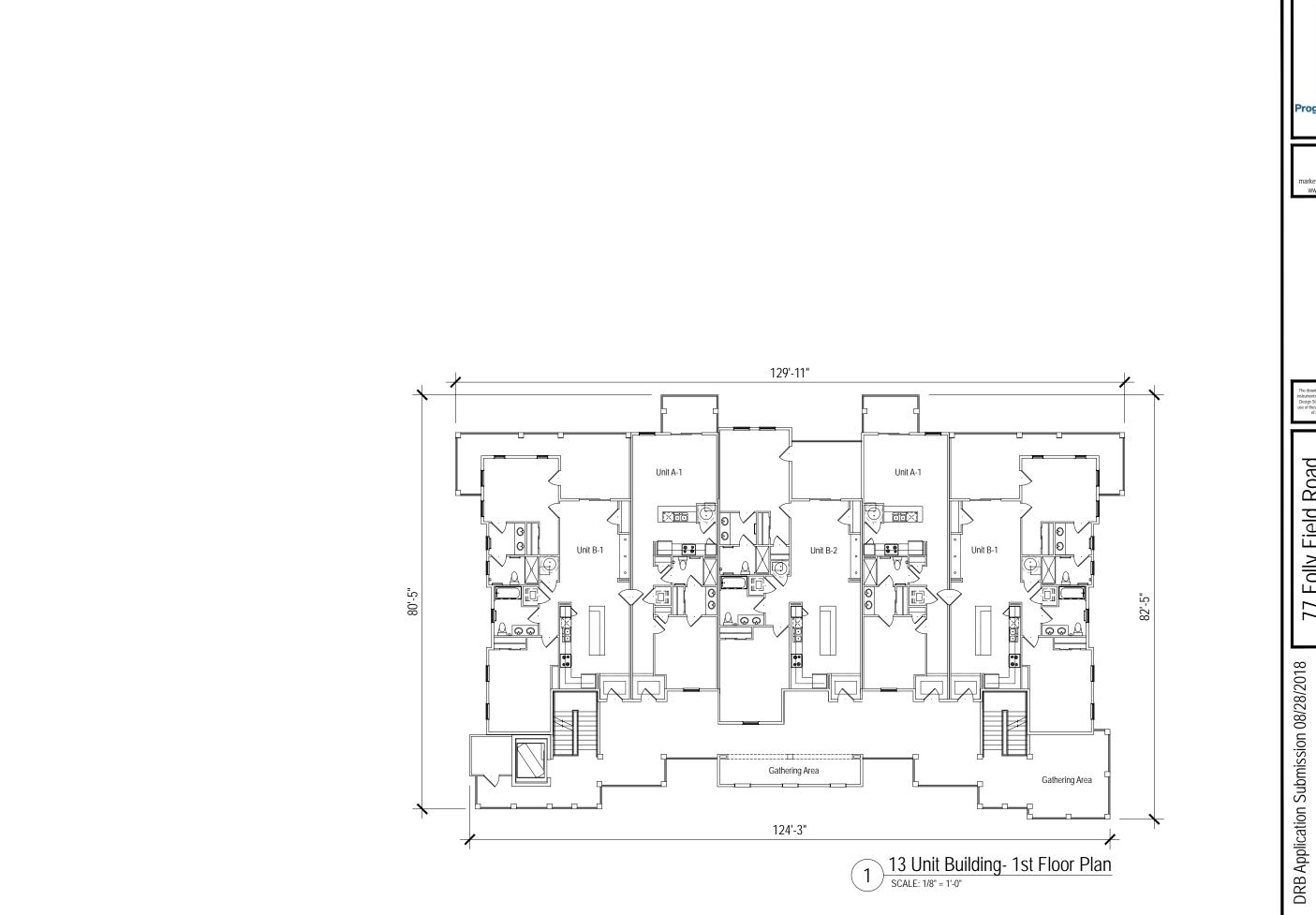
13 Unit Building- Rear Character Elevation



77 Folly Field Road

Resort Community
Town of Hilton Head, South Carolina
HH Island Acquisition Partners, LLC

8/28/2018	Drawn By PDS	=
	Checked By	
8/28	Date 08/28/2018	
ouc	# Issue History De	ate
Submission		_
ubm		
		_
pplication		
≅I		
Арр	Project Number	
ЗВ	Sheet	
	<b>I</b> A-3	

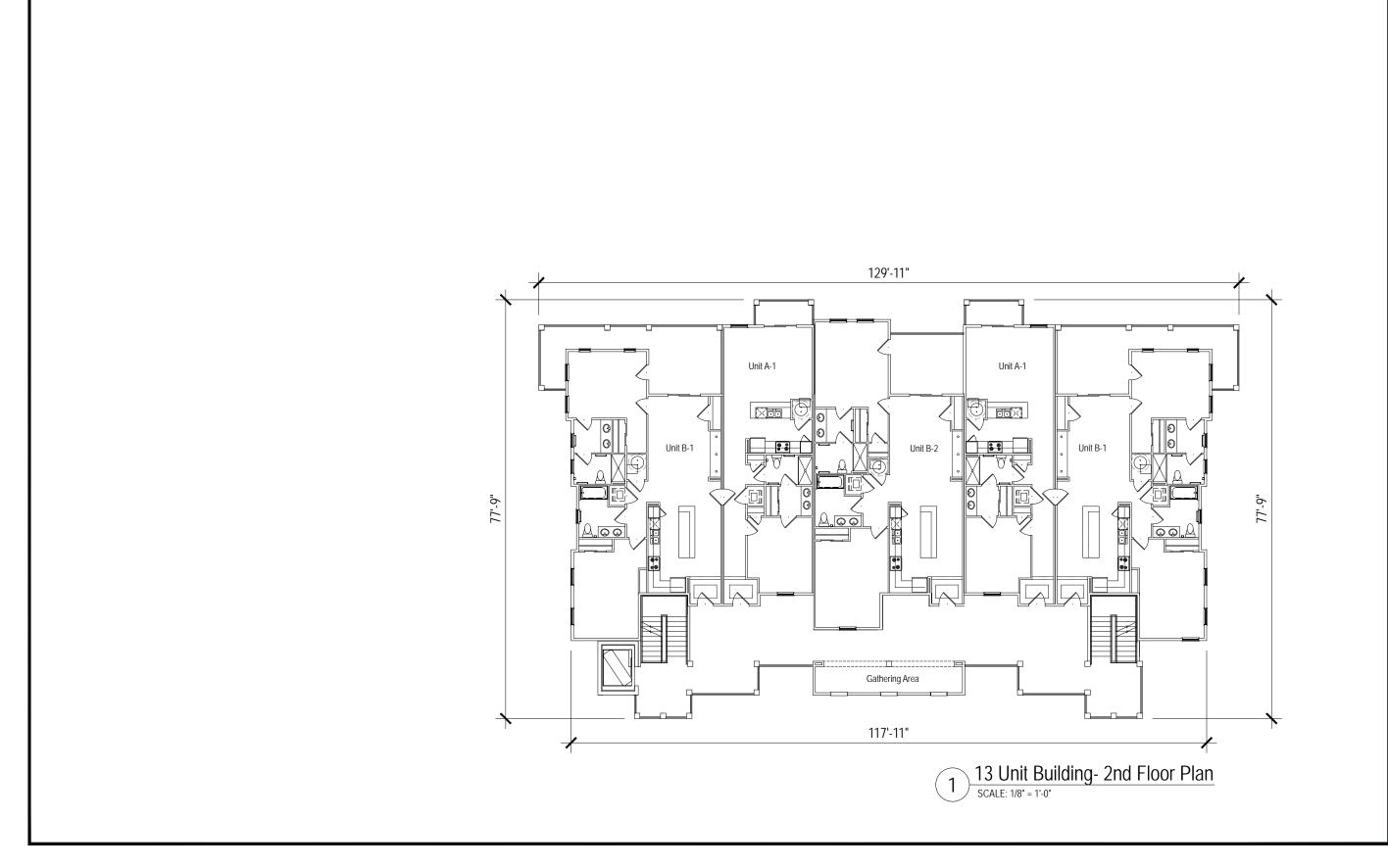




marketing@progressdesignstudio.com www.progressdesignstudio.com

H Island Acquisition Partners, LLC own of Hilton Head, South Carolina 77 Folly Field Road Resort Community

		<u> </u>	工			
18		PDS				
3/201		Checked By PDS				
8/28/		08/28/2018				
Submission 0	#	Issue History	Date			
oplication (		Project Number				
≀B Aβ		17601 Sheet				



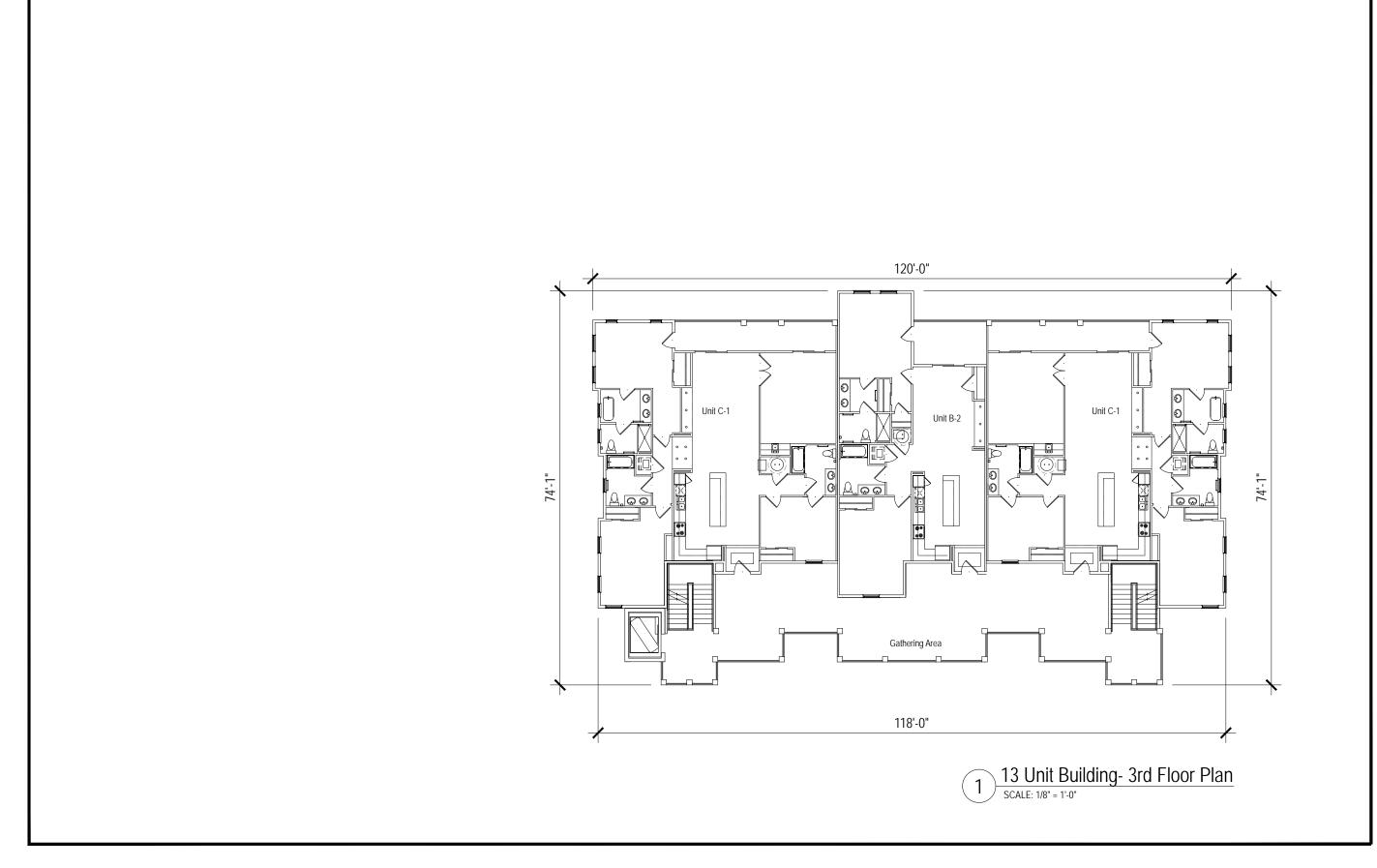


marketing@progressdesignstudio.com www.progressdesignstudio.com

Town of Hilton Head, South Carolina HH Island Acquisition Partners, LLC 77 Folly Field Road Resort Community

PDS

Checked By
PDS DRB Application Submission 08/28/2018 Date 08/28/2018



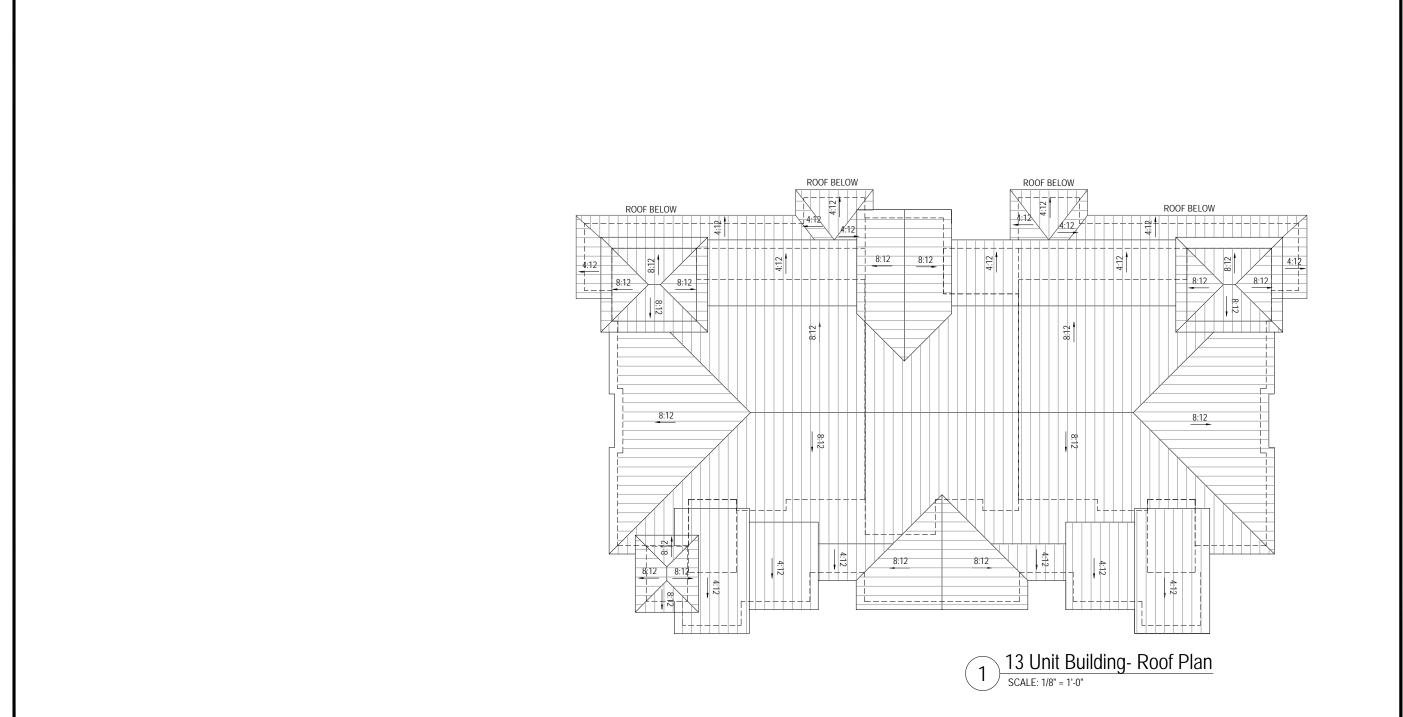


marketing@progressdesignstudio.com www.progressdesignstudio.com

Town of Hilton Head, South Carolina HH Island Acquisition Partners, LLC 77 Folly Field Road Resort Community

PDS

Checked By
PDS DRB Application Submission 08/28/2018 Date 08/28/2018





marketing@progressdesignstudio.com www.progressdesignstudio.com

Town of Hilton Head, South Carolina HH Island Acquisition Partners, LLC 77 Folly Field Road Resort Community

Drown By PDS DRB Application Submission 08/28/2018 Checked By Date 08/28/2018





1-Hardie Lap Siding- Sandstone Beige 2-Hardie Lap Siding- Heathered Moss 3-Hardie Vertical Siding- Sandstone Beige

5403 Ditchley Road Richmond, VA 23226 (P) 704.692.9587 marketing@progressdesignstudio.com www.progressdesignstudio.com

Town of Hilton Head, South Carolina HH Island Acquisition Partners, LLC Resort Community

Drawn By PDS Checked By Date 08/28/2018



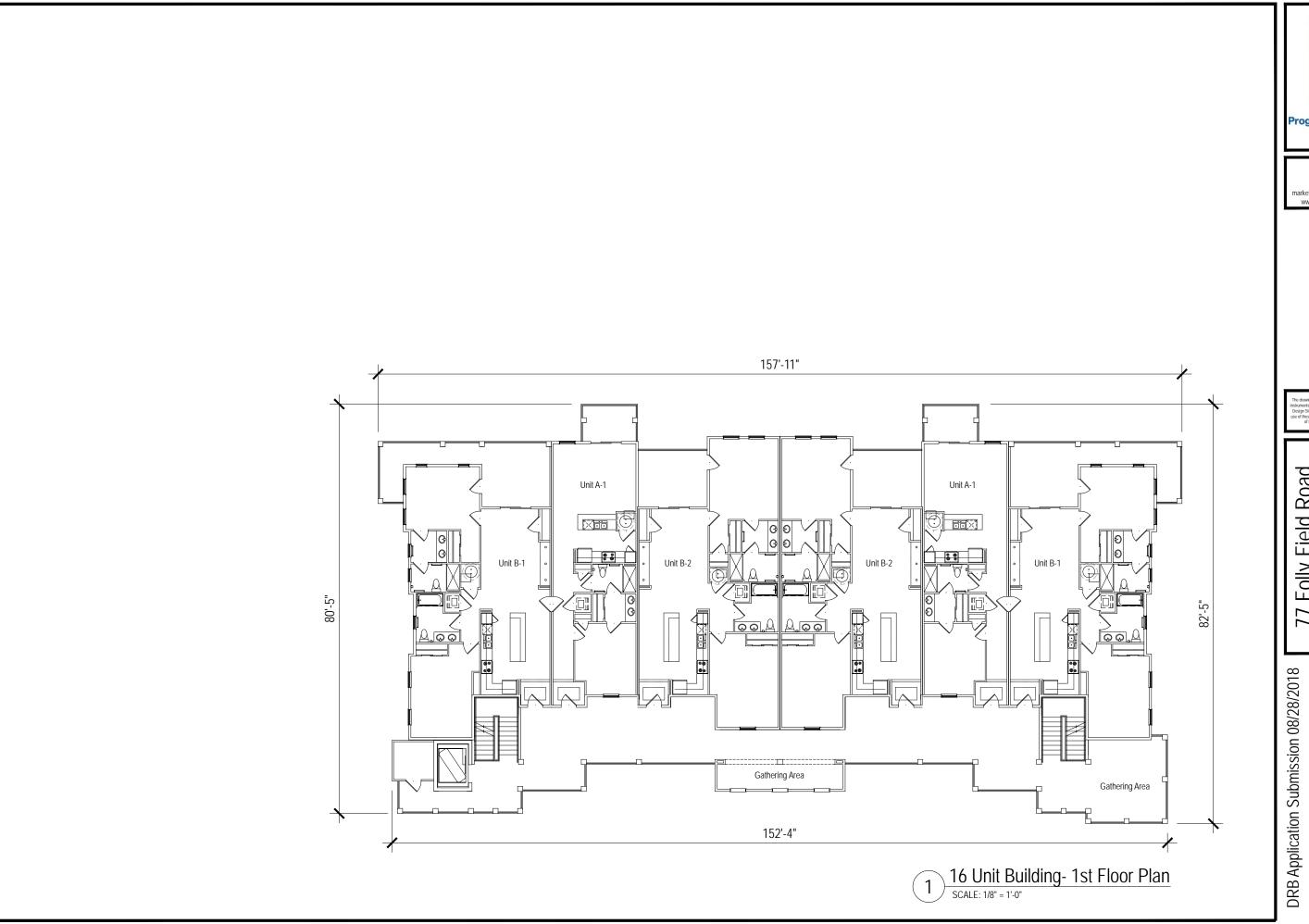


1-Hardie Lap Siding- Sandstone Beige 2-Hardie Lap Siding- Heathered Moss 3-Hardie Vertical Siding- Sandstone Beige

5403 Ditchley Road Richmond, VA 23226 (P) 704.692.9587 marketing@progressdesignstudio.com www.progressdesignstudio.com

Town of Hilton Head, South Carolina HH Island Acquisition Partners, LLC Resort Community

Drawn By PDS Checked By PDS Date 08/28/2018



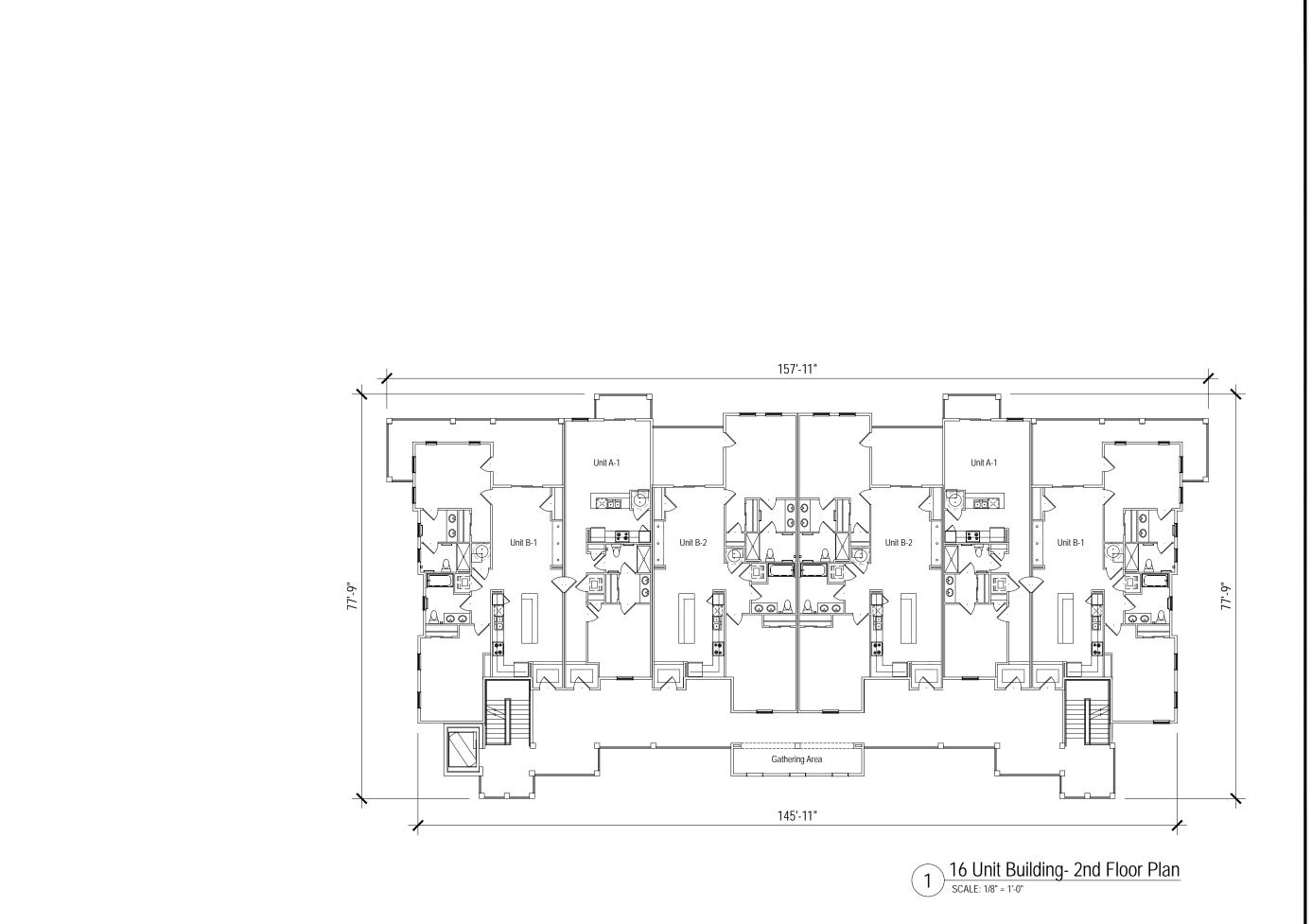


marketing@progressdesignstudio.com www.progressdesignstudio.com

HH Island Acquisition Partners, LLC Resort Community Town of Hilton Head, South Carolina 77 Folly Field Road

			工			
on 08/28/2018		PDS				
		Checked By PDS				
		Date 08/28/2018				
	#	Issue History	Dat			
S						
omission						
n Sul	İ					
	Г					
catio						
<u></u>	E	B. Carlotter				

17601 Sheet



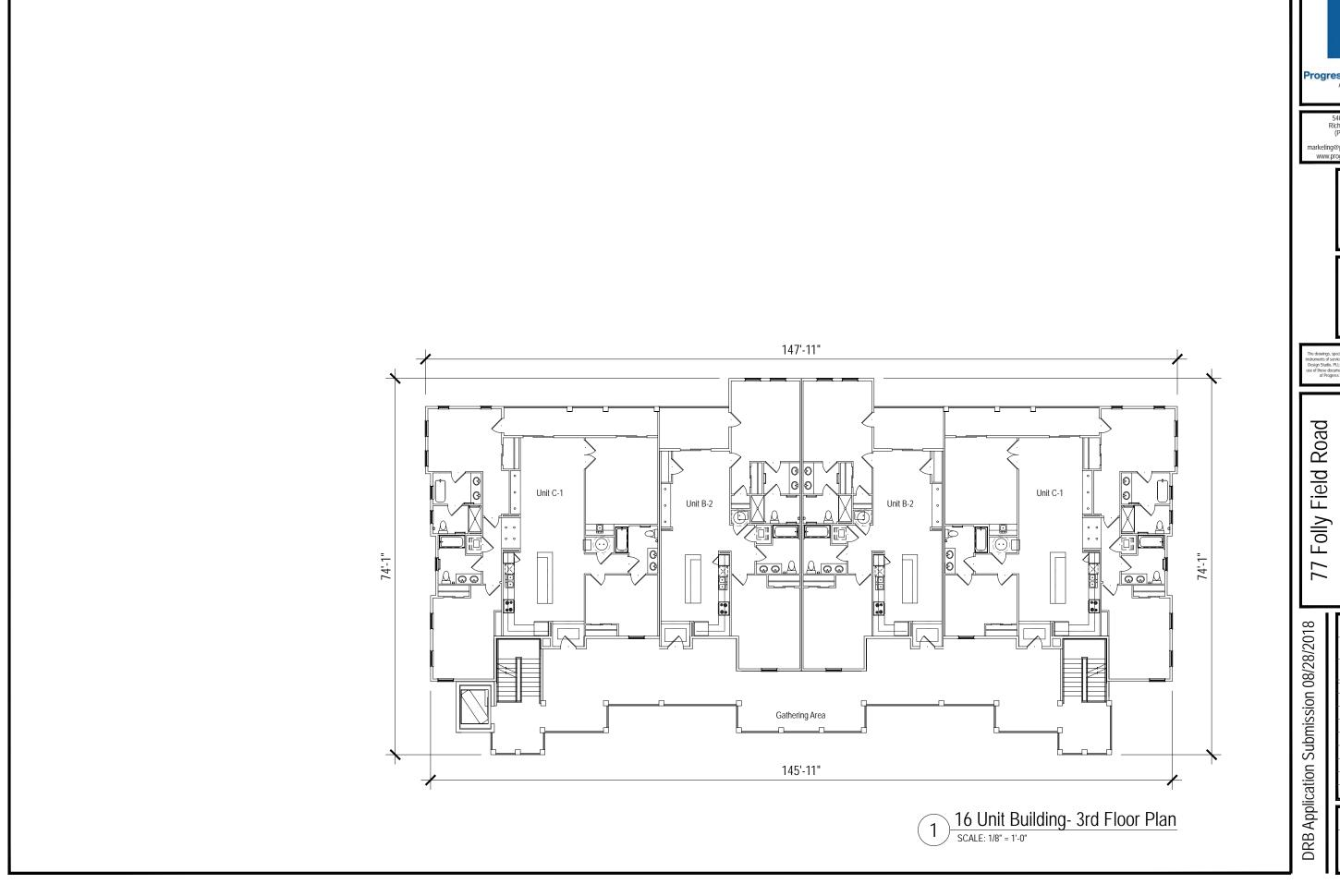


marketing@progressdesignstudio.com www.progressdesignstudio.com

Town of Hilton Head, South Carolina HH Island Acquisition Partners, LLC 77 Folly Field Road Resort Community

PDS

Checked By
PDS DRB Application Submission 08/28/2018 Date 08/28/2018



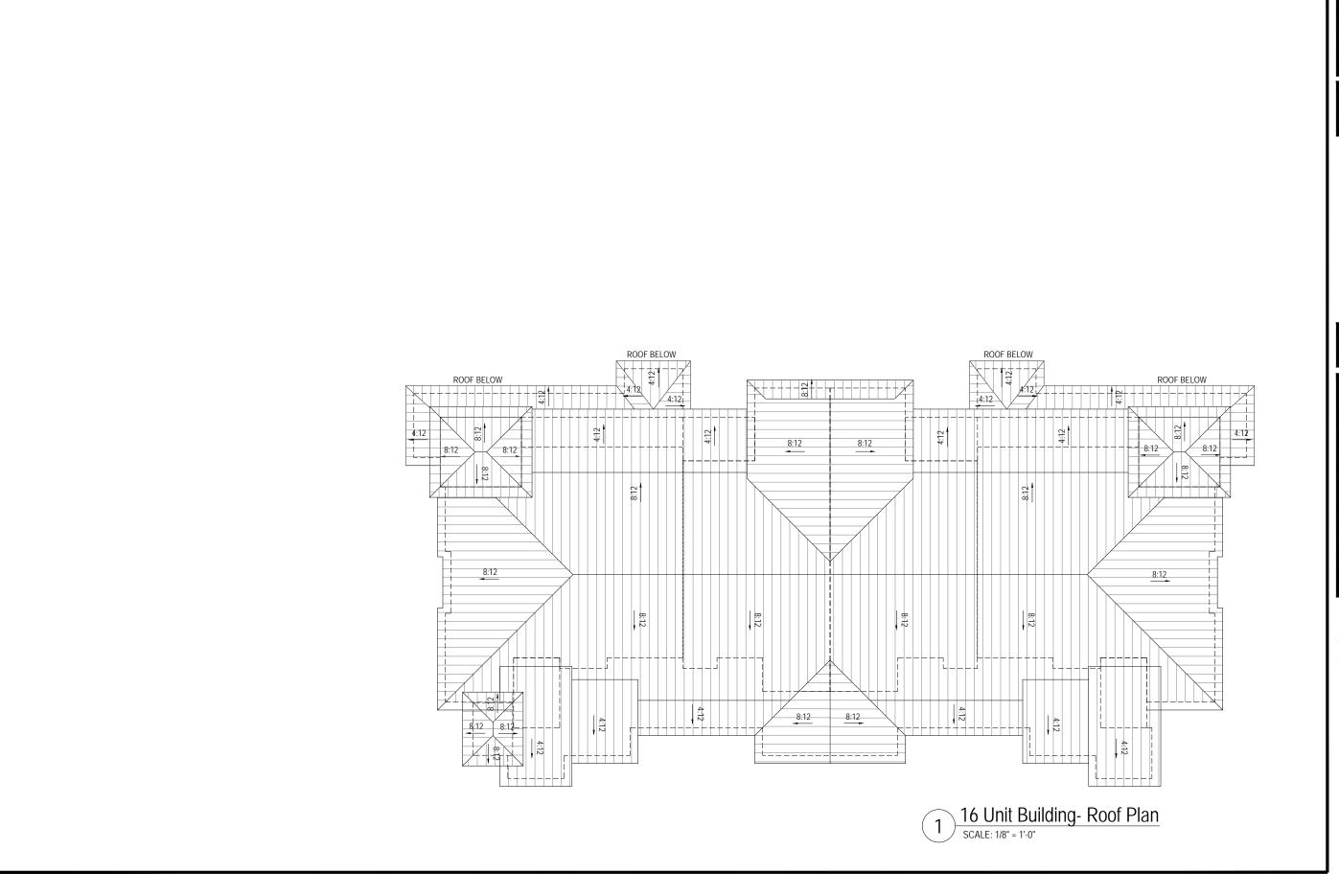


marketing@progressdesignstudio.com www.progressdesignstudio.com

HH Island Acquisition Partners, LLC Town of Hilton Head, South Carolina 77 Folly Field Road Resort Community

			<u> </u>		
18		PDS			
08/28/2018		Checked By PDS			
8/28		08/28/2018			
	#	Issue History	Date		
6					
Si					
Submission					
횩					
S					
<u>_</u>					
.음					
ication					
ı <u>≓</u> I					
요		Project Number			

17601
Sheet
A-12

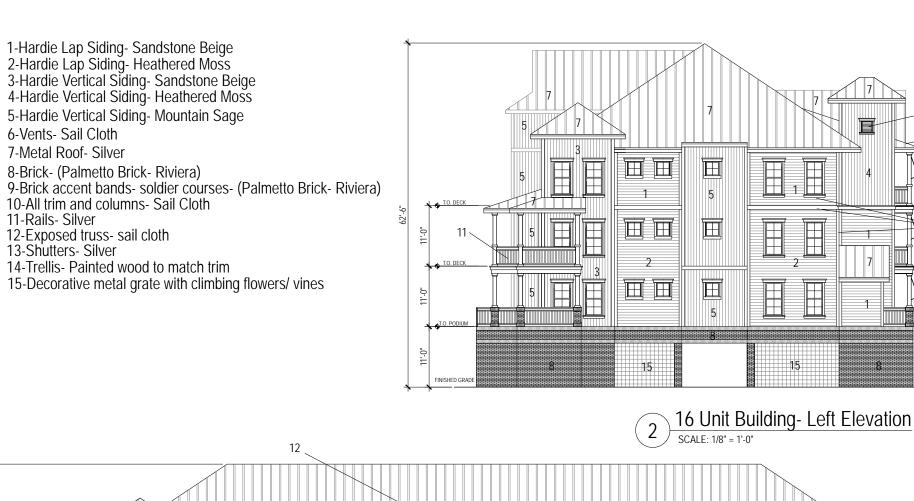




marketing@progressdesignstudio.com www.progressdesignstudio.com

Town of Hilton Head, South Carolina HH Island Acquisition Partners, LLC 77 Folly Field Road Resort Community

Drown By PDS DRB Application Submission 08/28/2018 Checked By Dote 08/28/2018





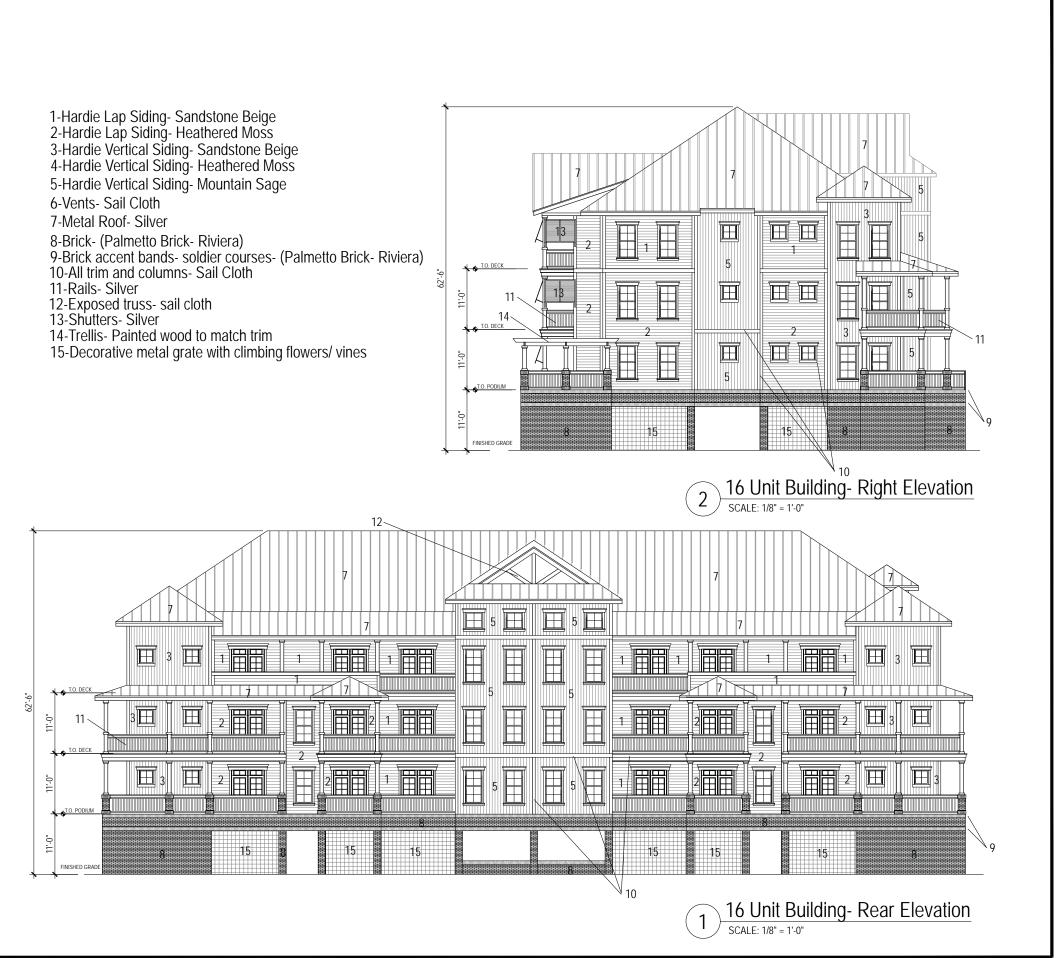
16 Unit Building- Front Elevation SCALE: 1/8" = 1'-0"

Progress Design Studio
ARCHITECTURE
PLANNING
VISUALIZATION

5403 Ditchley Road Richmond, VA 23226 (P) 704.692.9587 marketing@progressdesignstudio.com www.progressdesignstudio.com

Town of Hilton Head, South Carolina HH Island Acquisition Partners, LLC Folly Field Road Resort Community

Drawn By PDS DRB Application Submission 08/28/2018 Checked By PDS Dote 08/28/2018



Progress Design Studio
ARCHITECTURE
PLANNING
VISUALIZATION

5403 Ditchley Road Richmond, VA 23226 (P) 704.692.9587 marketing@progressdesignstudio.com www.progressdesignstudio.com

Town of Hilton Head, South Carolina HH Island Acquisition Partners, LLC Folly Field Road Resort Community

PDS PDS DRB Application Submission 08/28/2018 Checked By PDS Date 08/28/2018



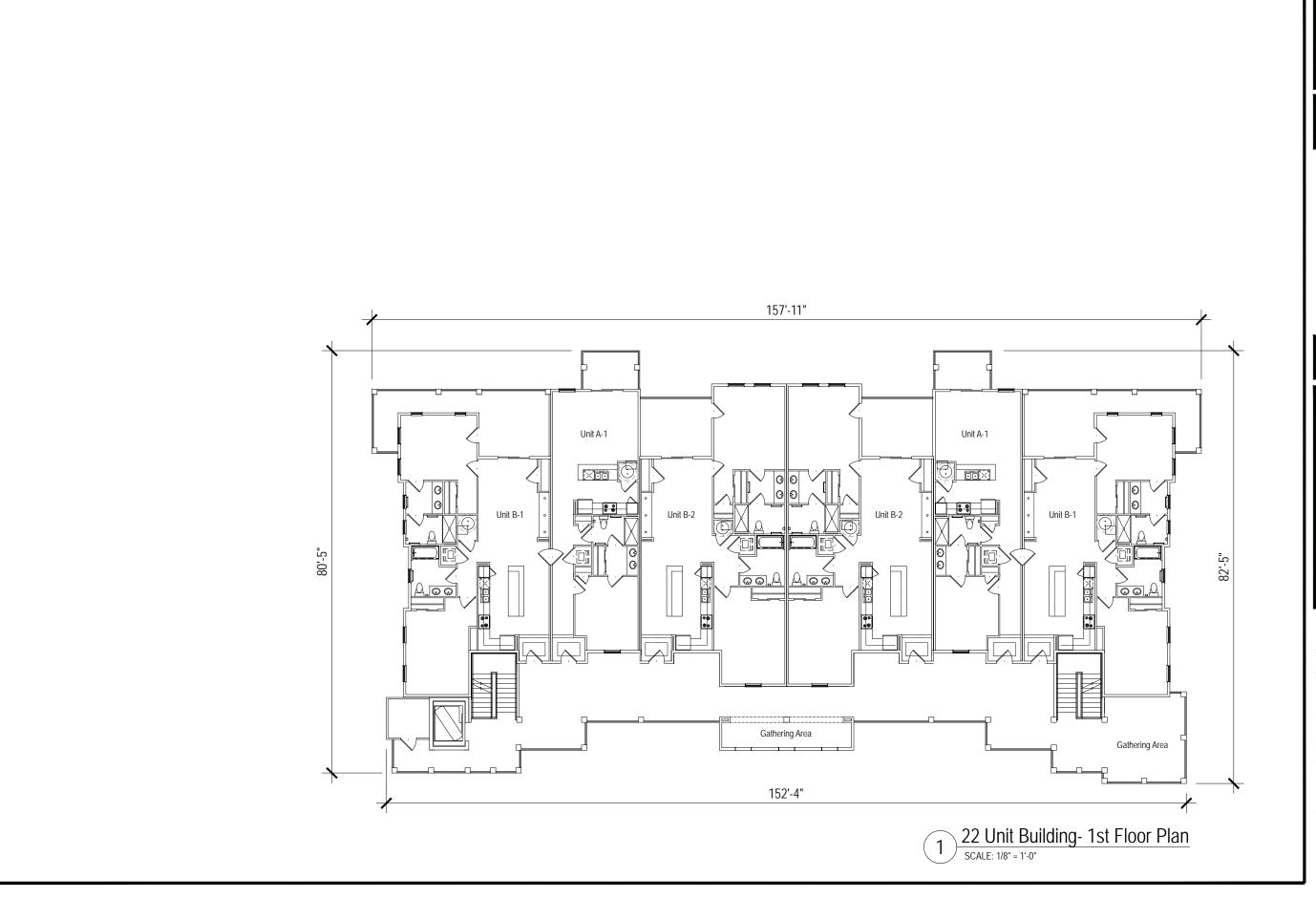


marketing@progressdesignstudio.com www.progressdesignstudio.com

Town of Hilton Head, South Carolina HH Island Acquisition Partners, LLC 77 Folly Field Road Resort Community

PDS

Checked By
PDS DRB Application Submission 08/28/2018 Date 08/28/2018



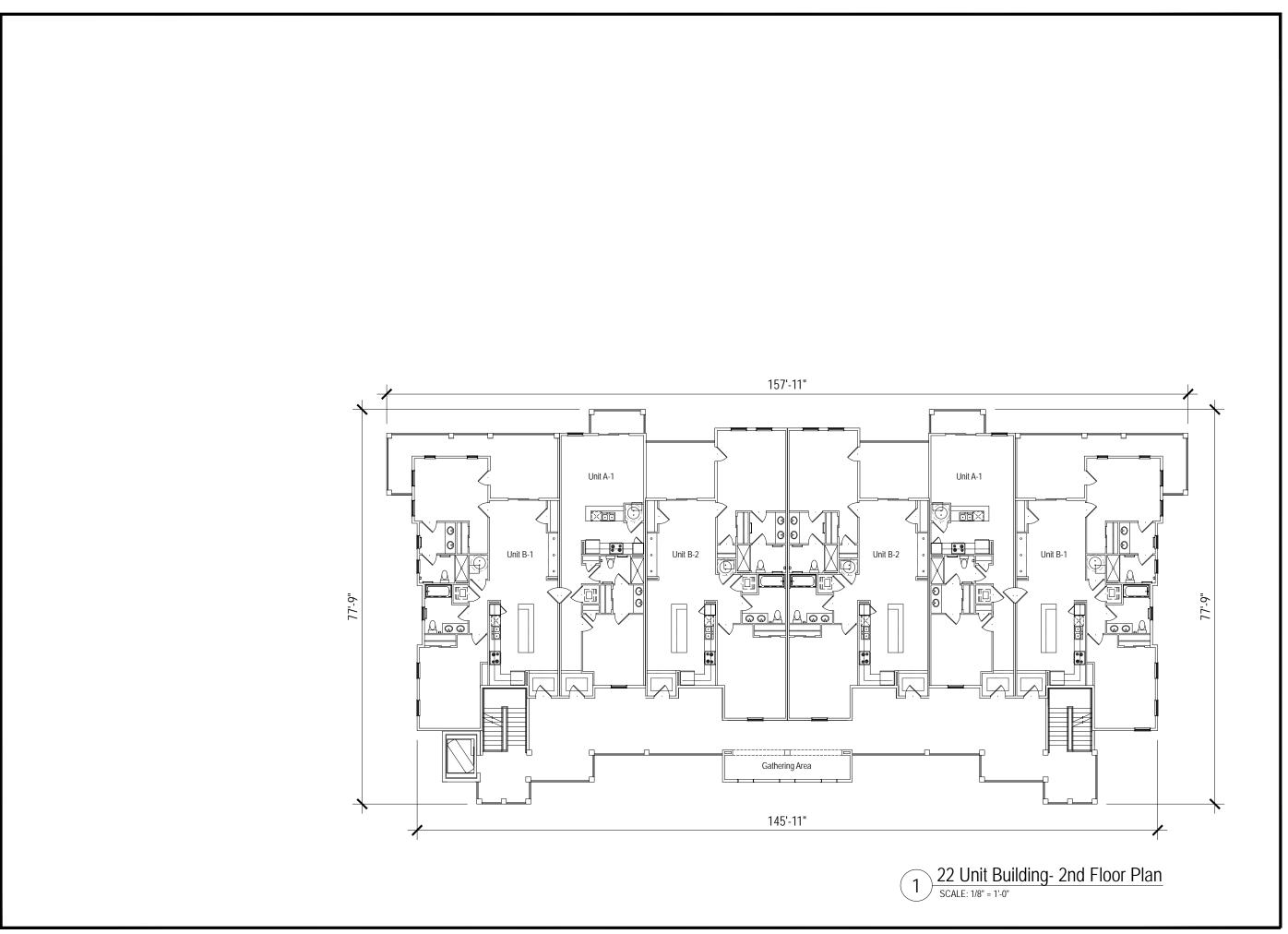


marketing@progressdesignstudio.com www.progressdesignstudio.com

H Island Acquisition Partners, LLC

own of Hilton Head, South Carolina 77 Folly Field Road Resort Community

			<u> </u>	団
18/28/2018		l I	PDS Checked By PDS	
/80			08/28/2018	I
) UC	l	#	Issue History	Date
ubmission	li			
Miš				
qn	H			
n S				
tio				
pplication				
Арр			17601	
DRB			A-17	



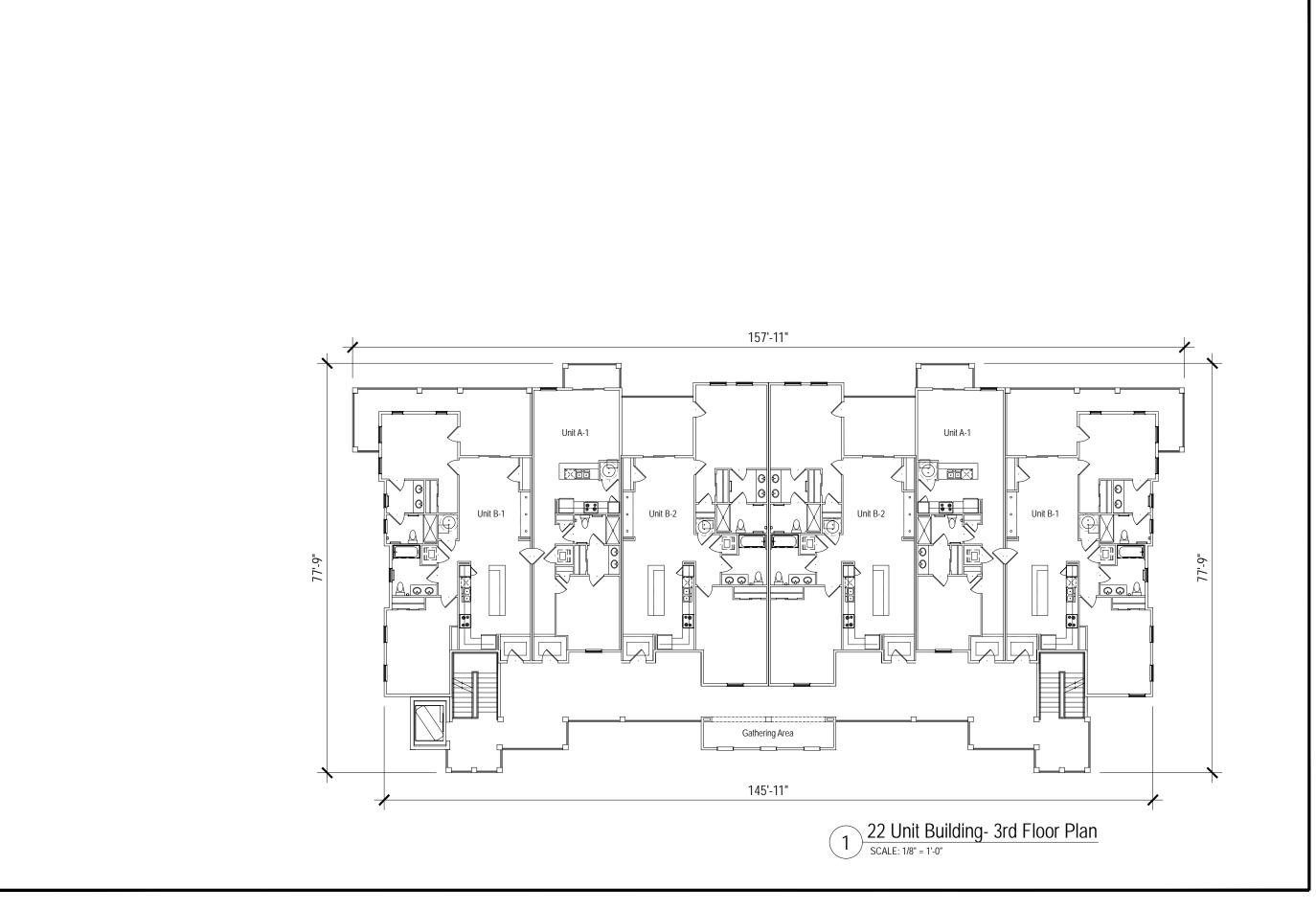


marketing@progressdesignstudio.com www.progressdesignstudio.com

Town of Hilton Head, South Carolina HH Island Acquisition Partners, LLC 77 Folly Field Road Resort Community

PDS

Checked By
PDS DRB Application Submission 08/28/2018 Date 08/28/2018

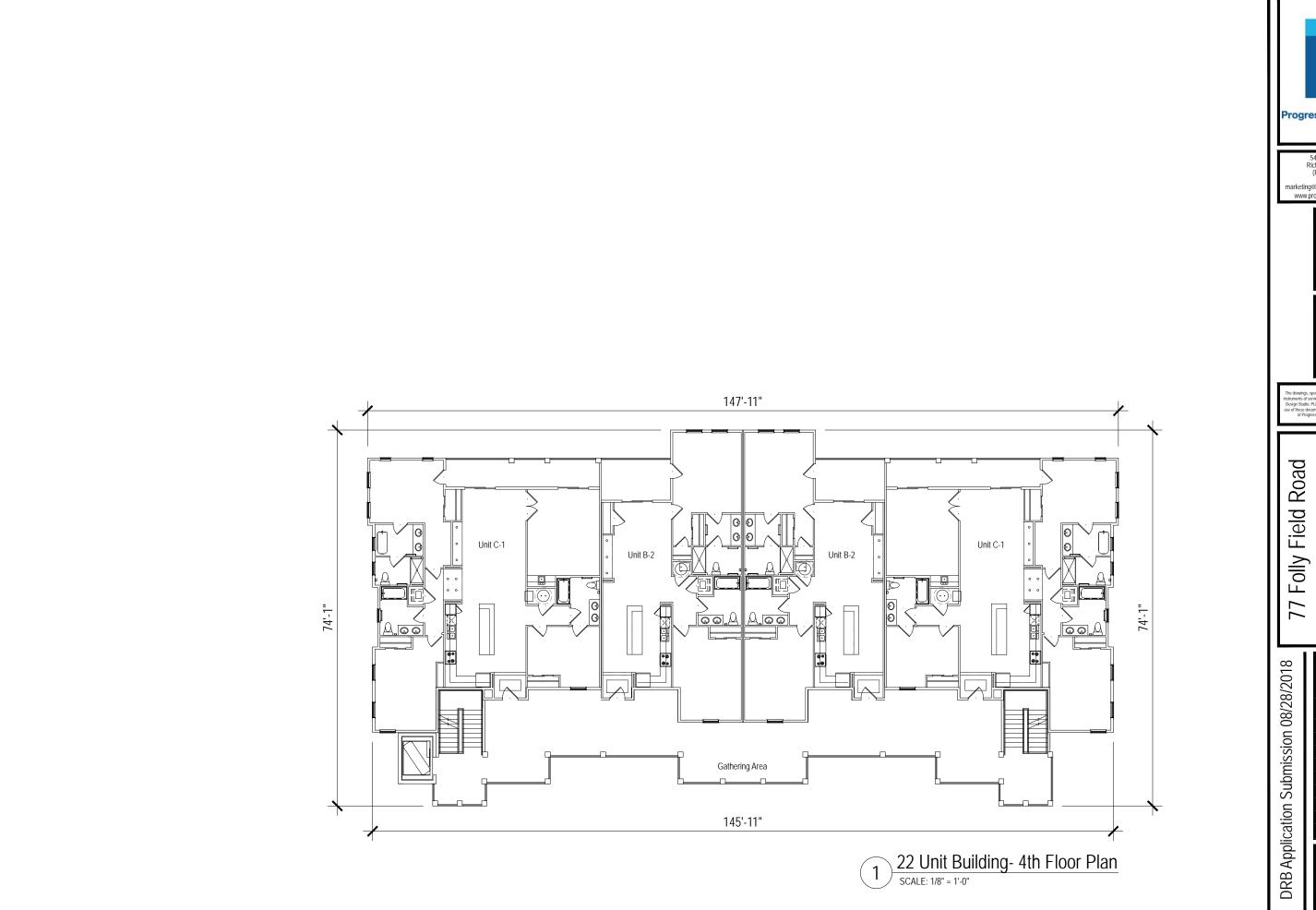




marketing@progressdesignstudio.com www.progressdesignstudio.com

H Island Acquisition Partners, LLC own of Hilton Head, South Carolina 77 Folly Field Road Resort Community

	<u> </u>	工
18	Drawn By PDS	
8/28/201	Checked By PDS	
8/28	Date 08/28/2018	
0	# Issue History	Date
Submission		
lpm		
ı Su		
pplicatior		
olica		
Арр	Project Num	
RB	Sheet	<b>1</b>
	H-1,	7

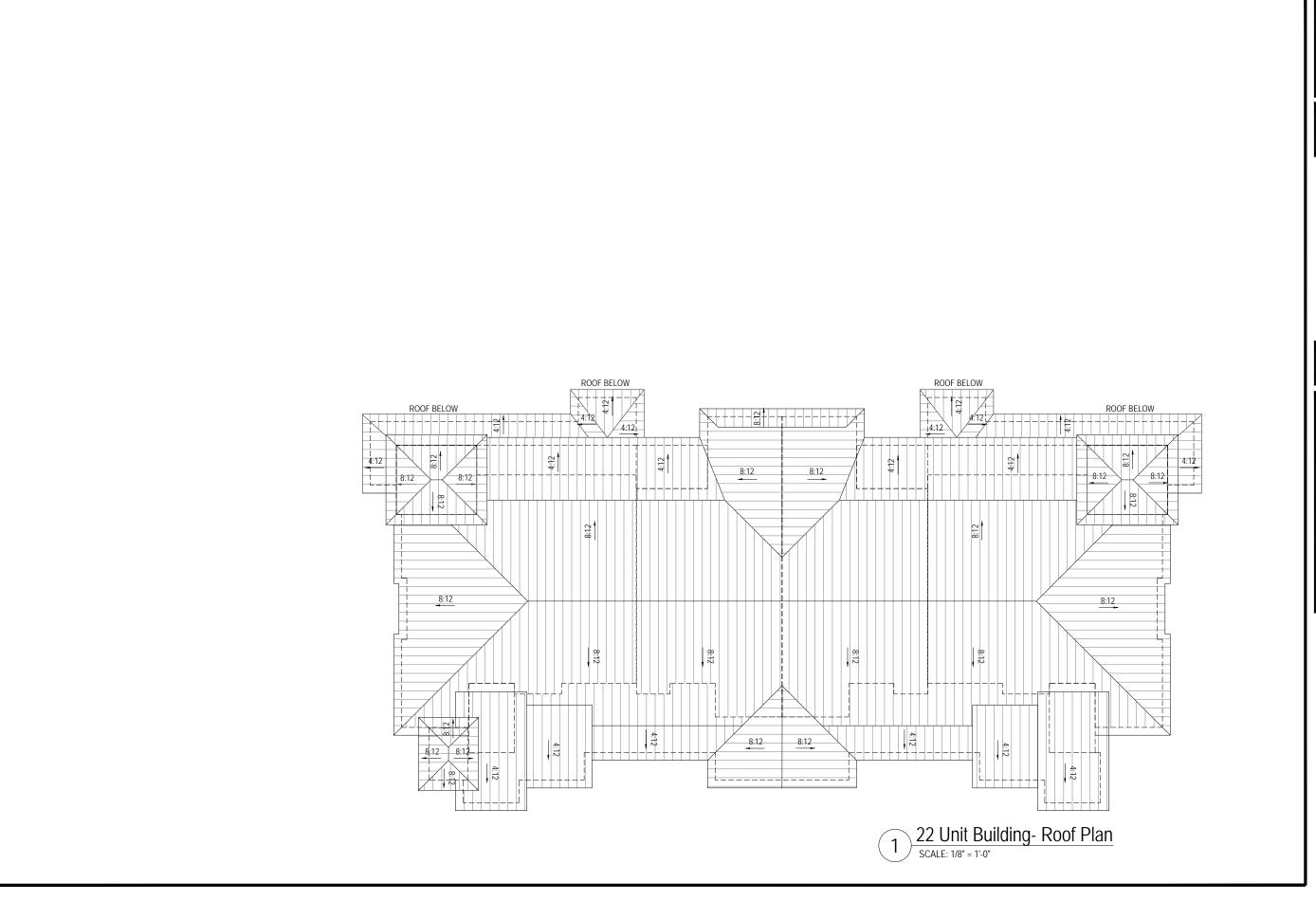




marketing@progressdesignstudio.com www.progressdesignstudio.com

H Island Acquisition Partners, LLC Resort Community Fown of Hilton Head, South Carolina 77 Folly Field Road

17601 Sheet A-20





marketing@progressdesignstudio.com www.progressdesignstudio.com

Town of Hilton Head, South Carolina HH Island Acquisition Partners, LLC 77 Folly Field Road Resort Community

PDS

Checked By
PDS DRB Application Submission 08/28/2018 Date 08/28/2018





5403 Ditchley Road Richmond, VA 23226 (P) 704.692.9587 marketing@progressdesignstudio.com

HH Island Acquisition Partners, LLC Town of Hilton Head, South Carolina Folly Field Road Resort Community

PDS PDS DRB Application Submission 08/28/2018 Checked By PDS Dote 08/28/2018





5403 Ditchley Road Richmond, VA 23226 (P) 704.692.9587 marketing@progressdesignstudio.com

Town of Hilton Head, South Carolina HH Island Acquisition Partners, LLC Folly Field Road Resort Community

Drawn By PDS DRB Application Submission 08/28/2018 Checked By PDS Dote 08/28/2018





marketing@progressdesignstudio.com www.progressdesignstudio.com

Town of Hilton Head, South Carolina HH Island Acquisition Partners, LLC 77 Folly Field Road Resort Community

PDS

Checked By
PDS DRB Application Submission 08/28/2018 Dote 08/28/2018



30 Unit Building- Front Character Elevation
SCALE: NTS



5403 Ditchley Road Richmond, VA 23226 (P) 704.692.9587

marketing@progressdesignstudio.co

The drawings, specifications and design contained herein instruments of service and remain the sole property of Prog Design Studio, PLLC. The unauthorized reproduction and use of these documents without the express written permis of Progress Design Studio, PLLC is prohibited.

77 Folly Field Road
Resort Community
Town of Hilton Head, South Carolina
HH Island Acquisition Partners, LLC

Drown By
PDS

Checked By
PDS

Date
08/28/2018

DRB Application Submission 08/28/2018

17601
Sheet
A-25



30 Unit Building- Left Character Elevation
SCALE: NTS



5403 Ditchley Road Richmond, VA 23226 (P) 704.692.9587

Resort Community
Town of Hilton Head, South Carolina
HH Island Acquisition Partners, LLC 77 Folly Field Road

DRB Application Submission 08/28/2018 Date 08/28/2018



Progress Design Studio
ARCHITECTURE
PLANNING
VISUALIZATION 5403 Ditchley Road Richmond, VA 23226 (P) 704.692.9587

Resort Community
Town of Hilton Head, South Carolina
HH Island Acquisition Partners, LLC 77 Folly Field Road

DRB Application Submission 08/28/2018 Date 08/28/2018

17601 A-27

30 Unit Building- Rear Character Elevation SCALE: NTS



30 Unit Building- Right Character Elevation SCALE: NTS

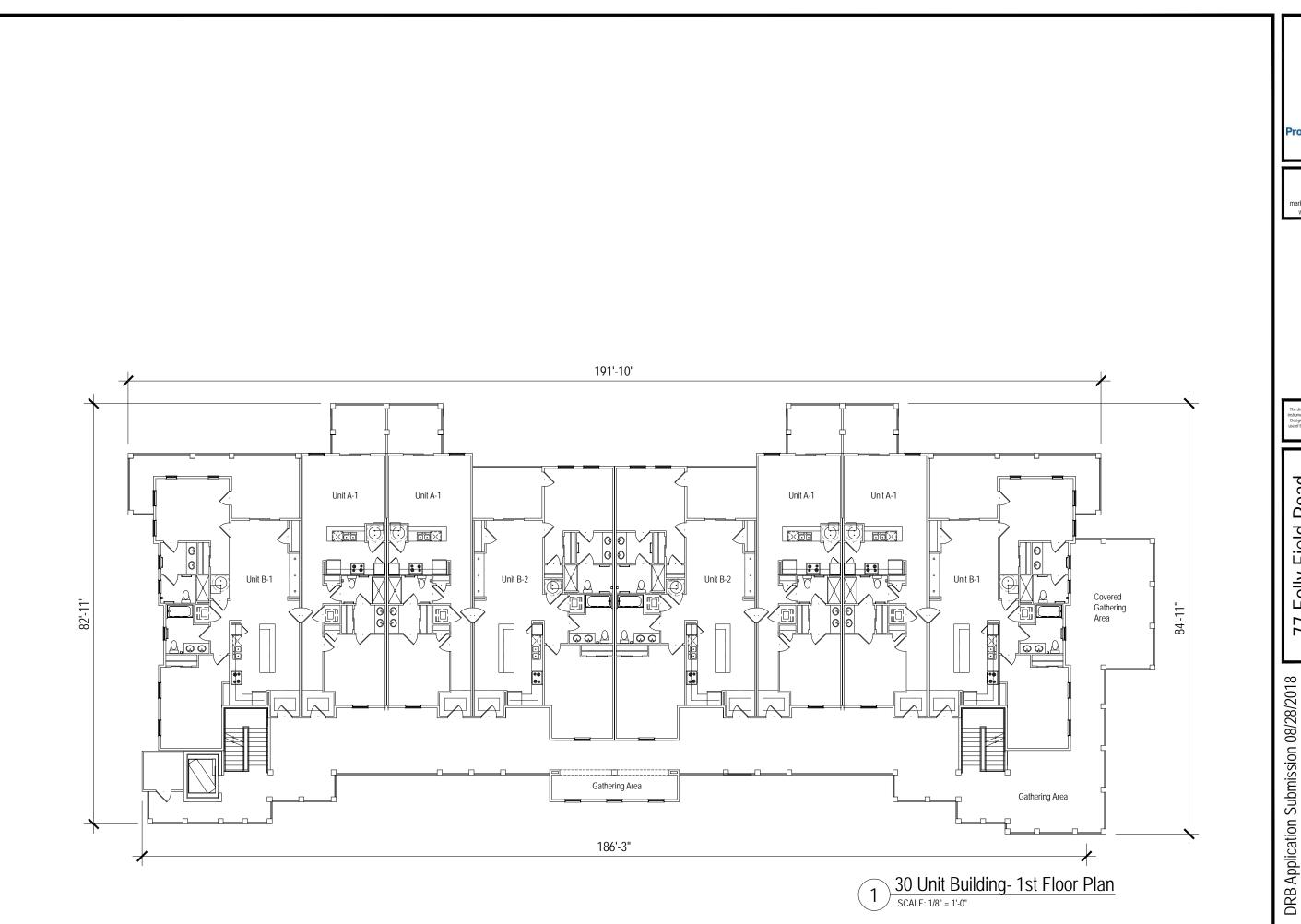


Progress Design Studio
ARCHITECTURE
PLANNING
VISUALIZATION

5403 Ditchley Road Richmond, VA 23226 (P) 704.692.9587

Resort Community
Town of Hilton Head, South Carolina
HH Island Acquisition Partners, LLC 77 Folly Field Road

DRB Application Submission 08/28/2018





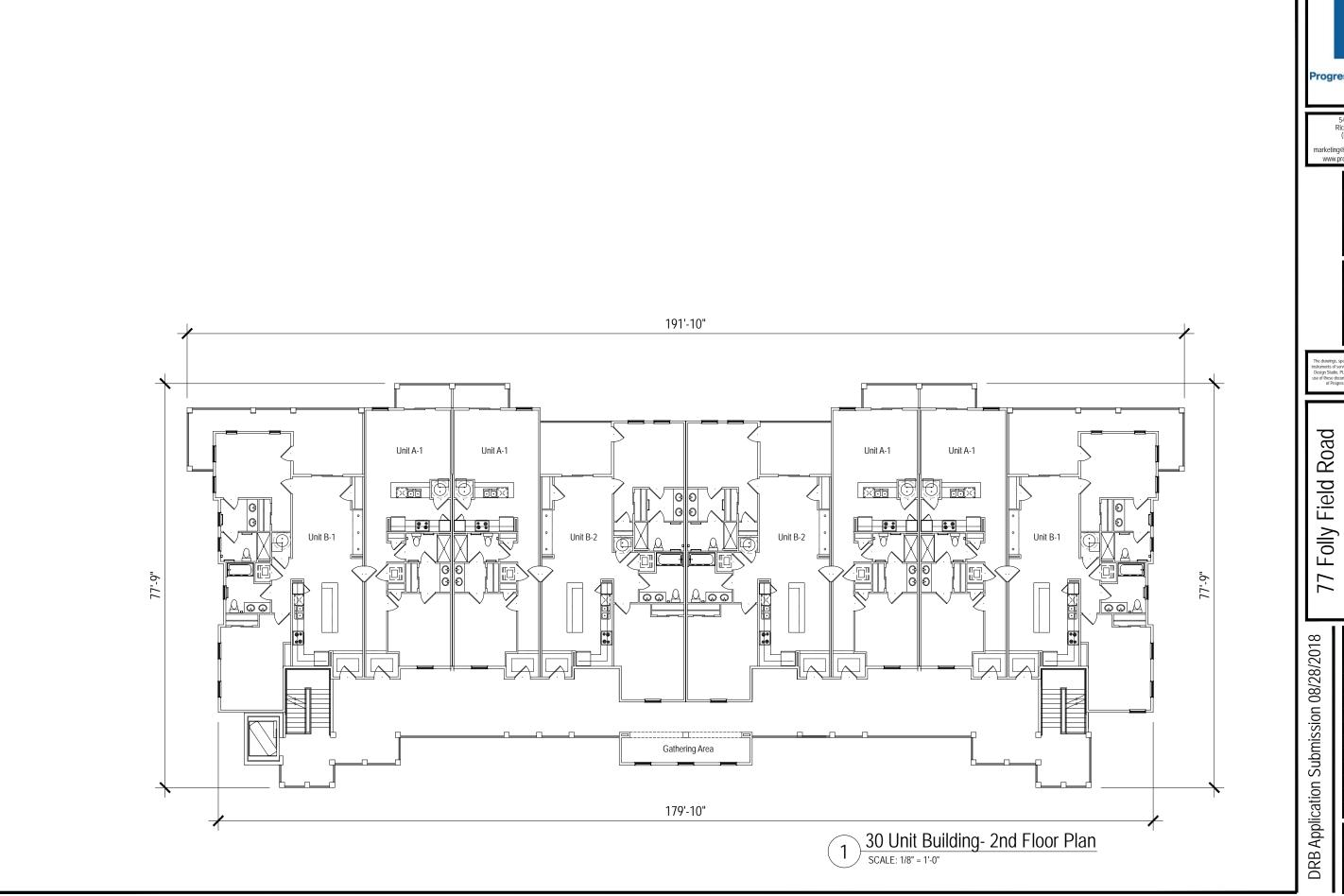
marketing@progressdesignstudio.com www.progressdesignstudio.com

The drawings, specifications and design contained herein are instruments of service and remain the sole property of Progre Design Studio, PLLC. The unauthorized reproduction and of use of these documents without the express written permissis of Progress Design Studio, PLLC is prohibited.

77 Folly Field Road
Resort Community
Town of Hilton Head, South Carolina
HH Island Acquisition Partners, LLC

Drown By
PDS
Checked By
PDS
Date
08/28/2018

17601 Sheet



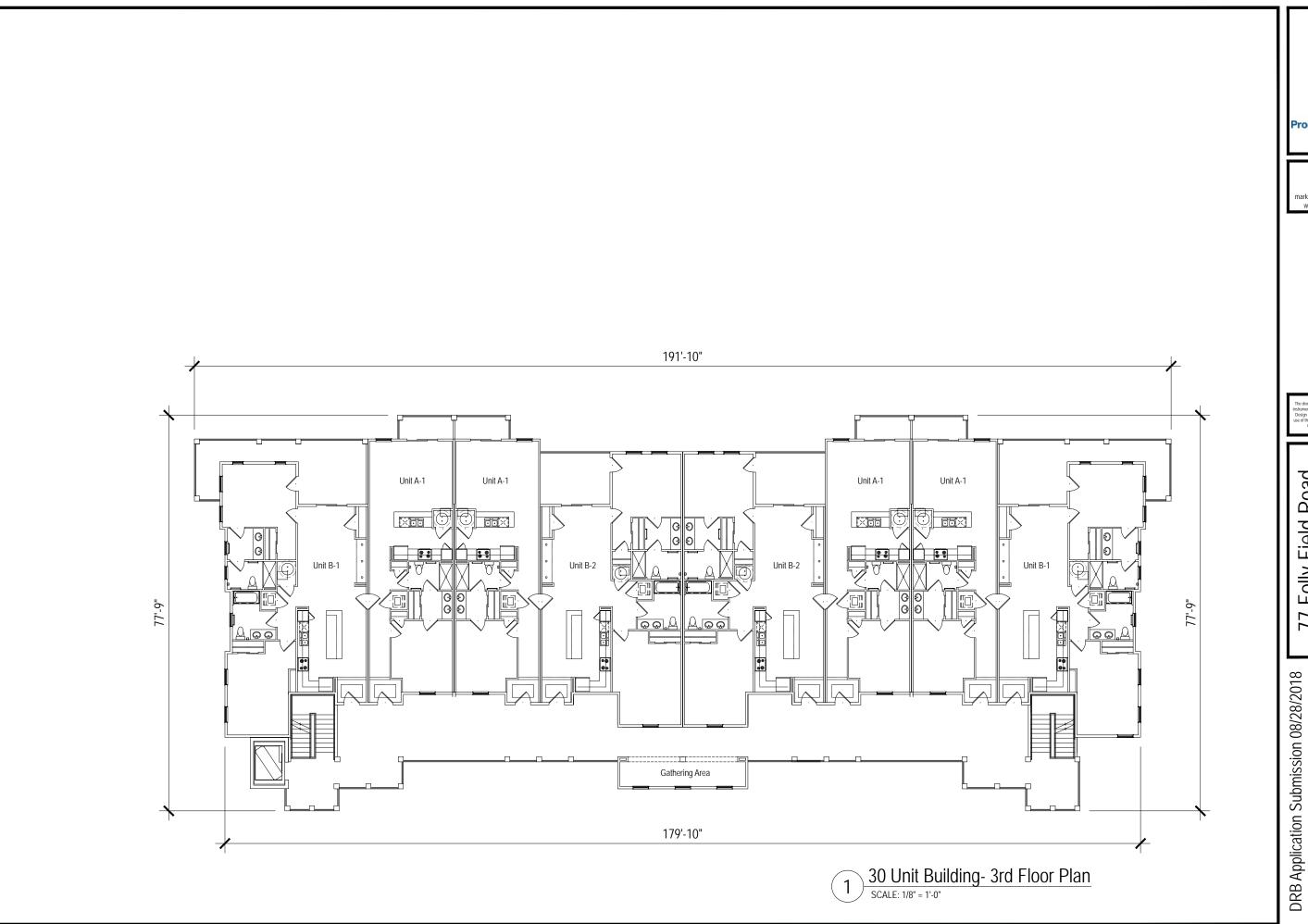


marketing@progressdesignstudio.com www.progressdesignstudio.com

H Island Acquisition Partners, LLC own of Hilton Head, South Carolina 77 Folly Field Road Resort Community

		<u> </u>	主			
08/28/2018		PDS				
		Checked By PDS				
		Dote 08/28/2018				
	#	Issue History	Date			
Si						
is I						
ication Submission						
Sat						
i≚ I	_					
d		Project Number				

17601
Sheet
A-30





marketing@progressdesignstudio.com www.progressdesignstudio.com

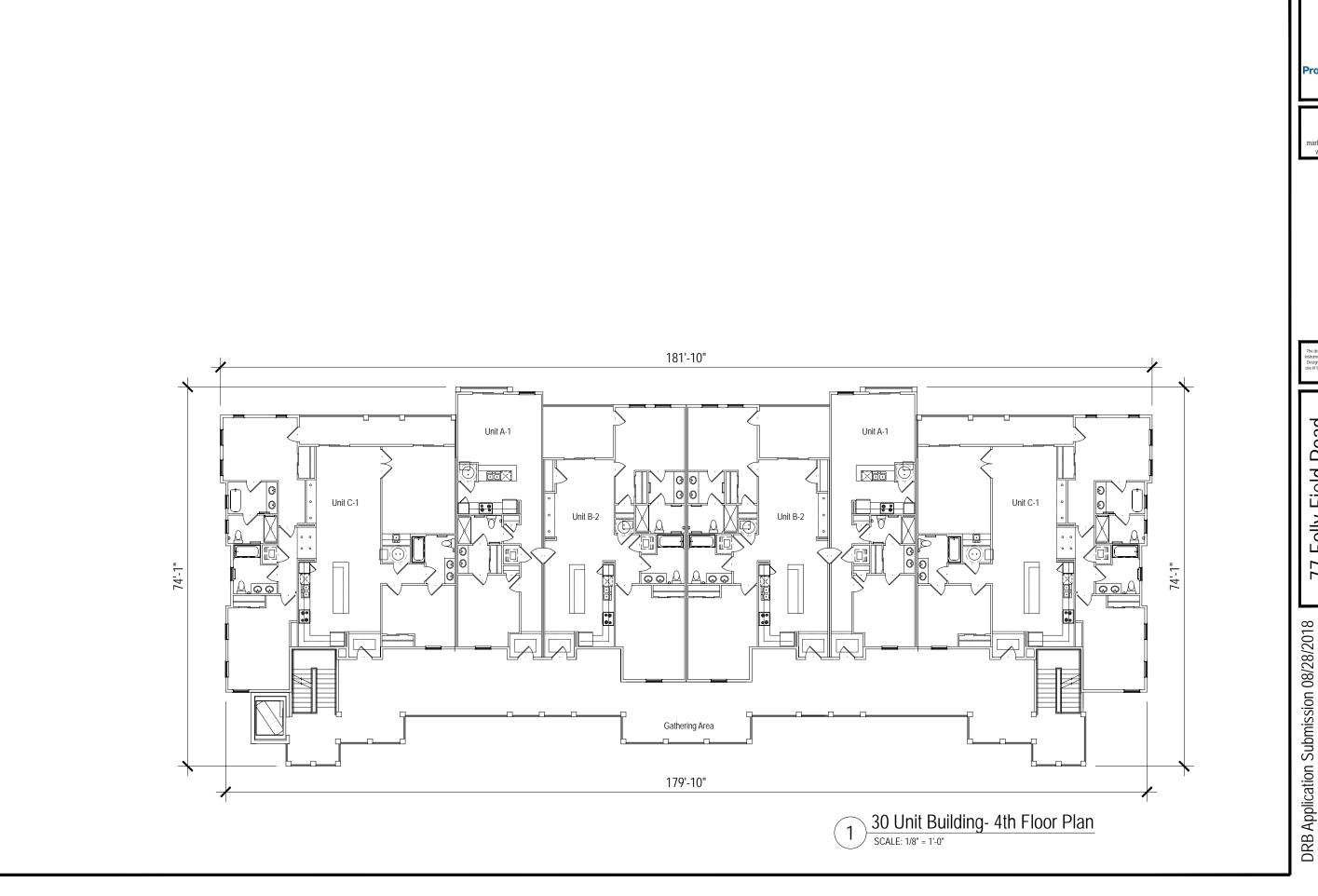
The drawings, specifications and design contained herein a instruments of service and remain the sole property of Progrebesing Studio, PLLC. The unauthorized reproduction and fuse of these documents without the express written permission of Progress Design Studio, PLLC is prohibited.

use of hese documents without the organization use of Priorgess Design Studio, PLLC is prohibited.

77 Folly Field Road
Resort Community
Town of Hilton Head, South Carolina
HH Island Acquisition Partners, LLC

		F	工
0		Drawn By	
70/20/20 10		Checked By	
		08/28/2018	
_	#	Issue History	Date
Jubillission	L		
2			
≣			
3	┡		
ر ر	$\vdash$		
_	$\vdash$		
٦	Н		
IIIcaliu	느		
$\supset$		Project Number	

17601 Sheet





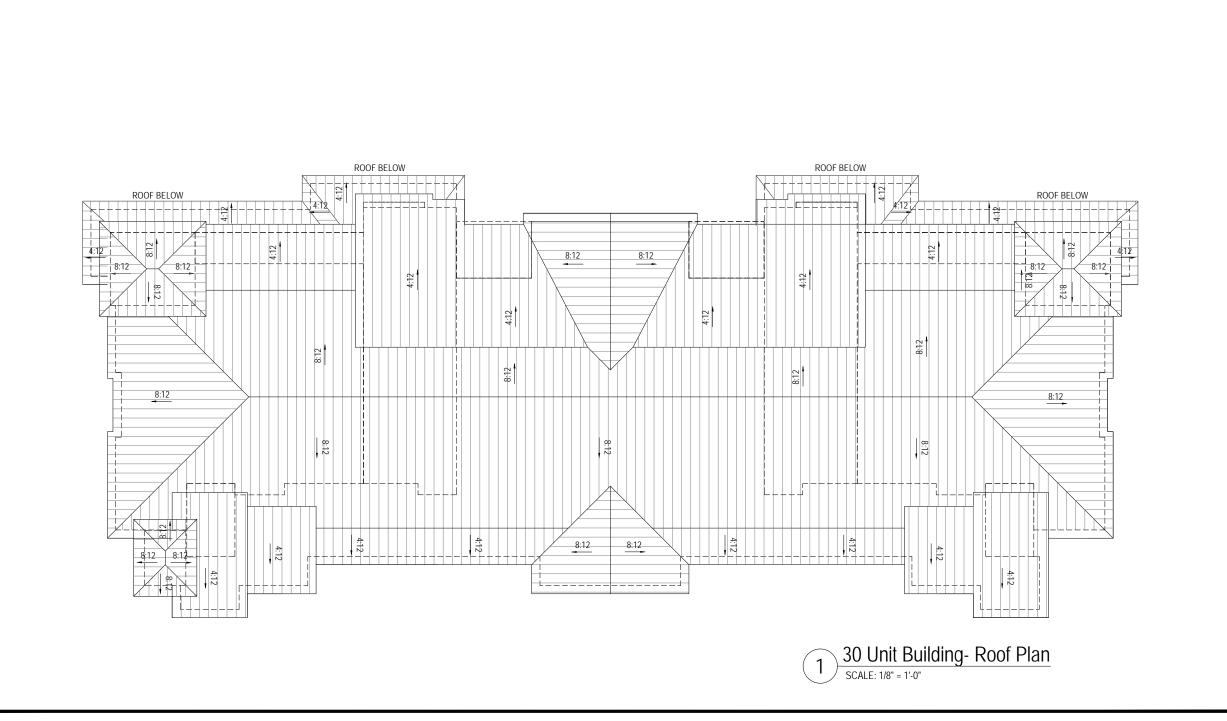
marketing@progressdesignstudio.com www.progressdesignstudio.com

The drawings, specifications and design contained herein are instruments of service and remain the sole property of Progres Design Studio, PLLC. The unauthorized reproduction and/ or use of these documents without the express written permissio of Progress Design Studio, PLLC is prohibited.

77 Folly Field Road
Resort Community
Town of Hilton Head, South Carolina
HH Island Acquisition Partners, LLC

Drawn By
PDS
Checked By
PDS
Dote
08/28/2018

Project Number 17601
Sheet A-32

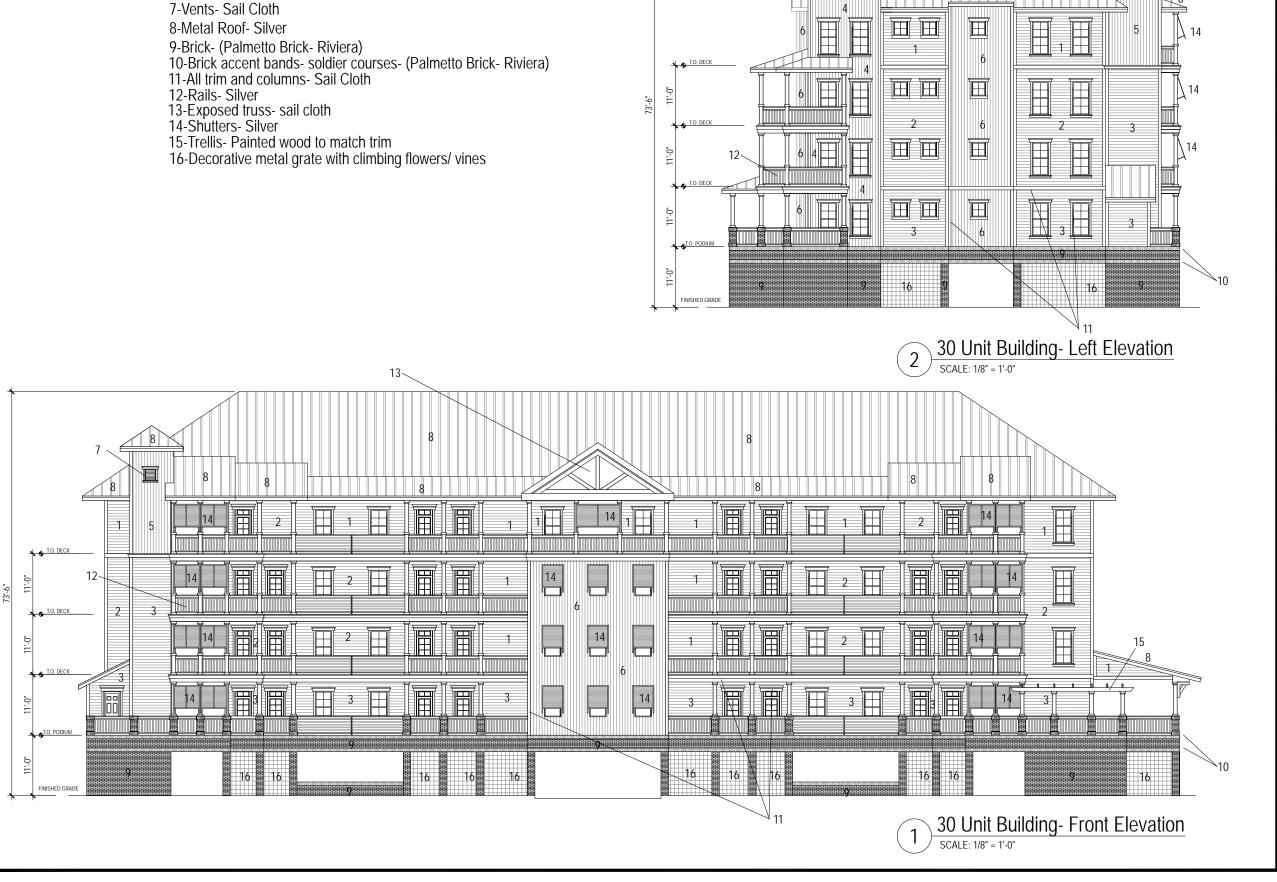




marketing@progressdesignstudio.com www.progressdesignstudio.com

IH Island Acquisition Partners, LLC Fown of Hilton Head, South Carolina 77 Folly Field Road Resort Community

		Ĕ	エ
18		PDS	
08/28/2018		Checked By	
8/28		08/28/2018	
_	#	Issue History	Date
Submission			
mqr			
Application			
olic	H	Project Number	
Apı		17601	
IRB		A-33	
		H-33	)



1-Hardie Lap Siding- Sandstone Beige 2-Hardie Lap Siding- Heathered Moss 3-Hardie Lap Siding- Mountain Sage 4-Hardie Vertical Siding- Sandstone Beige 5-Hardie Vertical Siding- Heathered Moss 6-Hardie Vertical Siding- Mountain Sage



5403 Ditchley Road Richmond, VA 23226 (P) 704.692.9587 marketing@progressdesignstudio.com

Town of Hilton Head, South Carolina HH Island Acquisition Partners, LLC Folly Field Road Resort Community

Drawn By PDS DRB Application Submission 08/28/2018 Checked By PDS Dote 08/28/2018



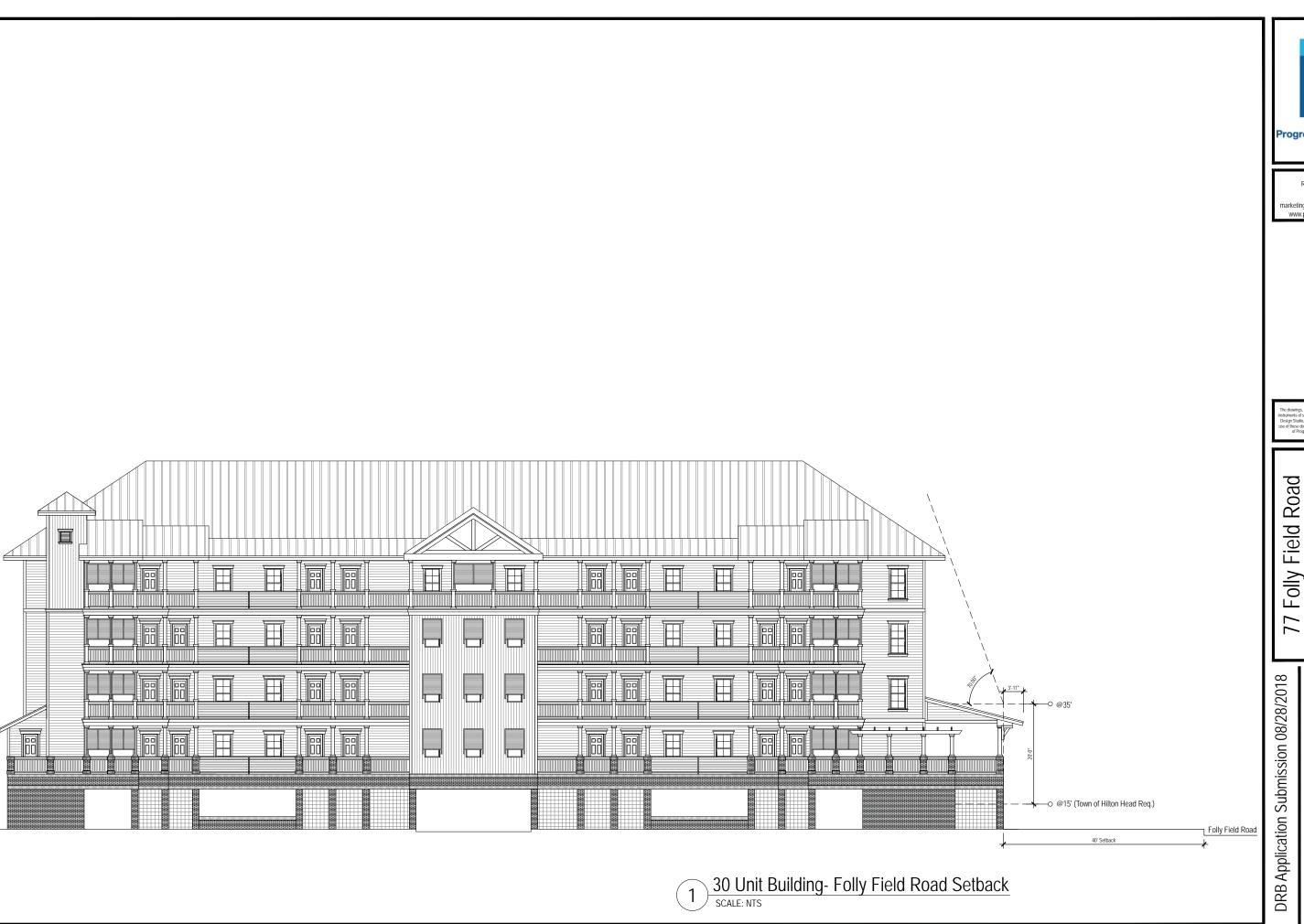
1-Hardie Lap Siding- Sandstone Beige 2-Hardie Lap Siding- Heathered Moss



5403 Ditchley Road Richmond, VA 23226 (P) 704.692.9587 narketing@progressdesignstudio.com

Town of Hilton Head, South Carolina HH Island Acquisition Partners, LLC Folly Field Road Resort Community

Drawn By PDS DRB Application Submission 08/28/2018 Checked By PDS Date 08/28/2018





marketing@progressdesignstudio.com www.progressdesignstudio.com

Town of Hilton Head, South Carolina HH Island Acquisition Partners, LLC Resort Community

Drown By PDS Checked By Dote 08/28/2018



Date 08/28/2018

DRB Application Submission 08/28/2018

17601 A-37

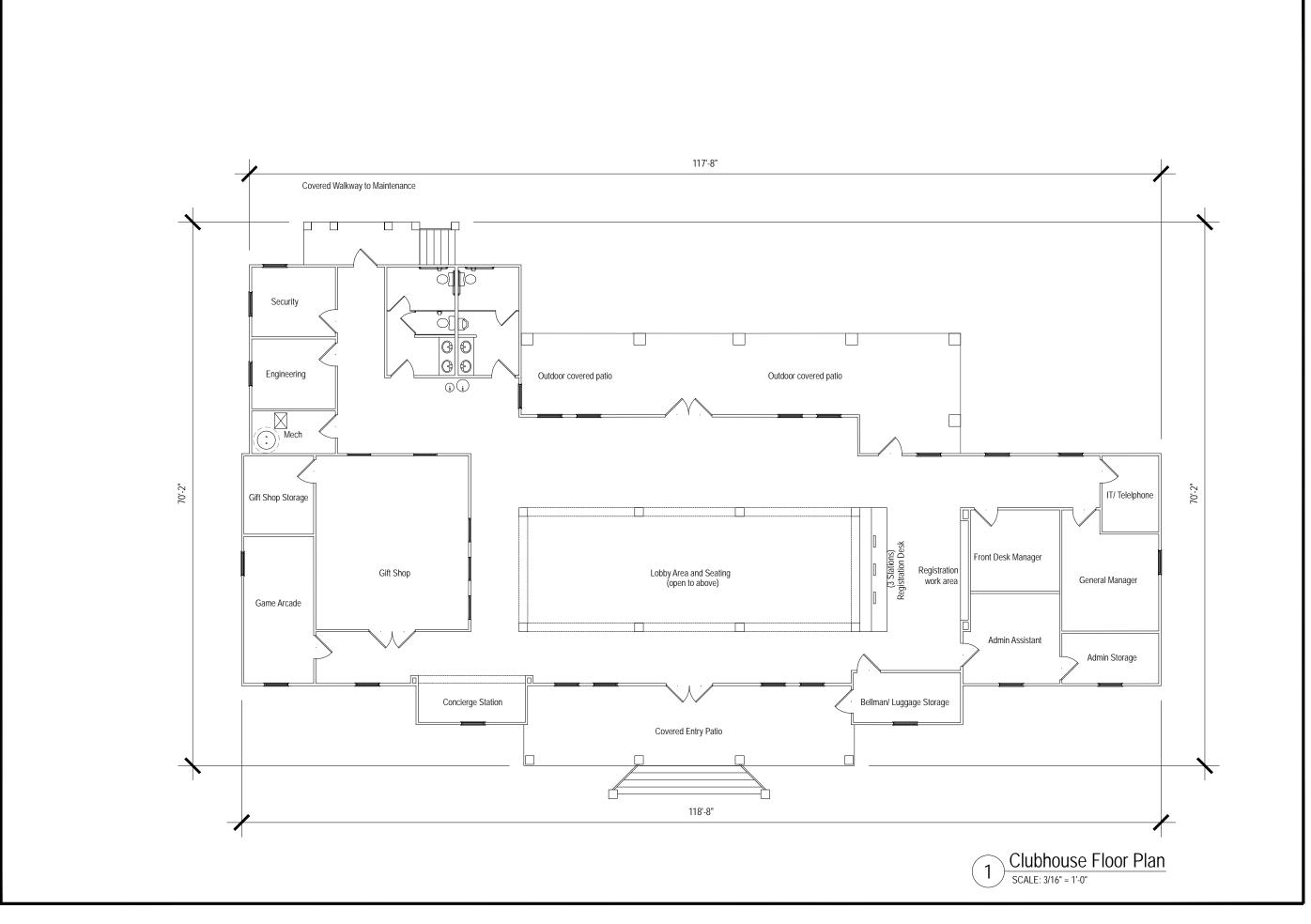
77 Folly Field Road

Resort Community

Town of Hilton Head, South Carolina HH Island Acquisition Partners, LLC

Progress Design Studio
ARCHITECTURE
PLANNING
VISUALIZATION

5403 Ditchley Road Richmond, VA 23226 (P) 704.692.9587

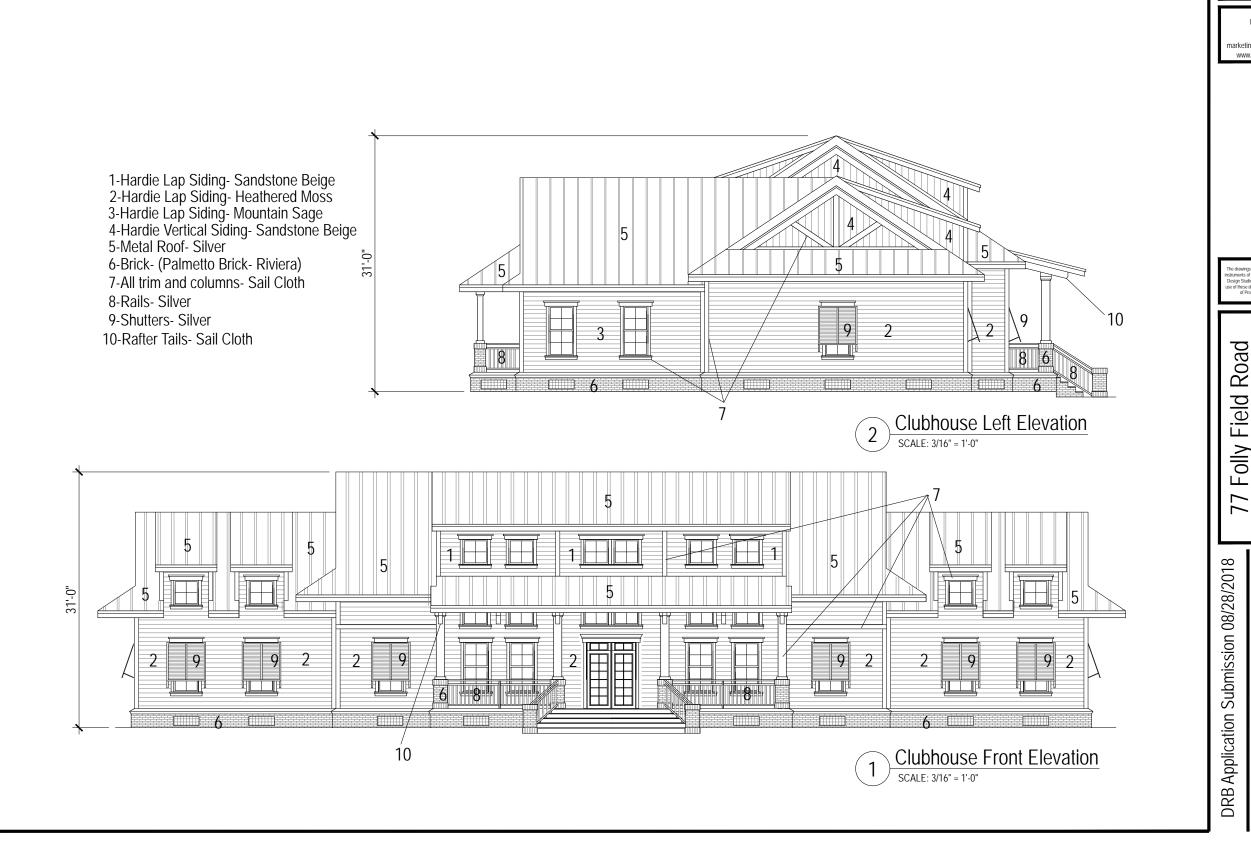




marketing@progressdesignstudio.com www.progressdesignstudio.com

Town of Hilton Head, South Carolina HH Island Acquisition Partners, LLC 77 Folly Field Road Resort Community

Drown By PDS DRB Application Submission 08/28/2018 Checked By Date 08/28/2018

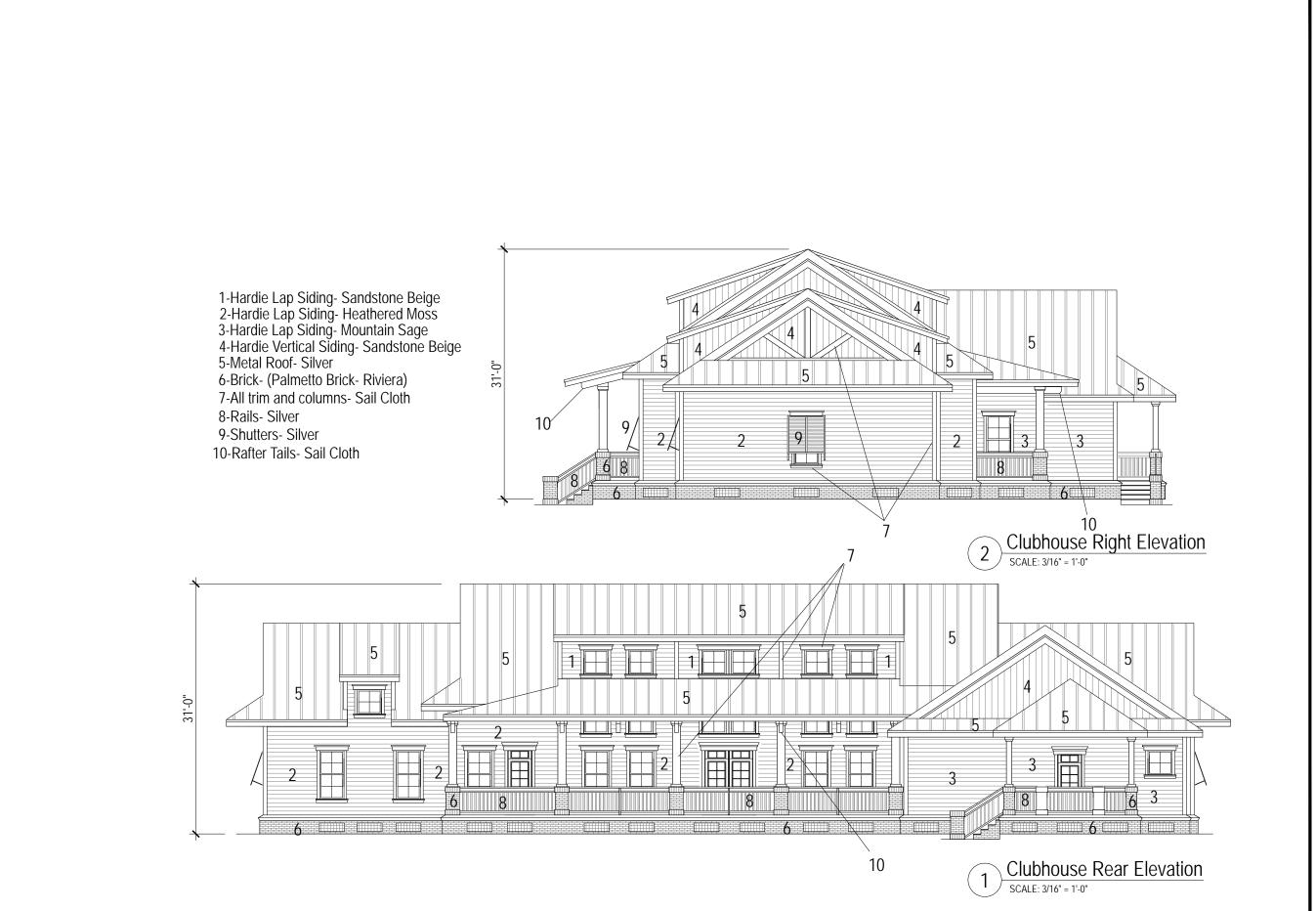




marketing@progressdesignstudio.com www.progressdesignstudio.com

H Island Acquisition Partners, LLC own of Hilton Head, South Carolina 77 Folly Field Road Resort Community

		<u> </u>	主
08/28/2018		PDS	
		Checked By PDS	
8/28		08/28/2018	
_	#	Issue History	Date
5			
<u>.S</u>			
is I			
pu			
Submission			
.9.			
cation			
<u>.</u> ≝ I	_		
Q		Project Number	r

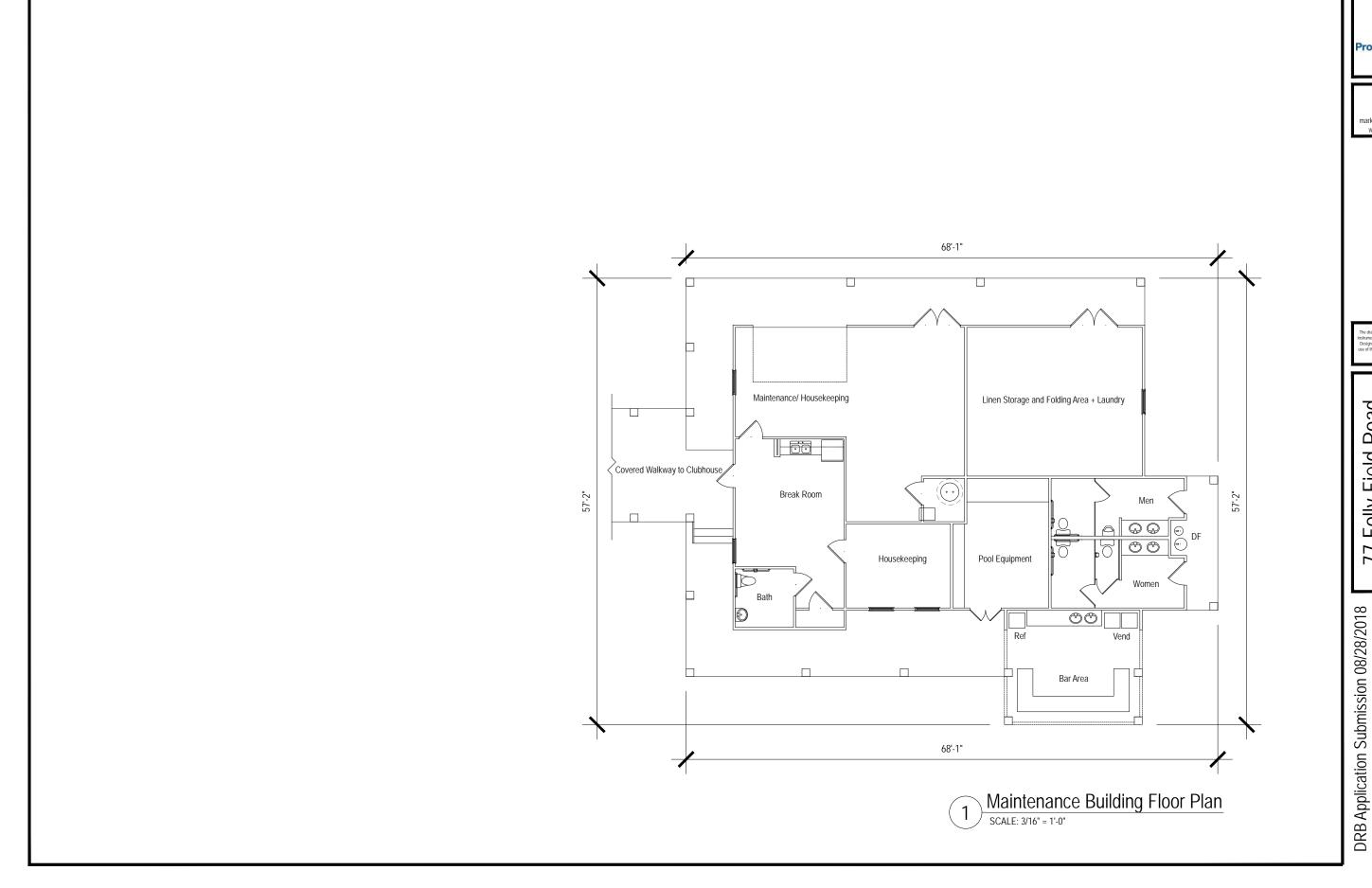




5403 Ditchley Road Richmond, VA 23226 (P) 704.692.9587 marketing@progressdesignstudio.com www.progressdesignstudio.com

Town of Hilton Head, South Carolina HH Island Acquisition Partners, LLC 77 Folly Field Road Resort Community

Drawn By PDS DRB Application Submission 08/28/2018 Checked By PDS Dote 08/28/2018

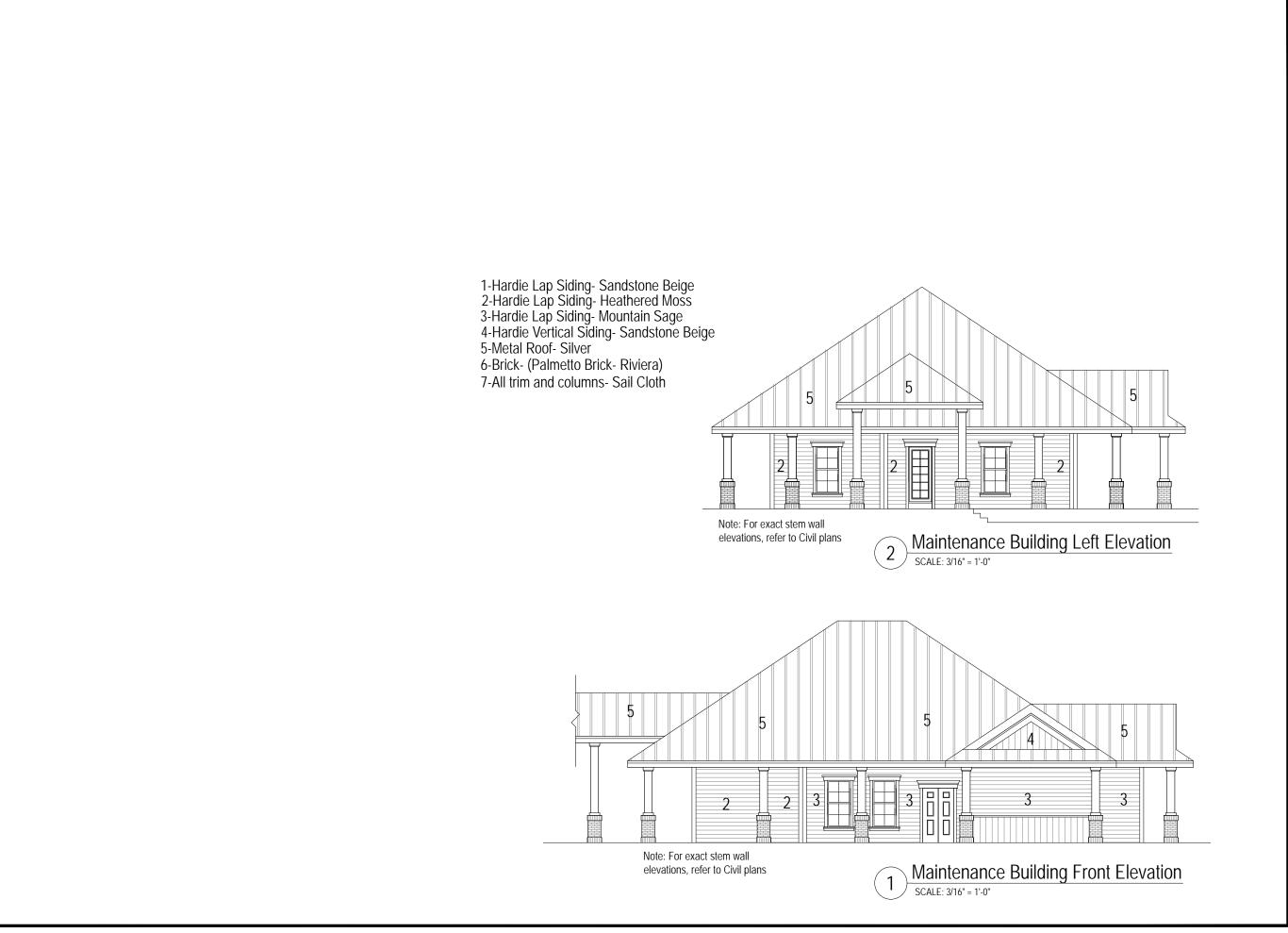




marketing@progressdesignstudio.com www.progressdesignstudio.com

Town of Hilton Head, South Carolina HH Island Acquisition Partners, LLC 77 Folly Field Road Resort Community

Drown By PDS Checked By Date 08/28/2018

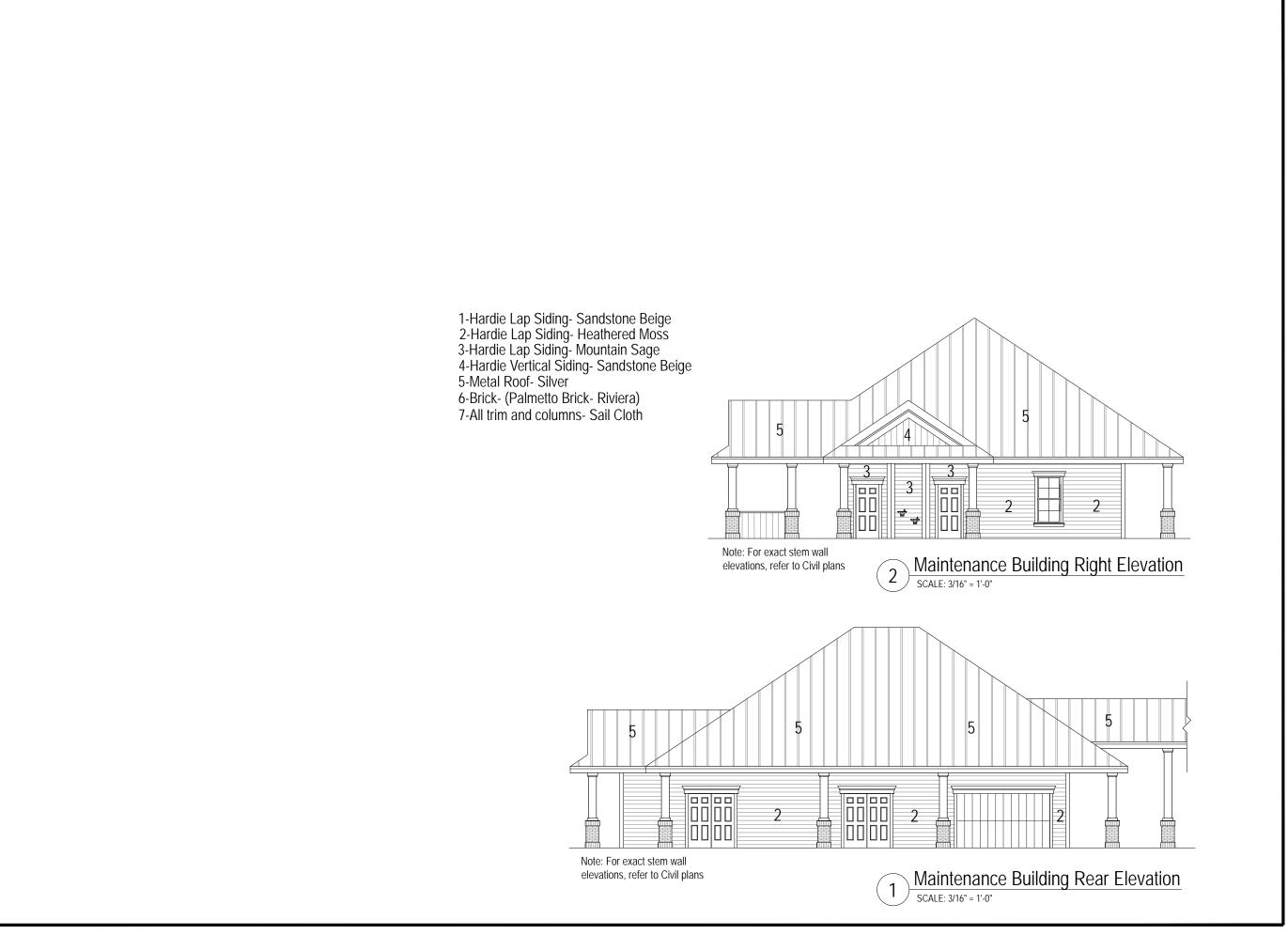




marketing@progressdesignstudio.com www.progressdesignstudio.com

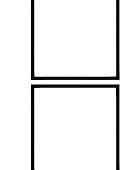
HH Island Acquisition Partners, LLC Town of Hilton Head, South Carolina 77 Folly Field Road Resort Community

				<u> </u>		
18			PDS			
08/28/201		Checked By PDS				
8/28			)8/28/2018			
_		#	Issue History	Date		
sio		H				
ubmission						
npı						
٦S						
tior						
lica						
Applicat			Project Number			
)RB			A-42	)		
			<b>17-4</b> ∠	•		



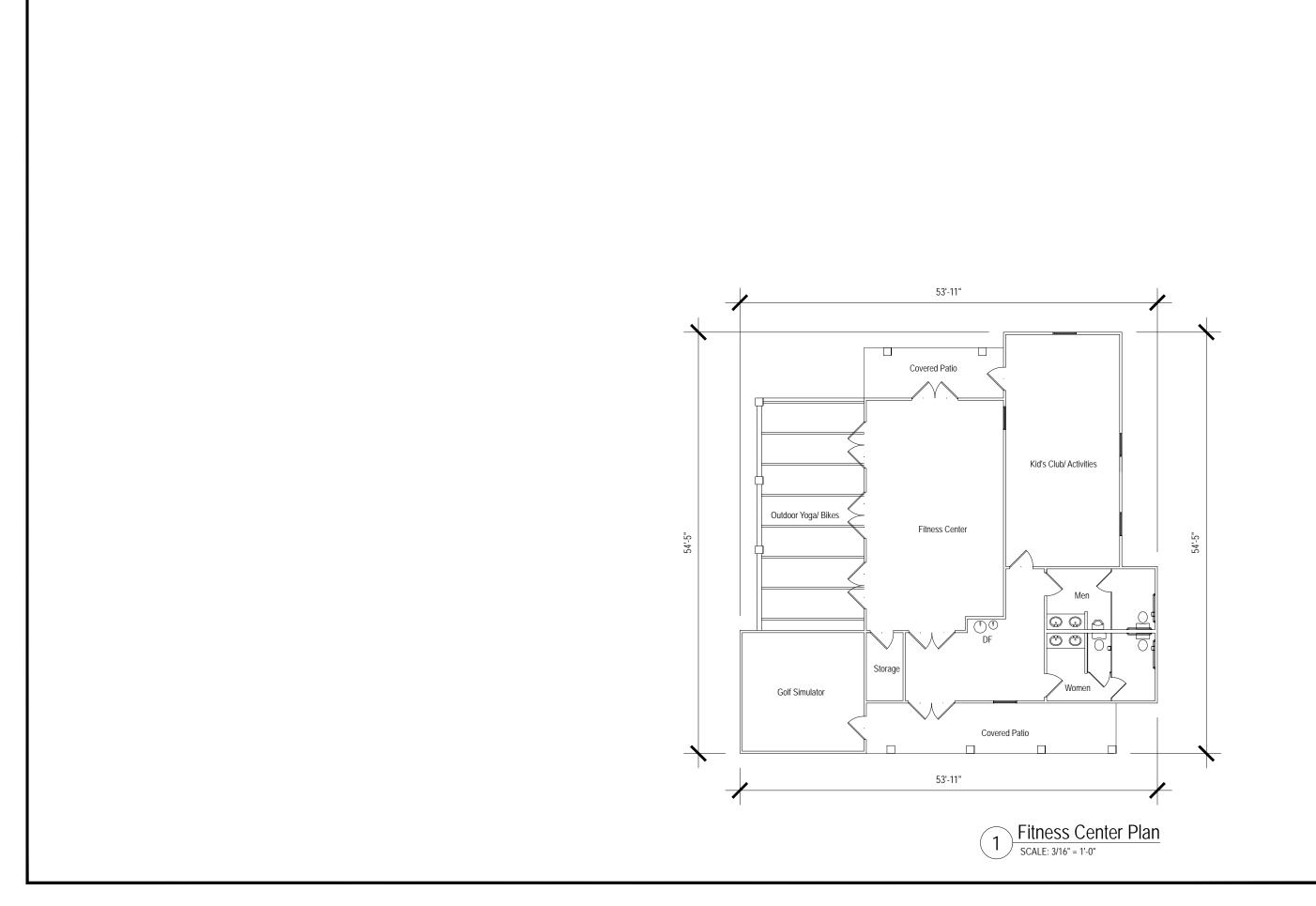


marketing@progressdesignstudio.com www.progressdesignstudio.com



Town of Hilton Head, South Carolina HH Island Acquisition Partners, LLC 77 Folly Field Road Resort Community

Drawn By PDS DRB Application Submission 08/28/2018 Checked By PDS Date 08/28/2018





marketing@progressdesignstudio.com www.progressdesignstudio.com

Resort Community
Town of Hilton Head, South Carolina
HH Island Acquisition Partners, LLC 77 Folly Field Road

Drawn By PDS DRB Application Submission 08/28/2018 Checked By Date 08/28/2018

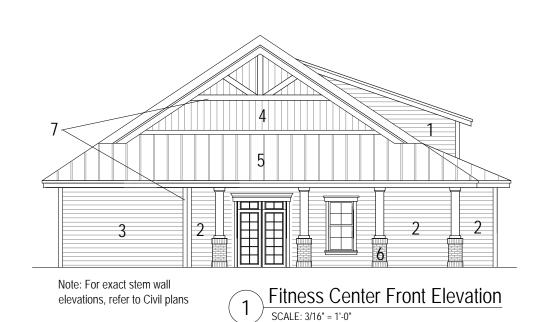


77 Folly Field Road

Town of Hilton Head, South Carolina HH Island Acquisition Partners, LLC Resort Community

Drawn By PDS DRB Application Submission 08/28/2018 Checked By PDS Date 08/28/2018 17601

A-45




1-Hardie Lap Siding- Sandstone Beige 2-Hardie Lap Siding- Heathered Moss 3-Hardie Lap Siding- Mountain Sage 4-Hardie Vertical Siding- Sandstone Beige

6-Brick- (Palmetto Brick- Riviera) 7-All trim and columns- Sail Cloth

5-Metal Roof- Silver



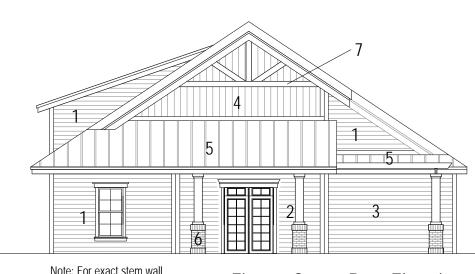


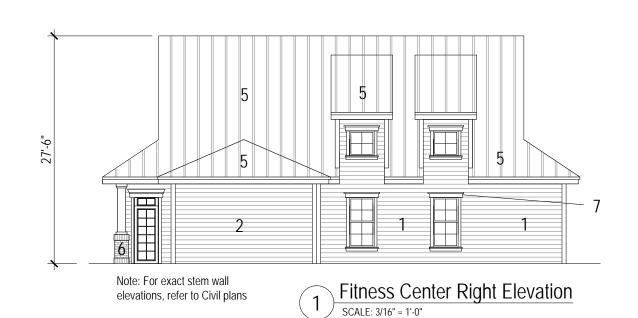
77 Folly Field Road Resort Community

Town of Hilton Head, South Carolina HH Island Acquisition Partners, LLC Drawn By PDS

DRB Application Submission 08/28/2018 Checked By PDS Date 08/28/2018 17601

A-46



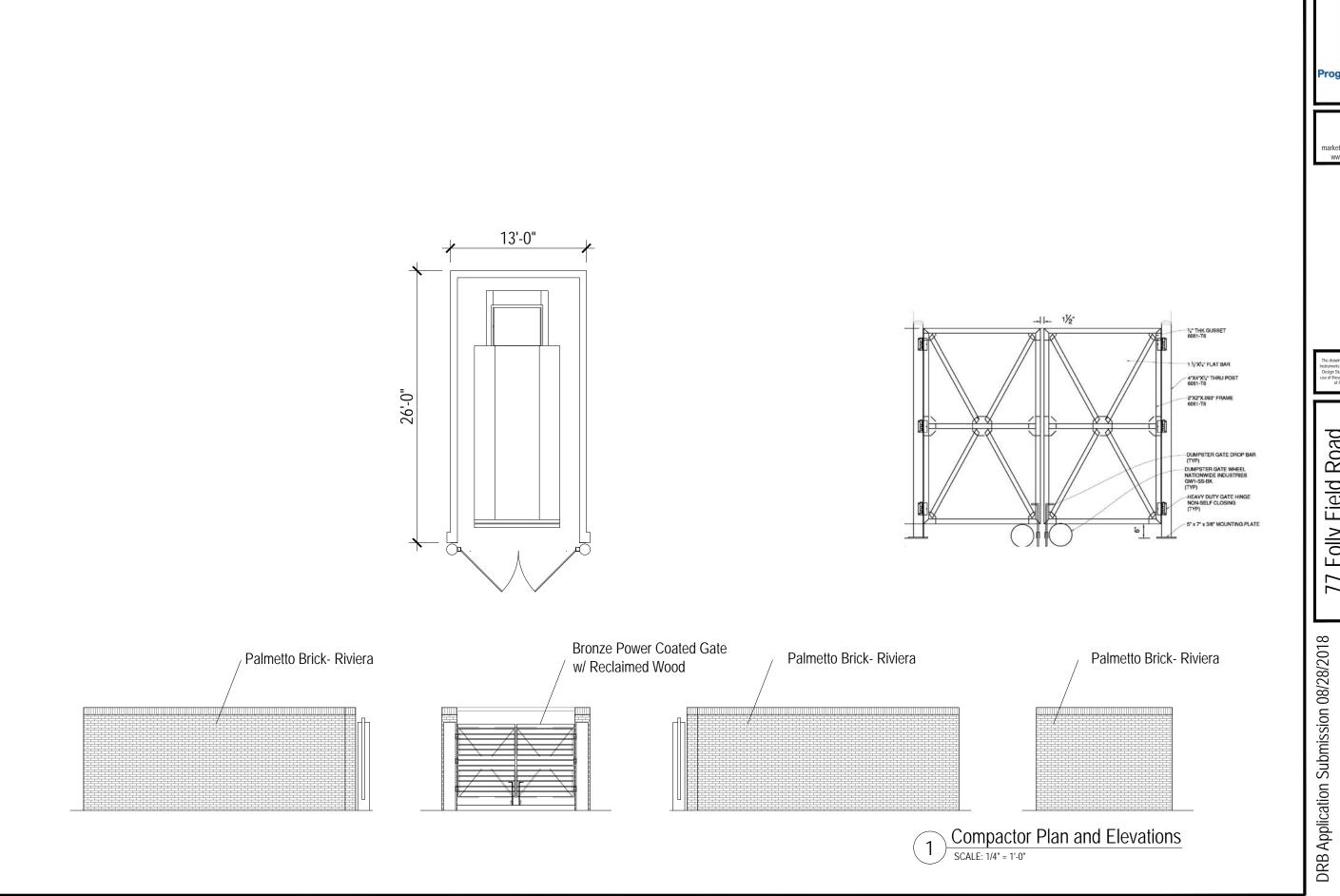


Note: For exact stem wall elevations, refer to Civil plans

Fitness Center Rear Elevation SCALE: 3/16" = 1'-0"

1-Hardie Lap Siding- Sandstone Beige 2-Hardie Lap Siding- Heathered Moss 3-Hardie Lap Siding- Mountain Sage 4-Hardie Vertical Siding- Sandstone Beige 5-Metal Roof- Silver

6-Brick- (Palmetto Brick- Riviera) 7-All trim and columns- Sail Cloth



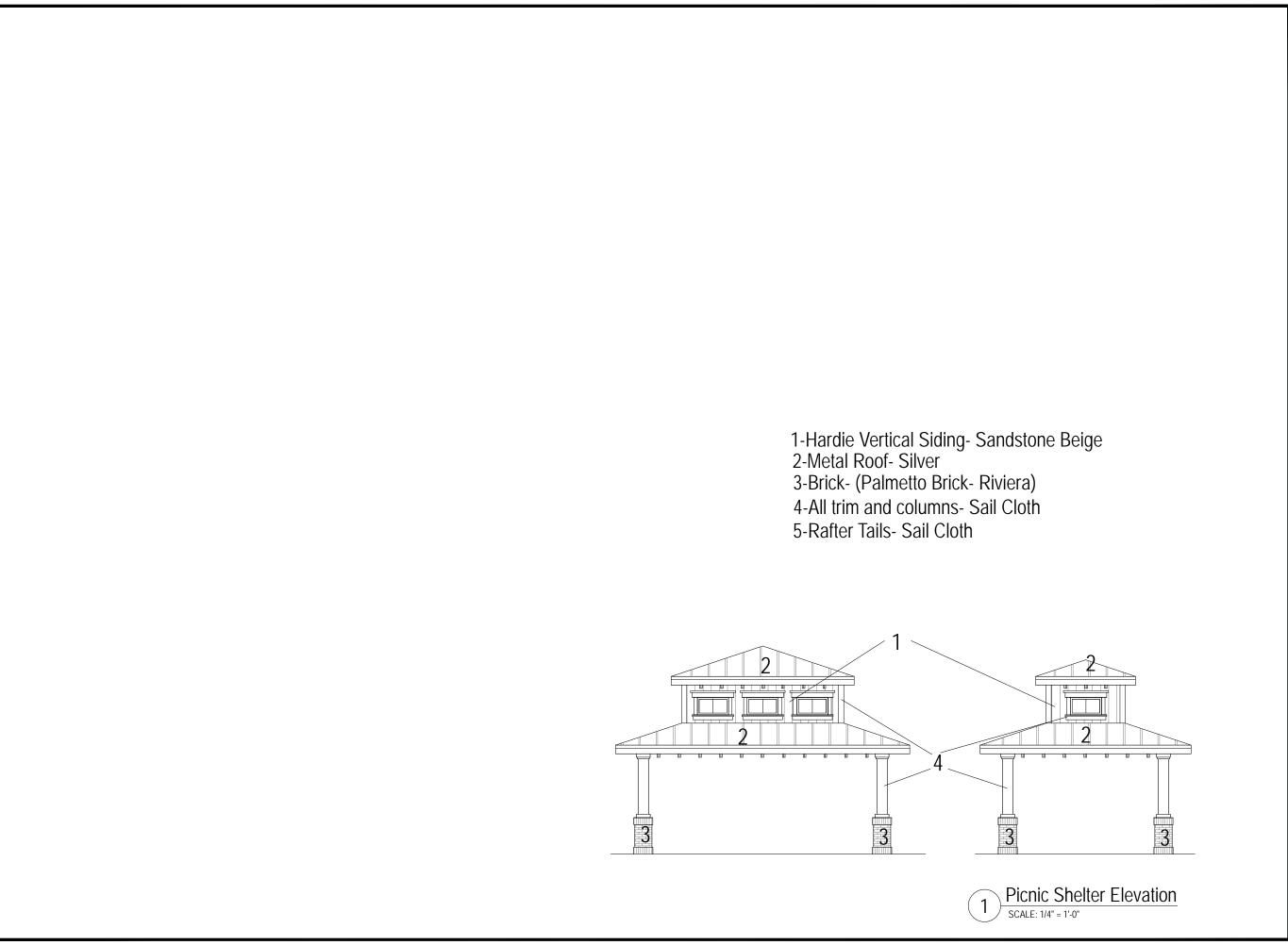


marketing@progressdesignstudio.com www.progressdesignstudio.com

Resort Community
Town of Hilton Head, South Carolina
HH Island Acquisition Partners, LLC 77 Folly Field Road

		<u> </u>	工		
08/28/2018	I	PDS Checked By			
		Date 08/28/2018			
ication Submission (	#	Issue History	Date		
<u>≅</u> l					
od I		Project Number			

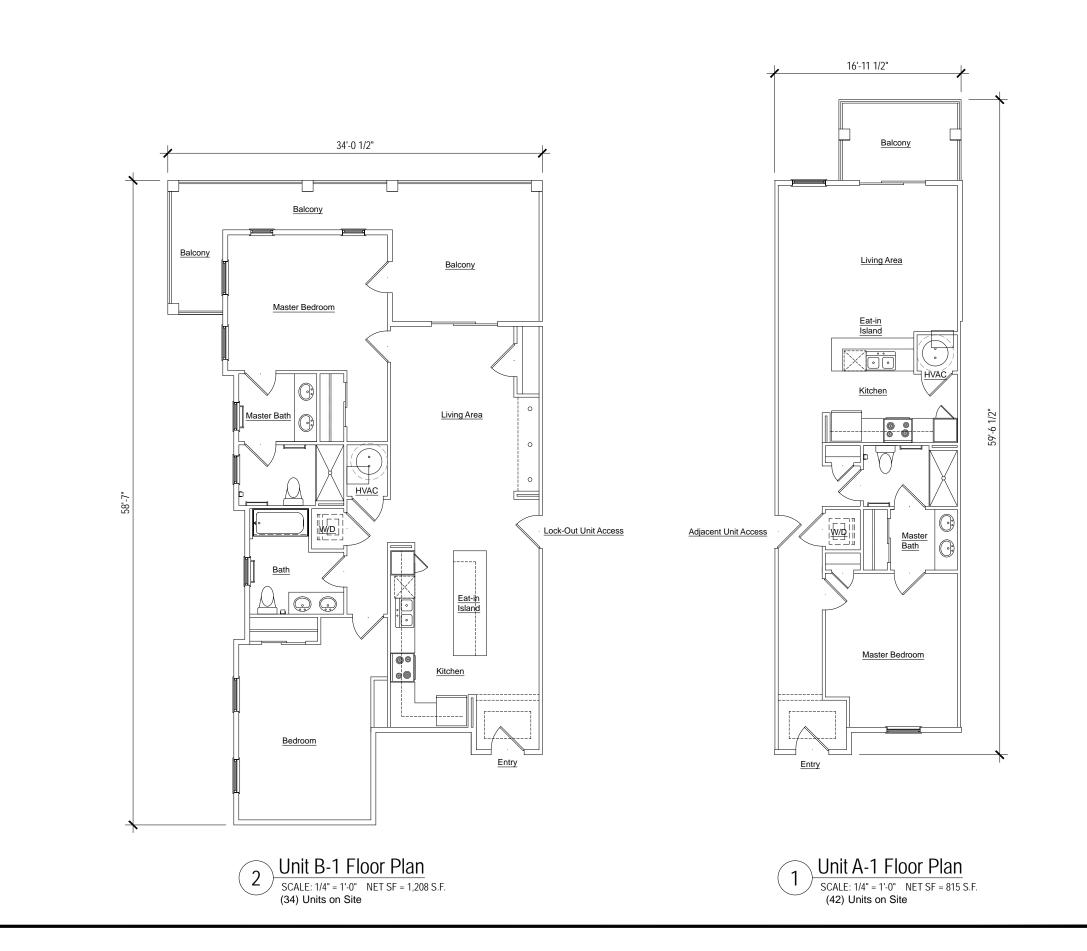
17601 Sheet





Resort Community
Town of Hilton Head, South Carolina
HH Island Acquisition Partners, LLC 77 Folly Field Road

DRB Application Submission 08/28/2018 Date 08/28/2018



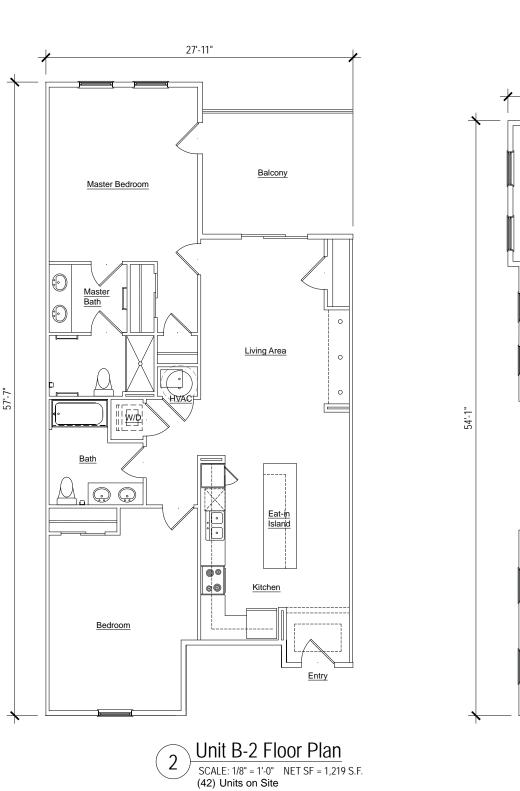
Progress Design Studio
ARCHITECTURE
PLANNING
VISUALIZATION

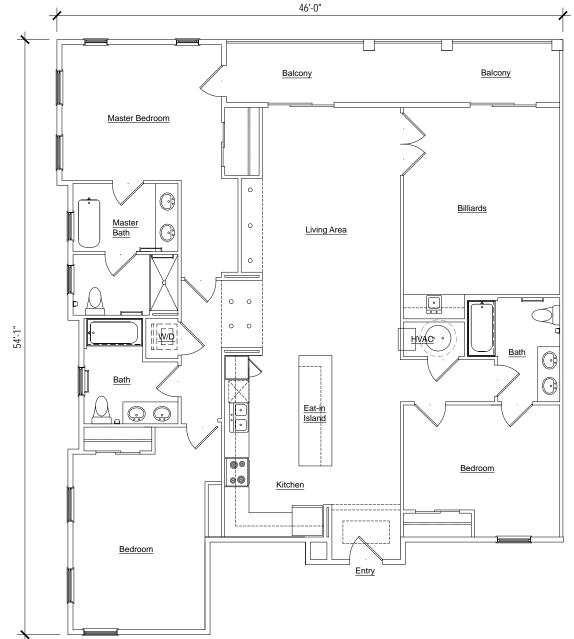
5403 Ditchley Road Richmond, VA 23226 (P) 704.692.9587

marketing@progressdesignstudio.com www.progressdesignstudio.com

Town of Hilton Head, South Carolina HH Island Acquisition Partners, LLC 77 Folly Field Road Resort Community

Drown By PDS DRB Application Submission 08/28/2018 Checked By PDS Date 08/28/2018





DRB Application Submission 08/28/2018

77 Folly Field Road
Resort Community

Progress Design Studic
ARCHITECTURE
PLANNING
VISUALIZATION

5403 Ditchley Road Richmond, VA 23226 (P) 704.692.9587

marketing@progressdesignstudio.com www.progressdesignstudio.com

Resort Community
Town of Hilton Head, South Carolina
HH Island Acquisition Partners, LLC

Project Number 17601
Sheet A-50

Unit C-1 Floor Plan

SCALE: 1/8" = 1'-0" NET SF = 1,916 S.F.

(14) Units on Site

# FIFTEEN WIMBLEDON

Hilton Head, SC

# **MATERIALS & SITE FURNISHINGS**

(SEE PLANS FOR SPECIFIC LOCATIONS)

FINAL DRB SUBMITTAL - SEPTEMBER 11, 2018



# **SCHEDULE**

#### 1.0 PAVING

- 1.1 TABBY ASPHALT WITH SHELL
- 1.2 ASPHALT
- 1.3 VEHICULAR PLAZA TABBY CONCRETE WITH BRICK BANDING
- 1.4 VEHICULAR PAVERS
- 1.5 PEDESTRIAN PAVERS
- 1.6 SANDBLASTED CONCRETE
- 1.7 GRANITE FINES WITH METAL EDGING
- 1.8 LIGHT-SALT VOID CONCRETE POOL DECK & COPING
- 1.9 GRASSPAVE (EMERGENCY ACCESS ONLY)

#### 4.0 SITE FURNISHINGS

- 4.1 BIKE RACK
- 4.2 BENCH
- 4.3 TRASH RECEPTACLE
- 4.4 DOG WASTE STATION

#### **8.0 MISCELLANEOUS**

• 8.1 - CHILDREN'S PLAYGROUND (BY OTHERS)

# 1.0 PAVING



#### 1.1: TABBY ASPHALT WITH SHELL

 Typical asphalt section with Oyster Shell #3 & #4



#### 1.2: ASPHALT

 Final Section per Geotechnical Report (repaving of access road to Lyons to match existing)



#### 1.3: MOTOR COURT PAVING

- 6" Depth Minimum Reinforced Concrete with Oyster Shell #3 & #4
- Brick Banding to Match 1.4



#### 1.4: VEHICULAR PAVING

- Pine Hall Brick [8" x 4" x 2-1/4"]
- Color: 50% Cocoa/ 50% Bluff
- Rumbled Finish,
- Laid in 45 Degree Herringbone with Soldier Border
- Set on Concrete Setting Bed per manufacturer's recommendations



# 1.0 PAVING - CONTINUED



#### 1.5: PEDESTRIAN PAVERS

- Pine Hall Brick [8" x 4" x 2-1-4"]
- Color: 50% Cocoa/ 50% Bluff
- Rumbled Finish
- Laid in Running Bond with Soldier Course
- Set on GAB Base



#### 1.6: CONCRETE WALKWAYS

- Light sand-blasted Concrete Finish
- Sawcut Score Joints



#### 1.7: GRANITE FINES

- 50% Unwashed Granite Fines & 50% #789 Granite
- Heavy Duty Steel 'Border King': Black in Color



#### 1.8: SALT-VOID CONCRETE POOL DECK

 Concrete pool deck with light salt-void finish, pool coping to Match



# 1.0 PAVING - CONTINUED



#### 1.9: GRASSSPAVE 2

 For Fire / Emergency Access Only, Final Section Based on Geotechnical Recommendations

# 4.0 SITE FURNISHINGS



#### 4.1 BIKE RACK Dero - Arc

- In-Ground Mount Embedded into Concrete Base
- Galvanized Finish



#### **4.2 BENCHES**

#### Landscapeforms - Scarborough

- 72" Backed, with Horizontal Strap Seat
- Surface Mount
- Powdercoat: Matte Black



# 4.3: TRASH RECEPTACLE Landscapeforms - Scarborough

- Surface Mount
- Powdercoat: Matte Black



# 4.4: DOG WASTE STATION Mult Milt

- In-ground Mount
- White Sign Color



# 8.0 MISCELLANEOUS



**PLAN VIEW - SEE SITE PLAN** 

- 8.1 CHILDREN'S PLAYGROUND

  Miracle Recreation Playground
  Final Design by Churchich
- (Unit 704-S073J) & Ten Spin (Unit 304W)
- Earth Tone Color Package (Beige, Sand, Forest Green, & Green)



**PERSPECTIVE VIEW - SEE SITE PLAN** 

**END OF MATERIAL SCHEDULE** 



SPECIFICATIONS	
MODEL:	Nite-004
MOUNTING:	1/2" NPT.
FINISH:	Aged Brass
SOCKET:	All Weather Ceramic
ELECTRICAL:	12V
LED:	3W or 5W MR-16 LED
OTHER FINISH:	Antique Iron - Nite-114
SOP:	Custom finishes available upon request

# PRODUCT DESCRIPTION / APPLICATIONS:

Designed to up light and down light larger trees, flag poles, and also can be used to down light large areas such as a sports court.

## Certification:

Sustainable

Complies with the requirements of UL-1838 and CAN/CSA-C22.2 No. 250.7. Identified with the ETL and cETL Listed Mark. #4007735.







Cost Effective M

Maintenance Free

# LED OPTION: (Not Included)

#### Nite-429BR3W MR-16

- Long Life 40,000 Hrs
- Energy Savings 3 Watts
- · Color: Warm White
- Color Temp: 3000~3300K
- Luminous Flux: 280lm
- Beam Angle: 40°

### Nite-429BR5W MR-16

- Long Life -40,000 Hrs
- Energy Savings 5 Watts
- Color: Warm White
- Color Temp: 3000~3300K
- Luminous Flux: 490lm
- Beam Angle: 40°

### Nite-5K429BR MR-16

- Long Life 40,000 Hrs
- Energy Savings 5 Watts
- · Color: Bright White
- Color Temp: 5000K
- · Luminous Flux: 490lm
- Beam Angle: 40°













#### MOUNTING ACCESSORIES:

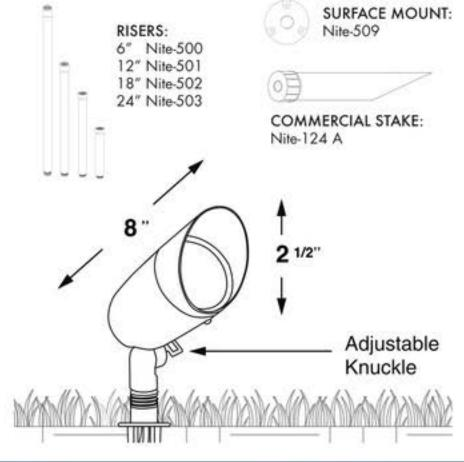
Colored LED Lamps Available:

Nite-429BR-A – Amber

• Nite-429BR-G - Green

Nite-429BR-B – Blue

Nite-429BR-R – Red



DRAWN BY: NITELITES

BASE DESIGN: NITELITES

DATE: 12-4-2015





# LED OPTIONS: (Not Included)

#### Nite-441 PAR36

- Long Life 30,000 Hrs
- Energy Savings 7 Watts
- · Color: Warm White
- Color Temp: 3000~3300K
- Luminous Flux: 420~440lm
- Beam Angle: 25°, 45°, 60°



## Nite-442 PAR36

- Long Life 30,000 Hrs
- Energy Savings 11 Watts
- · Color: Warm White
- Color Temp: 3000~3300K
- Luminous Flux: 660~680lm
- Beam Angle: 25°, 45°, 60°



SPECIFICATION	NS:	
MODEL:	Nite-028	
MOUNTING:	1/4" NPT.	
FINISH:	Aged Brass	
SOCKET:	Wire Leads for PAR 36	
ELECTRICAL:	12V	
LED:	7W or 11W PAR36	
GRADE:	Commercial	

# PRODUCT DESCRIPTION / APPLICATIONS:

Designed to up light and down light larger trees, flag poles, and also can be used to down light large areas such as a sports court.

## Certification:

Complies with the requirements of UL-1838 and CAN/CSA-C22.2 No. 250.7. Identified with the ETL and cETL Listed Mark. #4007735.







Sustainable

Cost Effective

Maintenance Free

#### MOUNTING ACCESSORIES:

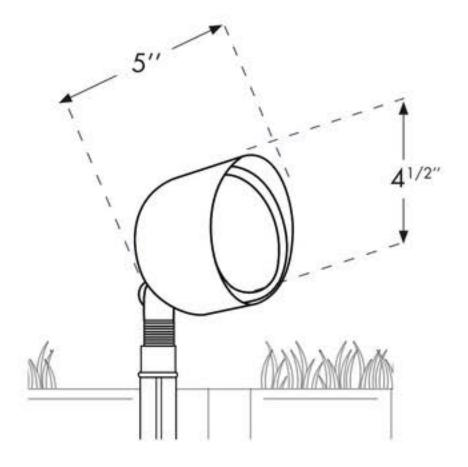


(0,)

SURFACE MOUNT: Nite-510



COMMERCIAL STAKE: Nite-124 A



DRAWN BY: NITELITES

BASE DESIGN: NITELITES

DATE: 12-4-2015

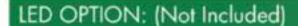




SPECIFICATIONS:		
MODEL:	Nite-025 Down Light	
MOUNTING:	1/2" NPT.	
FINISH:	Aged Brass	
SOCKET:	All Weather Ceramic	
ELECTRICAL:	12V	
LED:	3W, 5W or 7W MR-16 LED	

## PRODUCT DESCRIPTION / APPLICATIONS:

Angled cut down light is designed to down light larger trees, flag poles, and also can be used to down light large areas such as a sports court.



## Nite-429BR3W MR-16

- Long Life 40,000 Hrs
- Energy Savings 3 Watts
- · Color: Warm White
- Color Temp: 3000~3300K
- · Luminous Flux: 280lm
- · Beam Angle: 40°

## Nite-429BR5W MR-16

- Long Life -40,000 Hrs
- Energy Savings 5 Watts
- · Color: Warm White
- Color Temp: 3000~3300K
- · Luminous Flux: 490lm
- Beam Angle: 40°

## Nite-5K429BR MR-16

- Long Life 40,000 Hrs
- Energy Savings 5 Watts
- Color: Bright White
- Color Temp: 5000K
- Luminous Flux: 490lm
- Beam Angle: 40°







## Colored LED Lamps Available:

- Nite-429BR-A Amber
- · Nite-429BR-B Blue
- Nite-429BR-R Red
- Nite-429BR-G Green





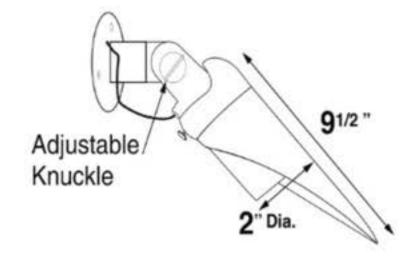




## MOUNTING ACCESSORIES:



# SURFACE MOUNT: Nite-509







Sustainable Cost Effective

Maintenance Free

DRAWN BY: NITELITES

BASE DESIGN: NITELITES

DATE: 6-20-2016





SPECIFICATION	NS:		
MODEL:	Nite-048		
MOUNTING:	1/2" NPT.		
FINISH:	Aged Brass		
SOCKET:	All Weather Ceramic Bi-Pin		
ELECTRICAL:	12V		
LED:	11W Module		
GRADE:	Commercial		

# PRODUCT DESCRIPTION / APPLICATIONS:

Solid Brass, heavy duty fixture with adjustable knuckle. Fixture will wash plants, rows, architectural features, and signs.



Maintenance Free

DRAWN BY: NITELITES

Cost Effective

# BASE DESIGN: NITELITES

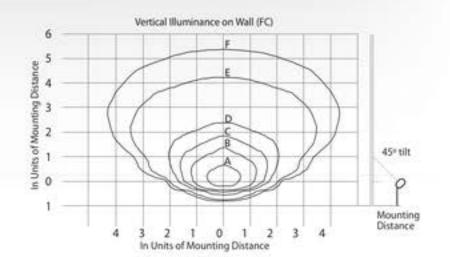
## DATE: 12-4-2015

# LED OPTION: (Not Included)

## Nite-435

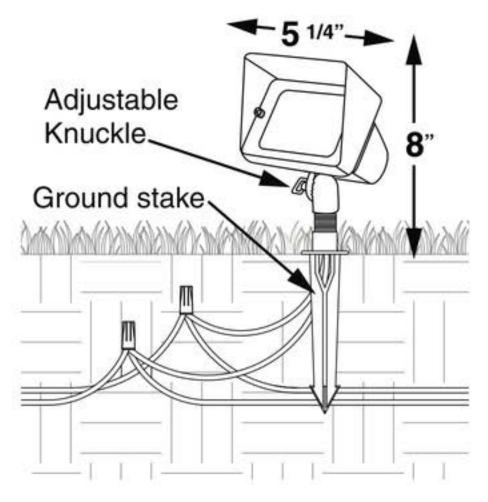
- Energy Savings 11 Watts
- · Color: Warm White
- Color Temp: 3000~3300K
- Luminous Flux: : 809~819lm






## **MOUNTING ACCESSORIES:**





Sustainable













Frosted glass dome also included.

Built-in 3.6W LED.





Nite-119-STEMLED (Antique Iron)

.

MOUNTING ACCESSORY:

COMMERCIAL STAKE: Nite-124 A

SPECIFICATIONS	
MODEL:	Nite-009-STEMLED
MOUNTING:	1/2" NPT.
FINISH:	Aged Brass
ELECTRICAL:	12V
LED:	3.6W Built-in LED
OTHER FINISH:	Antique Iron - Nite-119-STEMLED
SOP:	Custom finishes available upon request

# PRODUCT DESCRIPTION / APPLICATIONS:

NiteLites Model Nite-009-STEMLED Path Light Stem is designed to illuminate pathways, gardens, and any other area that needs low level accent lighting. The stem can be fitted with any of the hats to give you a multitude of options. The Path Lights are constructed of brass and are available in multiple finishes.

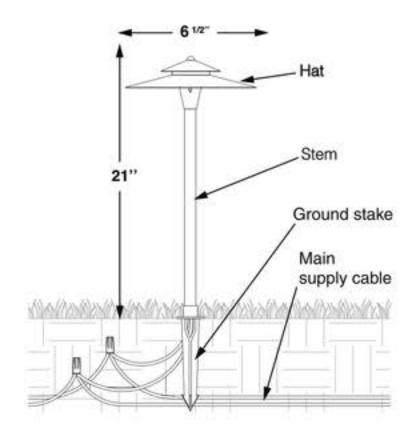
## NOTES:

Includes stem only. Hats sold separately. Includes clear and frosted glass dome.

## Certification:

Complies with the requirements of UL-1838 and CAN/CSA-C22.2 No. 250.7. Identified with the ETL and cETL Listed Mark. #4007735.









Sustainable

Cost Effective

Maintenance Free

DRAWN BY: NITELITES

BASE DESIGN: NITELITES

DATE: 12-4-2015



### **DESIGN TEAM/DRB COMMENT SHEET**

The comments below are staff recommendations to the Design Review Board (DRB) and do NOT constitute DRB approval or denial.

PROJECT NAME: 15 Wimbledon court			DRB#: DRB	3-002029-2018	
DATE: 08/30/2018					
	well lights and to for the tree down the LMO required approval.	tree lig vn ligh ements n the d	nts that will not pen s for Staff review and drawings.		
APPLICATION MATERIAL					
DRB REQUIREMENTS	Complies Yes	No	Not Applicable	Comments or Conditions	
Demolition Plan if needed				Tree removal plan provided, It is Staffs understanding that the existing development will be removed.	
MISC COMMENTS/QUESTIONS					
<ol> <li>Consider adding brick work that expresses colu</li> </ol>	mns and corners the	rough to	the finished grade to	break up the flat brick wall.	
2. Provide conduit installation detail for well lights and tree lights that will not impact tree roots.					
	s and tree lights tha	t will no	ot impact tree roots.		
3. Provide mounting detail and specifications for the second seco	s and tree lights that the tree down lights	t will no	ot impact tree roots.		
<ul><li>3. Provide mounting detail and specifications for t</li><li>4. The street lighting plan exceeds the LMO requi</li></ul>	s and tree lights that the tree down lights rements.	t will no that wi	ot impact tree roots.  Il not impact the tree.		
3. Provide mounting detail and specifications for the second seco	s and tree lights that the tree down lights rements. ling manufacturer)	t will no that wi	ot impact tree roots.  Il not impact the tree.  Irawings.		